# COLORADO WATER SUPPLY CONDITIONS UPDATE

FROM THE OFFICE OF THE STATE ENGINEER: COLORADO DIVISION OF WATER RESOURCES

October 1, 2022

ROOM 818, 1313 SHERMAN ST., DENVER, CO 80203

303-866-3581; <u>www.water.state.co.us</u>

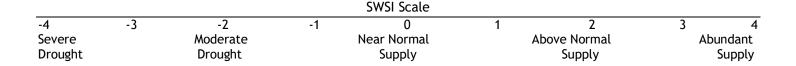
The Surface Water Supply Index (SWSI) is used as an indicator of water supply conditions in the seven major river basins of the state and in each of the 41 smaller watersheds, or HUCs. The Colorado Water Conservation Board (CWCB) completed a major revision to the Colorado Drought Plan in 2010. At that time, Colorado adopted a revised SWSI analysis based on the components shown below, which vary depending on the time of year. The revised SWSI is based on a ranking of total volume in a HUC or major river basin ranked against similar volumes in historical years. For instance, in January, the total volume in a HUC is based on the forecasted runoff at specific locations plus the volume in storage in specific reservoirs, all within the HUC. That total volume is ranked against similar total volumes that occurred each January between 1980 and 2020.

Time Period	SWSI Components	
January 1 - June 1	Forecasted Runoff + Reservoir Storage	
July 1 - September 1	Previous Month's Streamflow + Reservoir Storage	
October 1 -December 1	Reservoir Storage	

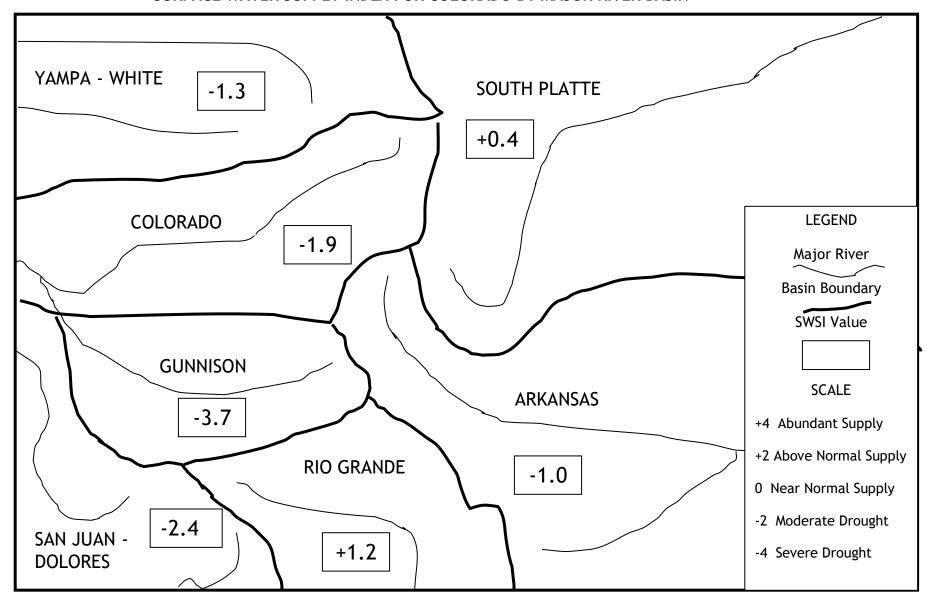
The results of each month's analysis are summarized within this report and additional information, maps & data are available at: <a href="https://dwr.colorado.gov/services/water-administration/drought-and-swsi">https://dwr.colorado.gov/services/water-administration/drought-and-swsi</a>. Beginning March 1, 2022, this report no longer contains text updates about current regional conditions and water matters prepared by each DWR Division Office.

The SWSI calculation for the fall season (October 1 to December 1) is based solely on reservoir storage at the end of last month, in this case September 30. The following SWSI values were computed for each of the seven major basins for October 1, 2022. Water supply conditions as represented by water in storage and previous month's streamflow, range from normal in the South Platte and Rio Grande Basins to well below normal in the Colorado, San Juan-Dolores and Gunnison River Basins.

Basin	October 1 SWSI	Change from Previous Month	Change from Previous Year
Arkansas	-1.0	0.3	-0.1
Colorado	-1.9	-0.5	1.5
Gunnison	-3.7	-0.3	0.4
Rio Grande	1.2	-0.8	0.4
San Juan-Dolores	-2.4	-1.0	0.4
South Platte	0.4	-0.2	0.0
Yampa-White	-1.3	0.9	0.2



#### SURFACE WATER SUPPLY INDEX FOR COLORADO BY MAJOR RIVER BASIN



#### SURFACE WATER SUPPLY INDEX FOR COLORADO BY HUC

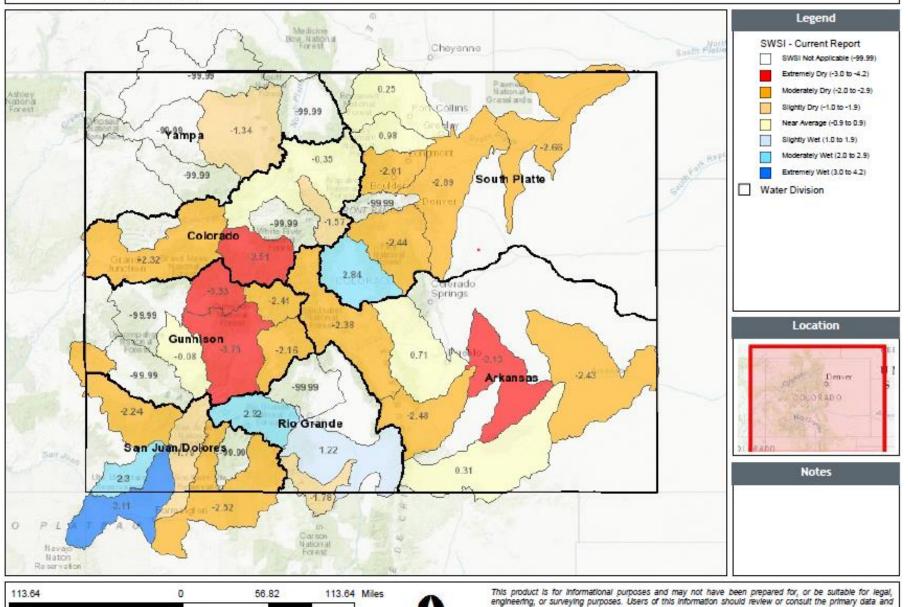


1: 3,600,000

#### SWSI October 1, 2022

Information sources to ascertain the usability of the information.

Date Prepared: 12/13/2022 11:14:51 AM



October 1, 2022 SWSI Values by HUC and Non Exceedance Probabilities (NEP)

Basin	HUC ID	HUC Name	SWSI	Reservoir Storage NEP	Total Vol (AF)	
Arkansas	11020006	Huerfano	-2.49	20	-	
	11020005	Upper Arkansas-Lake Meredith	-3.14	12	2,037	
	11020010	Purgatoire	0.31	54	17,702	
	11020009	Upper Arkansas-John Martin Reservoir	-2.44	21	21,504	
	11020001	Arkansas Headwaters	-2.39	21	174,186	
	11020002	Upper Arkansas	0.71	59	175,793	
	14010005	Colorado Headwaters-Plateau	-2.32	22	5,648	
Col	14010004	Roaring Fork	-3.52	8	72,039	
Colorado	14010002	Blue	-1.57	31	97,877	
do	14010001	Colorado Headwaters	-0.36	46	106,280	
	14010003	Eagle	N/A			
	14020003	Tomichi	-2.17	24	10	
	14020004	North Fork Gunnison	-3.34	10	273	
Gu	14020006	Uncompahgre	-0.08	49	61,251	
Gunnison	14020001	East-Taylor	-2.41	21	68,114	
son	14020002	Upper Gunnison	-3.75	5	409,809	
	14020005	Lower Gunnison		N/A		
	14030003	San Miguel	N/A			
Ric	13010002	Alamosa-Trinchera	1.22	65	6,250	
0	13010005	Conejos	-1.78	29	17,033	
Rio Grande	13010001	Rio Grande Headwaters	2.32	78	36,781	
de	13010004	Saguache		N/A		
Sa	14080105	Middle San Juan	3.11	87	148	
n J	14080107	Mancos	2.30	78	5,624	
uan	14080104	Animas	-1.80	28	13,274	
-Dc	14080101	Upper San Juan	-2.52	20	45,034	
San Juan-Dolor	14030002	Upper Dolores	-2.25	23	183,744	
es	14080102	Piedra	N/A			
	10190012	Middle South Platte-Sterling	-2.66	18	24,897	
	10190003	Middle South Platte-Cherry Creek	-2.89	15	45,735	
Sot	10190005	St. Vrain	-2.02	26	51,705	
ith	10190007	Cache La Poudre	0.26	53	121,802	
South Platte	10190001	South Platte Headwater	2.85	84	159,349	
	10190002	Upper South Platte	-2.45	21	289,033	
	10190006	Big Thompson	0.99	62	512,944	
	10190004	Clear		N/A		
<b>∴</b>	14050001	Upper Yampa	-1.34	34	31,606	
] JM(	10180001	North Platte Headwaters	N/A			
)a-\	14050002	Lower Yampa	N/A			
Yampa-White	14050003	Little Snake	N/A			
	14050005 Upper White N/A				oirs considered	

NEP is non exceedance probability for total reservoir storage in HUC. Some HUCs do not have any reservoirs considered in the SWSI and are shown as "N/A". Total Vol is the volume of reservoir storage in the HUC is calculated compared to the volume historically occurring this month during the period 1980-2020. The following table lists each component considered in each HUC.

SWSI Color Scale: -4.0 (Severe Drought) 0.0 (Normal) 4.0 (Abundant Supply)

October 1, 2022 SWSI Component Information -Reservoir Storage - By HUC

HUC ID	HUC Name	Component Information -Reservoir Sto	Component Volume (AF)	Component NEP by Month
11020001		CLEAR CREEK RESERVOIR	6,199	43
	Arkansas Headwaters	HOMESTAKE RESERVOIR	29,532	27
	Arkansas neadwaters	TWIN LAKES RESERVOIR	55,235	57
		TURQUOISE LAKE	83,220	8
11020006	Huerfano	CUCHARAS RESERVOIR*	0	20
11020010	Purgatoire	TRINIDAD LAKE	17,702	54
11020002	Upper Arkansas	PUEBLO RESERVOIR	175,793	59
44020000	Upper Arkansas-John Martin Reservoir	ADOBE CREEK RESERVOIR	9,369	42
11020009		JOHN MARTIN RESERVOIR	12,135	17
11020005	Upper Arkansas-Lake	MEREDITH RESERVOIR	855	15
11020005	Meredith	LAKE HENRY	1,182	12
14010002	Blue	GREEN MOUNTAIN RESERVOIR	97,877	31
1.404.0004	Coloredo Hoodyystore	WOLFORD MOUNTAIN RESERVOIR	43,180	53
14010001	Colorado Headwaters	WILLIAMS FORK RESERVOIR	63,100	9
14010005	Colorado Headwaters-Plateau	VEGA RESERVOIR	5,648	22
14010004	Roaring Fork	RUEDI RESERVOIR	72,039	8
14020001	East-Taylor	TAYLOR PARK RESERVOIR	68,114	21
14020004	North Fork Gunnison	PAONIA RESERVOIR	273	10
14020003	Tomichi	VOUGA RESERVOIR NEAR DOYLEVILLE	10	24
14020006	Uncompahgre	RIDGEWAY RESERVOIR	61,251	49
	and an arrange of	FRUITLAND RESERVOIR	274	71
		SILVER JACK RESERVOIR	1,013	4
14020002	Upper Gunnison	CRAWFORD RESERVOIR	1,607	15
		MORROW POINT RESERVOIR	115,265	90
		BLUE MESA RESERVOIR	291,650	4
12010002	Alamosa-Trinchera	MOUNTAIN HOME	3,103	70
13010002		TERRACE RESERVOIR	3,147	58
13010005	Conejos	PLATORO RESERVOIR	17,033	29
	Rio Grande Headwaters	CONTINENTAL RESERVOIR	8,895	84
13010001		SANTA MARIA RESERVOIR	9,672	64
		RIO GRANDE RESERVOIR	18,214	82
14080104	Animas	LEMON RESERVOIR	13,274	28
14080107	Mancos	JACKSON GULCH RESERVOIR	5,624	78
14080105	Middle San Juan	LONG HOLLOW RESERVOIR	148	87
14030002	Upper Dolores	GROUNDHOG RESERVOIR	0	3
14030002		MCPHEE RESERVOIR	183,744	26
14080101	Upper San Juan	VALLECITO RESERVOIR	45,034	20
10190006	Big Thompson	MARIANO RESERVOIR	100	8
		LAKE LOVELAND RESERVOIR	2,400	11
		LONE TREE RESERVOIR	2,600	42
		WILLOW CREEK RESERVOIR	5,734	9
		BOYD LAKE	23,500	39
		CARTER LAKE	71,680	89
		LAKE GRANBY	406,930	58

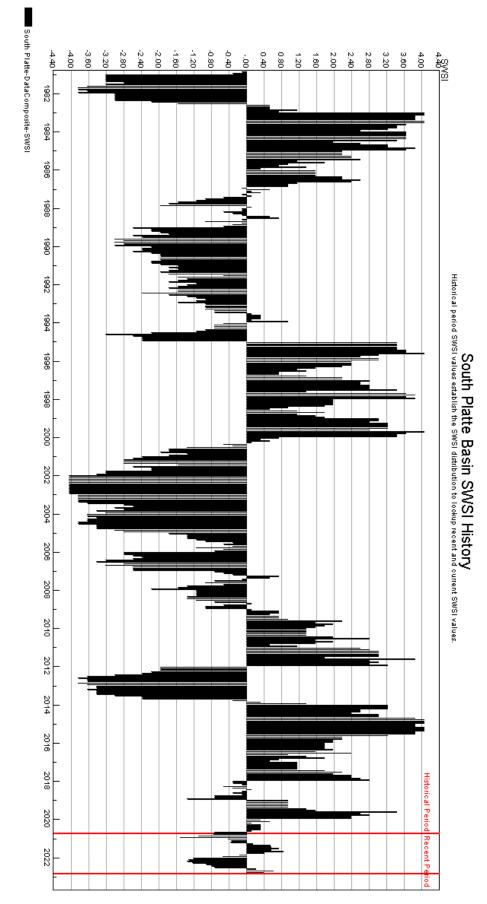
HUC ID	HUC Name	Component Name	Component Volume (AF)	Component NEP by Month
10190007	Cache La Poudre	CACHE LA POUDRE	200	12
		HALLIGAN RESERVOIR	2,700	79
		WINDSOR RESERVOIR	3,100	7
		BLACK HOLLOW RESERVOIR	3,900	90
		FOSSIL CREEK RESERVOIR	4,000	58
		CHAMBERS LAKE	5,000	75
		COBB LAKE	15,300	56
		HORSETOOTH RESERVOIR	87,602	61
		HORSECREEK RESERVOIR	1,500	24
10190003	Middle South Platte-Cherry	MILTON RESERVOIR	3,107	16
10190003	Creek	BARR LAKE	3,428	13
		STANDLEY RESERVOIR	37,700	72
	Middle South Platte-Sterling	JULESBURG RESERVOIR	892	9
		JACKSON LAKE RESERVOIR	1,200	17
10190012		EMPIRE RESERVOIR	3,142	23
10170012		POINT OF ROCKS RESERVOIR	4,512	36
		PREWITT RESERVOIR	7,168	17
		RIVERSIDE RESERVOIR	7,983	44
	South Platte Headwater	ANTERO RESERVOIR	20,000	94
10190001		SPINNEY MOUNTAIN RESERVOIR	39,049	58
		ELEVENMILE CANYON RESERVOIR	100,300	93
	St. Vrain	MARSHALL RESERVOIR	4,500	25
		TERRY RESERVOIR	4,800	51
10190005		UNION RESERVOIR	10,684	62
		GROSS RESERVOIR	15,500	15
		BUTTONROCK (RALPH PRICE) RESERVOIR	16,221	89
10190002	Upper South Platte	CHEESMAN LAKE	74,733	78
10170002		DILLON RESERVOIR	214,300	12
14050001	Upper Yampa	YAMCOLO RESERVOIR	3,306	33
		STAGECOACH RESERVOIR NR OAK CREEK	28,300	32

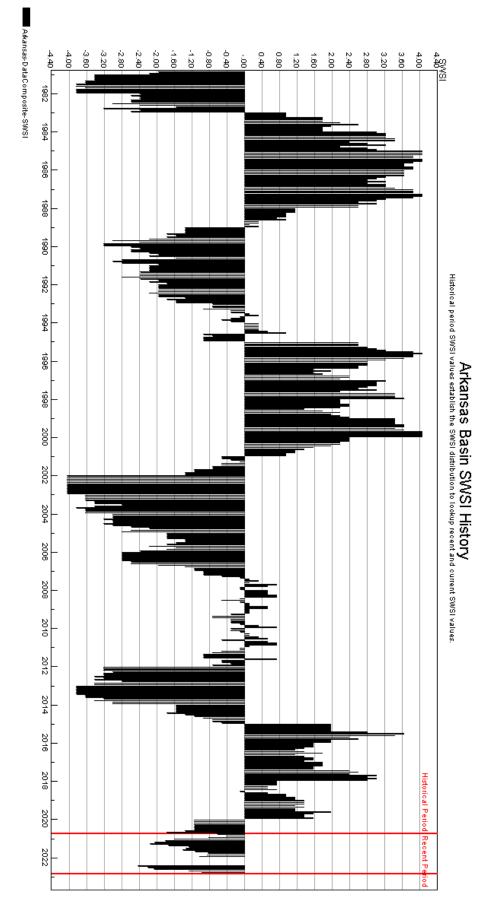
NEP is non exceedance probability for volume of the component compared to this month during the historical period 1980-2020.

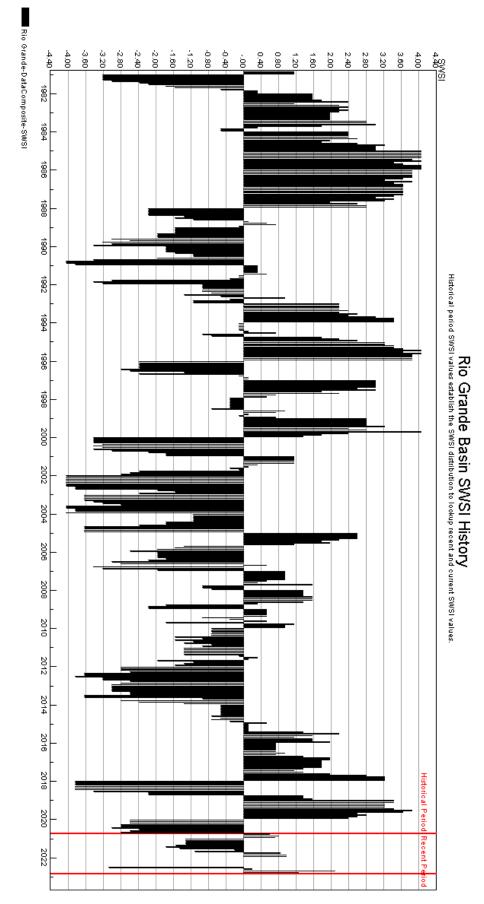
Water Volume NEP Color Scale: 0 (Well Below Normal) 50 (Normal) 100 (Well Above Normal)

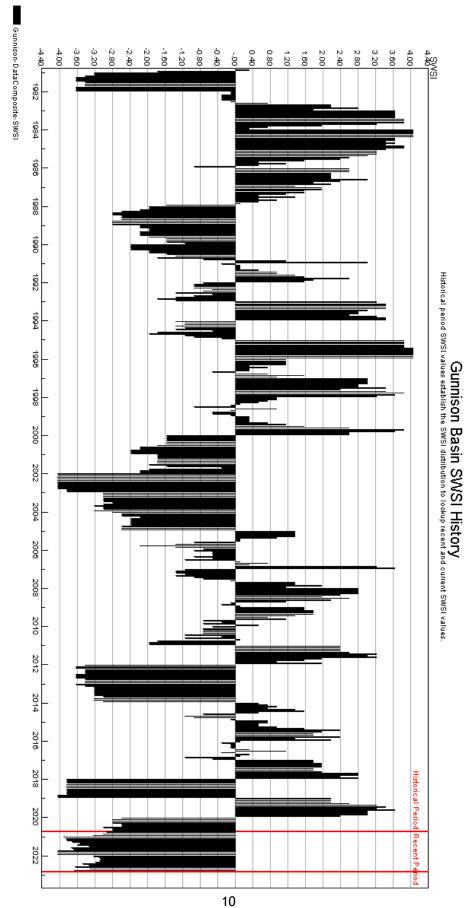
<sup>\*</sup>No longer exists

The SWSI value for the month was +0.4.

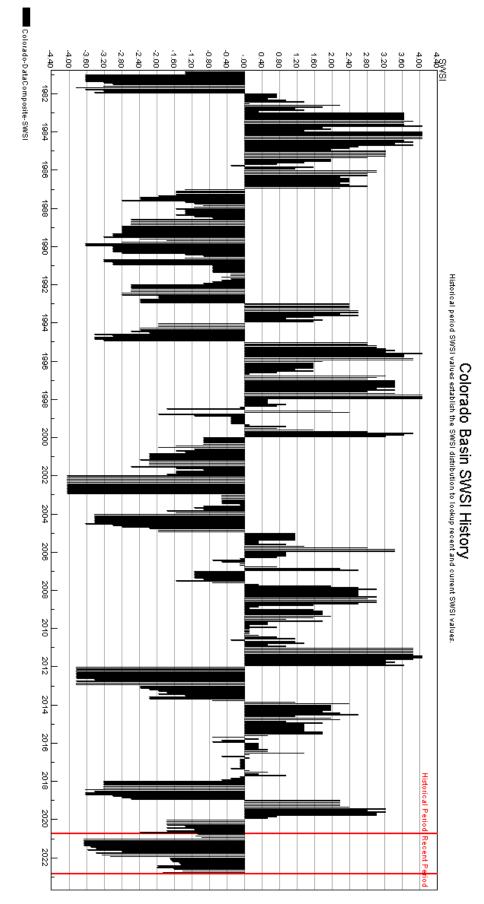


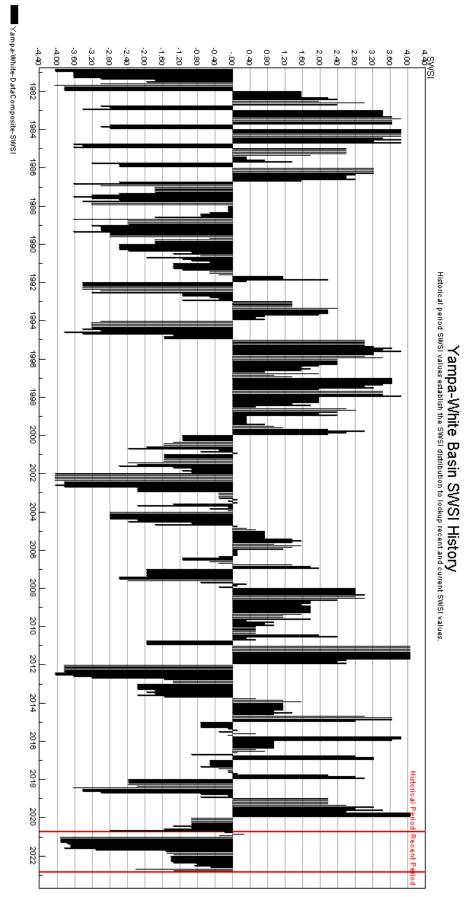




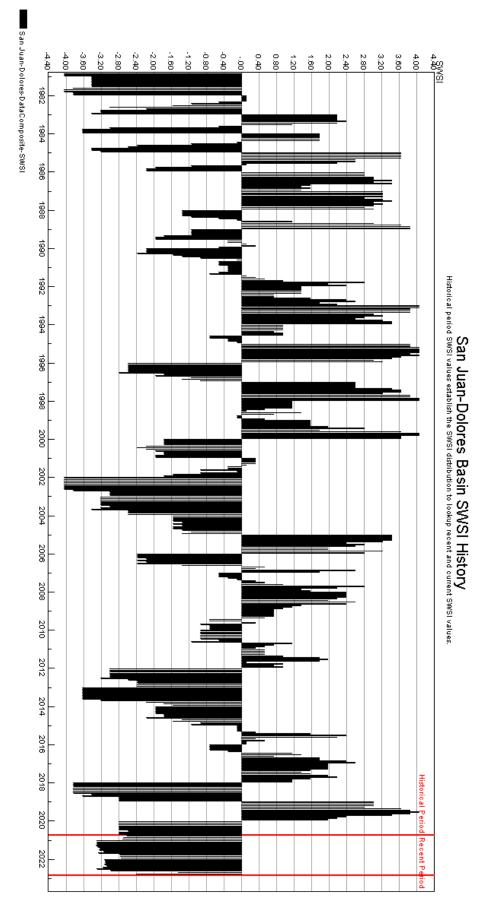


The SWSI value for the month was -1.9.



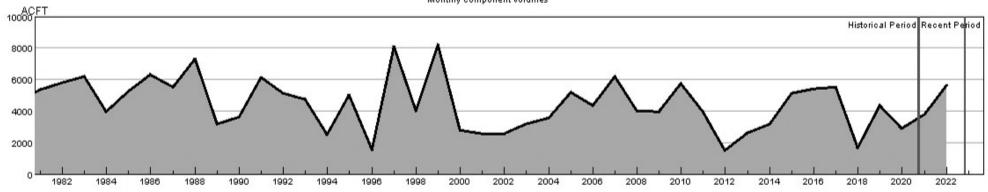


The SWSI value for the month was -2.4.



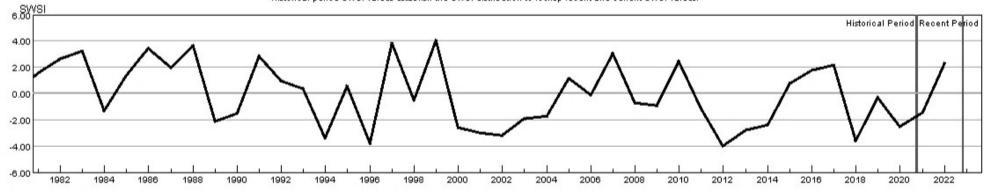
# HUC 14080107 (Mancos) Surface Water Supply - OCT






HUC:14080107-0CT-DataComposite
HUC:14080107-0CT-PrevMoStreamflow
HUC:14080107-0CT-ForecastedRunoff
HUC:14080107-0CT-ReservoirStorage

#### HUC 14080107 (Mancos) SWSI Values - OCT Historical period SWSI values establish the SWSI distribution to lookup recent and current SWSI values.



HUC:14080107-OCT-PrevMoStreamflow-SWSI HUC:14080107-0CT-FreeWostream1006-5WS HUC:14080107-0CT-ForecastedRunoff-5WSI HUC:14080107-0CT-DataComposite-SWSI

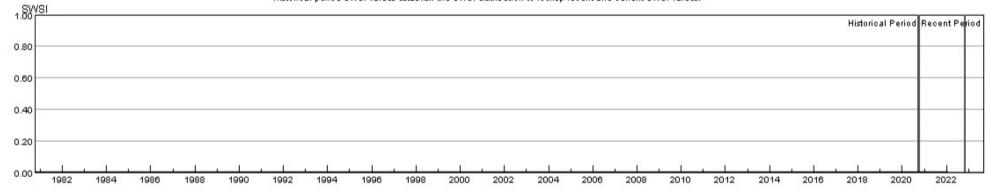
#### HUC 10180001 (North Platte Headwaters) Surface Water Supply - OCT





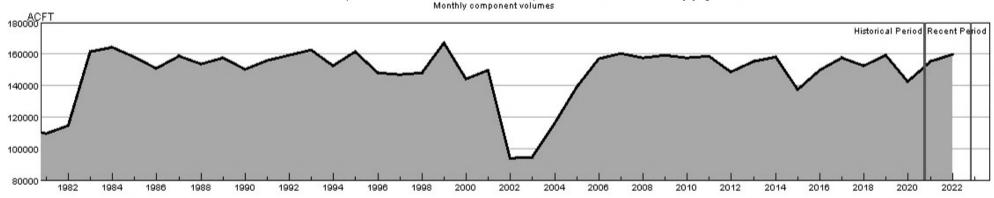
#### HUC 10180001 (North Platte Headwaters) SWSI Values - OCT

Historical period SWSI values establish the SWSI distribution to lookup recent and current SWSI values.



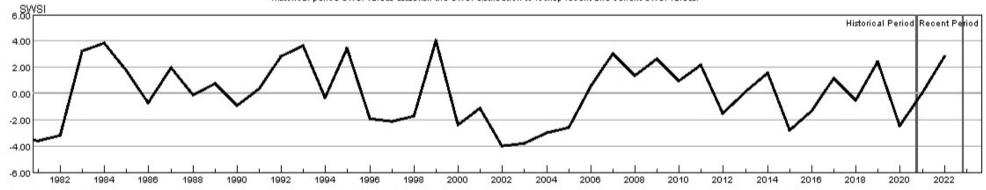
HUC:10180001-OCT-PrevMoStreamflowSWSI HUC:10180001-OCT-ForecastedRunoff-SWSI HUC:10180001-OCT-ReservoirStorage-SWSI HUC:10180001-OCT-DataComposite-SWSI

### HUC 10190001 (South Platte Headwater) Surface Water Supply - OCT



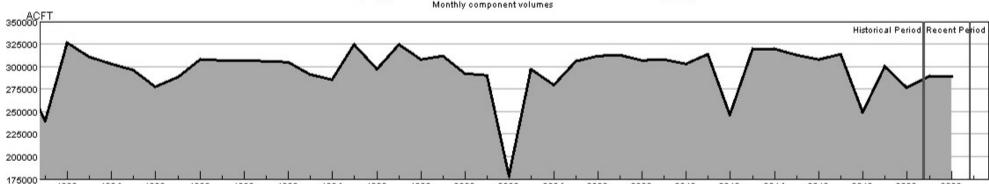
HUC:10190001-0CT-DataComposite HUC:10190001-0CT-PrevMoStreamflow HUC:10190001-0CT-ForecastedRunoff HUC:10190001-0CT-ReservoirStorage

#### HUC 10190001 (South Platte Headwater) SWSI Values - OCT Historical period SWSI values establish the SWSI distribution to lookup recent and current SWSI values.



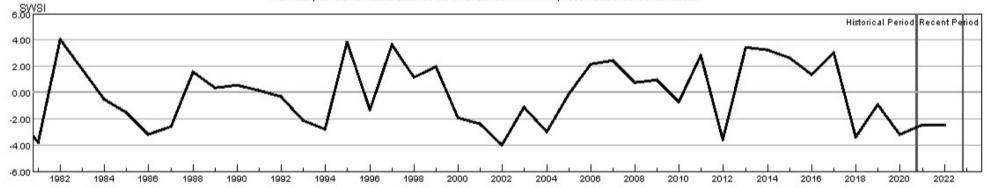
HUC:10190001-OCT-PrevMoStreamflow-SWSI HUC:10190001-UCT-FreeWostreamnow-SWS HUC:10190001-UCT-ForecastedRunoff-SWSI HUC:10190001-UCT-DataComposite-SWSI

# HUC 10190002 (Upper South Platte) Surface Water Supply - OCT



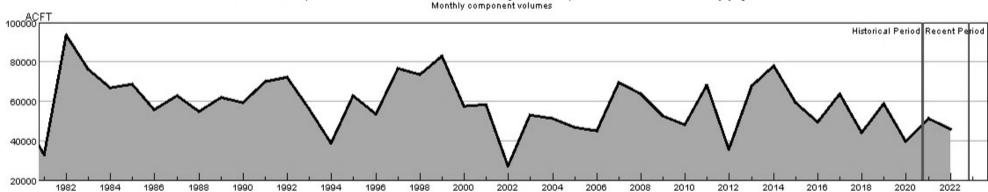
HUC:10190002-0CT-DataComposite HUC:10190002-0CT-PrevMoStreamflow HUC:10190002-0CT-ForecastedRunoff HUC:10190002-0CT-ResenvoirStorage

#### HUC 10190002 (Upper South Platte) SWSI Values - OCT Historical period SWSI values establish the SWSI distribution to lookup recent and current SWSI values.



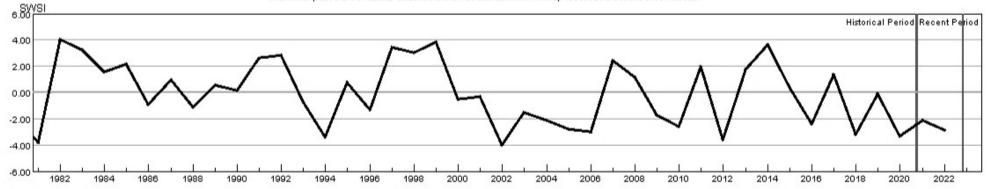
= HUC:10190002-0CT-PrevMoStreamflow-SWSI = HUC:10190002-0CT-ForecastedRunoff-SWSI = HUC:10190002-0CT-ReservoirStorage-SWSI = HUC:10190002-0CT-DataComposite-SWSI

#### HUC 10190003 (Middle South Platte-Cherry Creek) Surface Water Supply - OCT



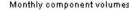
HUC:10190003-0CT-DataComposite HUC:10190003-0CT-PrevMoStreamflow HUC:10190003-0CT-ForecastedRunoff HUC:10190003-0CT-ResenvoirStorage

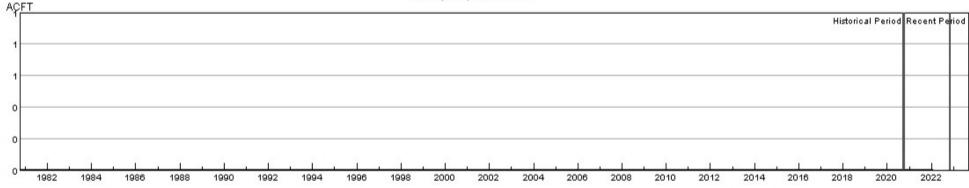
#### HUC 10190003 (Middle South Platte-Cherry Creek) SWSI Values - OCT Historical period SWSI values establish the SWSI distribution to lookup recent and current SWSI values.



HUC:10190003-OCT-PrevMoStreamflow-SWSI HUC:10190003-OCT-ForecastedRunoff-SWSI HUC:10190003-OCT-ReservoirStorage-SWSI HUC:10190003-OCT-DataComposite-SWSI

# HUC 10190004 (Clear) Surface Water Supply - OCT

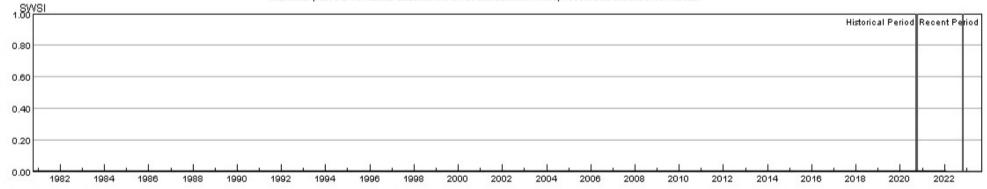




HUC:10190004 OCT-DataComposite
HUC:10190004 OCT-PrevMoStreamflow
HUC:10190004 OCT-ForecastedRunoff
HUC:10190004 OCT-ReservoirStorage

#### HUC 10190004 (Clear) SWSI Values - OCT

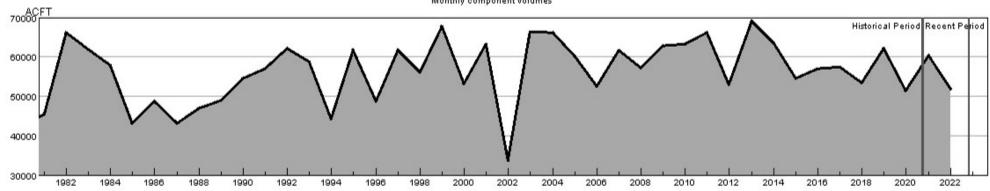
Historical period SWSI values establish the SWSI distribution to lookup recent and current SWSI values.



HUC:10190004-OCT-PrevMoStreamflow-SWSI HUC:10190004-0CT-FreeWostream10W5WS HUC:10190004-0CT-ForecastedRunoff-SWSI HUC:10190004-0CT-DataComposite-SWSI

#### HUC 10190005 (St. Vrain) Surface Water Supply - OCT

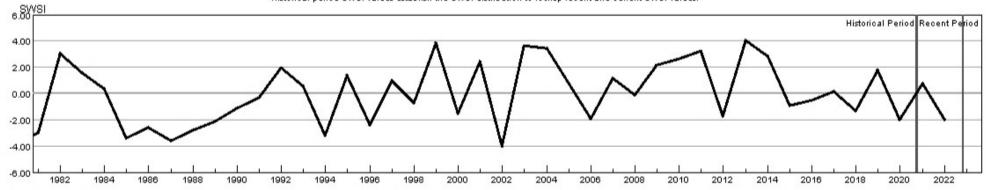




HUC:10190005-0CT-DataComposite HUC:10190005-0CT-PrevMoStreamflow HUC:10190005-0CT-ForecastedRunoff HUC:10190005-0CT-ReservoirStorage

#### HUC 10190005 (St. Vrain) SWSI Values - OCT

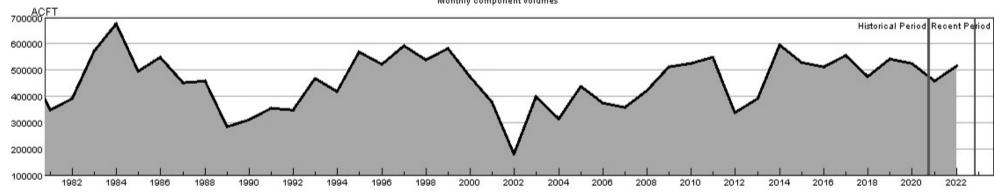
Historical period SWSI values establish the SWSI distribution to lookup recent and current SWSI values.



HUC:10190005-OCT-PrevMoStreamflow-SWSI HUC:10190005-DCT-Foreworstreamfow-SWS HUC:10190005-DCT-ForecastedRunoff-SWSI HUC:10190005-DCT-DataComposite-SWSI

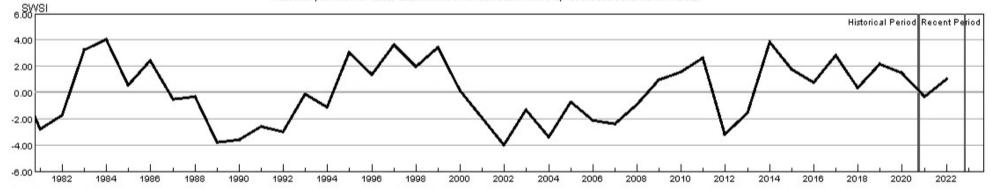
# HUC 10190006 (Big Thompson) Surface Water Supply - OCT





HUC:10190006-0CT-DataComposite HUC:10190006-0CT-PrevMoStreamflow HUC:10190006-0CT-ForecastedRunoff HUC:10190006-0CT-ResenvoirStorage

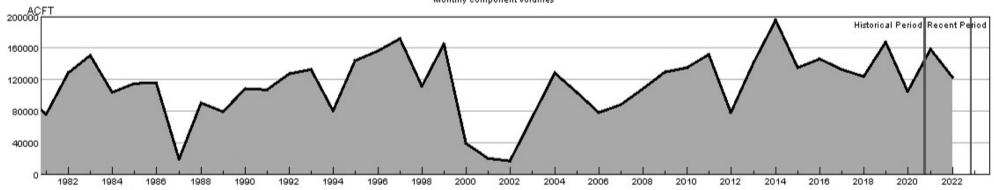
#### HUC 10190006 (Big Thompson) SWSI Values - OCT Historical period SWSI values establish the SWSI distribution to lookup recent and current SWSI values.



= HUC:10190006-OCT-PrevMoStreamflow-SWSI HUC:10190006-OCT-ForecastedRunoff-SWSI = HUC:10190006-OCT-ReservoirStorage-SWSI = HUC:10190006-OCT-DataComposite-SWSI

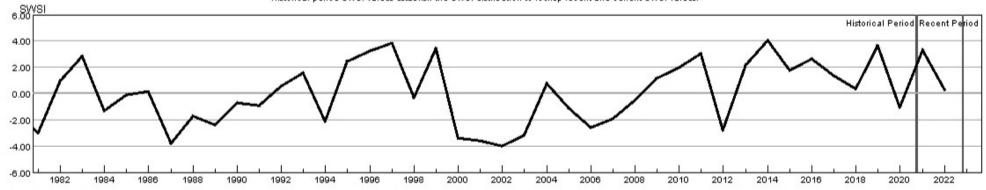
# HUC 10190007 (Cache La Poudre) Surface Water Supply - OCT





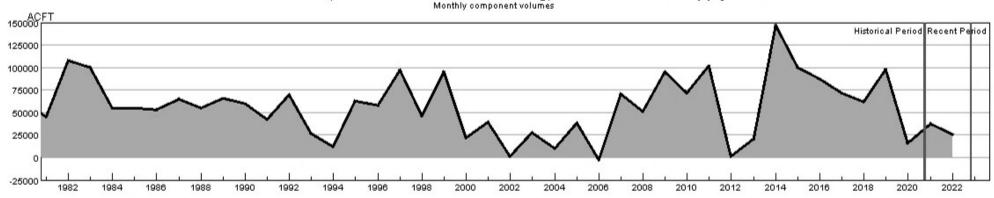
HUC:10190007-0CT-DataComposite
HUC:10190007-0CT-PrevMoStreamflow
HUC:10190007-0CT-ForecastedRunoff
HUC:10190007-0CT-ReservoirStorage

#### HUC 10190007 (Cache La Poudre) SWSI Values - OCT Historical period SWSI values establish the SWSI distribution to lookup recent and current SWSI values.



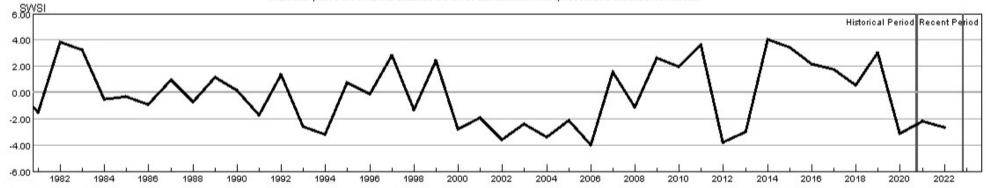
HUC:10190007-OCT-PrevMoStreamflow-SWSI HUC:10190007-UCT-FreeWostreamnow-SWS HUC:10190007-UCT-ForecastedRunoff-SWSI HUC:10190007-UCT-DataComposite-SWSI

#### HUC 10190012 (Middle South Platte-Sterling) Surface Water Supply - OCT



HUC:10190012-0CT-DataComposite HUC:10190012-0CT-PrevMoStreamflow HUC:10190012-0CT-ForecastedRunoff HUC:10190012-0CT-ReservoirStorage

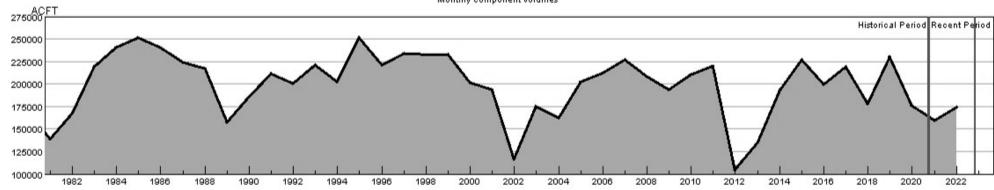
#### HUC 10190012 (Middle South Platte-Sterling) SWSI Values - OCT Historical period SWSI values establish the SWSI distribution to lookup recent and current SWSI values.



= HUC:10190012-OCT-PrevMoStreamflow-SWSI = HUC:10190012-OCT-ForecastedRunoff-SWSI = HUC:10190012-OCT-ReservoirStorage-SWSI = HUC:10190012-OCT-DataComposite-SWSI

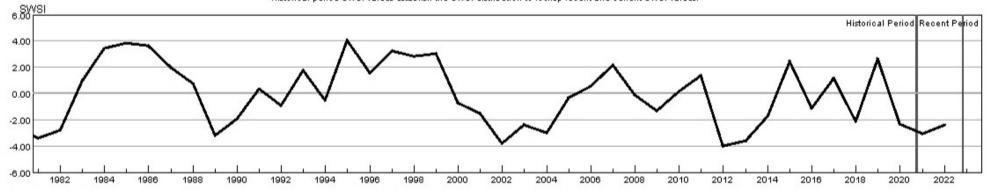
### HUC 11020001 (Arkansas Headwaters) Surface Water Supply - OCT





HUC:11020001-0CT-DataComposite HUC:11020001-0CT-PrevMoStreamflow HUC:11020001-0CT-ForecastedRunoff HUC:11020001-0CT-ReservoirStorage

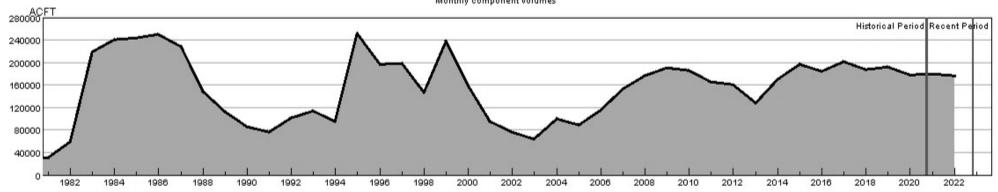
#### HUC 11020001 (Arkansas Headwaters) SWSI Values - OCT Historical period SWSI values establish the SWSI distribution to lookup recent and current SWSI values.



HUC:11020001-OCT-PrevMoStreamflow-SWSI HUC:11020001-UCT-FreeWostreamnow-SWS HUC:11020001-OCT-ForecastedRunoff-SWSI HUC:11020001-OCT-DataComposite-SWSI

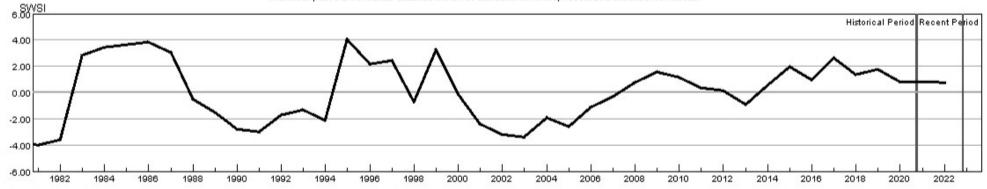
# HUC 11020002 (Upper Arkansas) Surface Water Supply - OCT





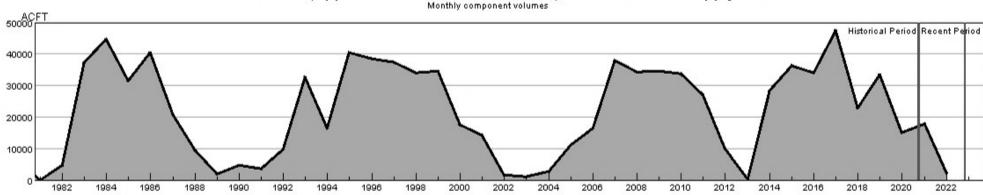
HUC:11020002-0CT-DataComposite HUC:11020002-0CT-PrevMoStreamflow HUC:11020002-0CT-ForecastedRunoff HUC:11020002-0CT-ReservoirStorage

#### HUC 11020002 (Upper Arkansas) SWSI Values - OCT Historical period SWSI values establish the SWSI distribution to lookup recent and current SWSI values.



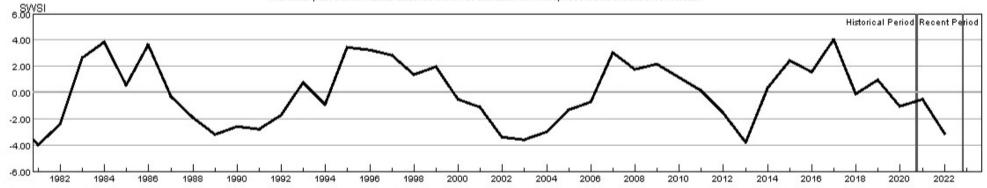
= HUC:11020002-0CT-PrevMoStreamflow-SWSI = HUC:11020002-0CT-ForecastedRunoff-SWSI = HUC:11020002-0CT-ReservoirStorage-SWSI = HUC:11020002-0CT-DataComposite-SWSI

#### HUC 11020005 (Upper Arkansas-Lake Meredith) Surface Water Supply - OCT



HUC:11020005-0CT-DataComposite HUC:11020005-0CT-PrevMoStreamflow HUC:11020006-0CT-ForecastedRunoff HUC:11020005-0CT-ReservoirStorage

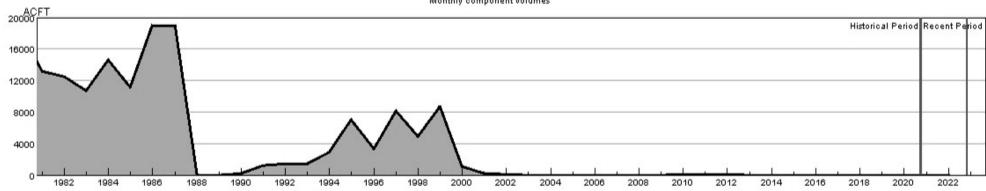
#### HUC 11020005 (Upper Arkansas-Lake Meredith) SWSI Values - OCT Historical period SWSI values establish the SWSI distribution to lookup recent and current SWSI values.



HUC:11020005-OCT-PrevMoStreamflow-SWSI HUC:11020005-OCT-FreeWostreamnow-SWS HUC:11020005-OCT-ForecastedRunoff-SWSI HUC:11020005-OCT-DataComposite-SWSI

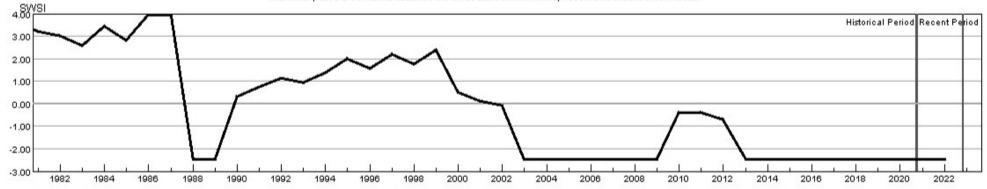
# HUC 11020006 (Huerfano) Surface Water Supply - OCT





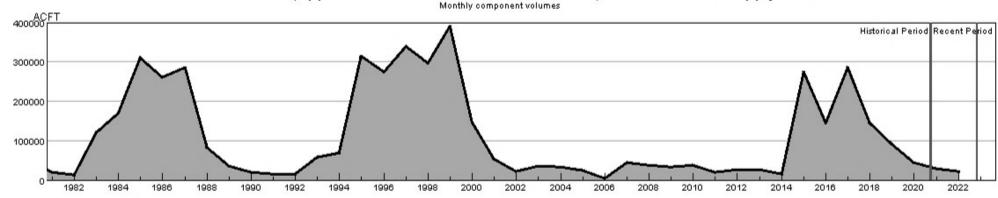
HUC:11020006-0CT-DataComposite
HUC:11020006-0CT-PrevMoStreamflow
HUC:11020006-0CT-ForecastedRunoff
HUC:11020006-0CT-ReservoirStorage

#### HUC 11020006 (Huerfano) SWSI Values - OCT Historical period SWSI values establish the SWSI distribution to lookup recent and current SWSI values.



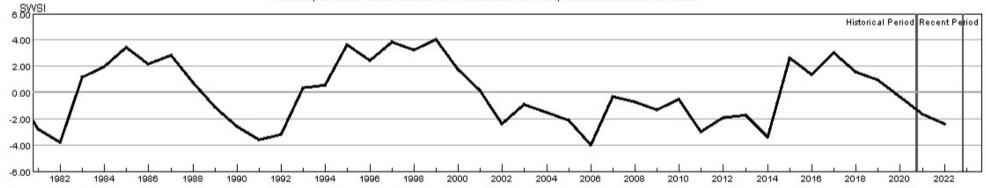
HUC:11020006-OCT-PrevMoStreamflow-SWSI HUC:11020006-DCT-Foreworstreamfow-SWS HUC:11020006-DCT-ForecastedRunoff-SWSI HUC:11020006-DCT-DataComposite-SWSI

#### HUC 11020009 (Upper Arkansas-John Martin Reservoir) Surface Water Supply - OCT



HUC:11020009-0CT-DataComposite HUC:11020009-0CT-PrevMoStreamflow HUC:11020009-0CT-ForecastedRunoff HUC:11020009-0CT-ReservoirStorage

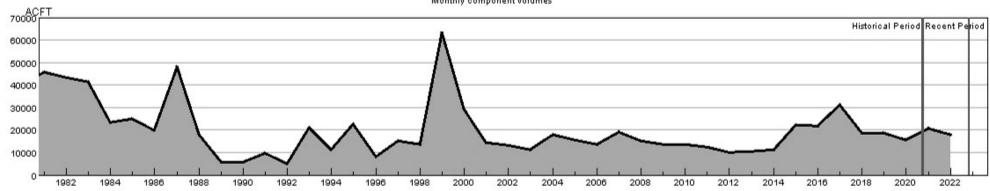
#### HUC 11020009 (Upper Arkansas-John Martin Reservoir) SWSI Values - OCT Historical period SWSI values establish the SWSI distribution to lookup recent and current SWSI values.



HUC:11020009-OCT-PrevMoStreamflow-SWSI HUC:11020009-UCT-FreeWostreamnow-SWS HUC:11020009-UCT-ForecastedRunoff-SWSI HUC:11020009-UCT-DataComposite-SWSI

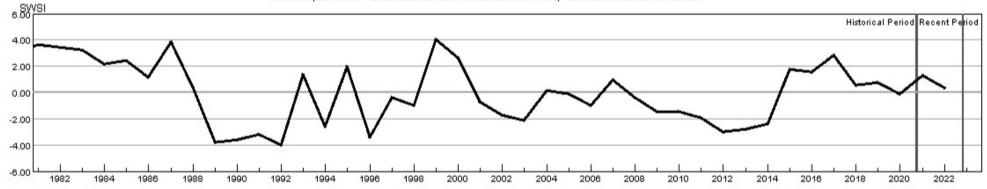
# HUC 11020010 (Purgatoire) Surface Water Supply - OCT





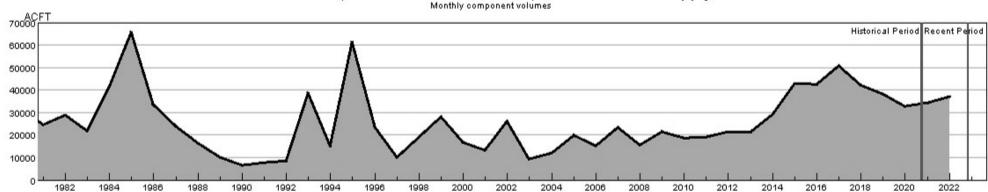
HUC:11020010-0CT-DataComposite
HUC:11020010-0CT-PrevMoStreamflow
HUC:11020010-0CT-ForecastedRunoff
HUC:11020010-0CT-ReservoirStorage

#### HUC 11020010 (Purgatoire) SWSI Values - OCT Historical period SWSI values establish the SWSI distribution to lookup recent and current SWSI values.



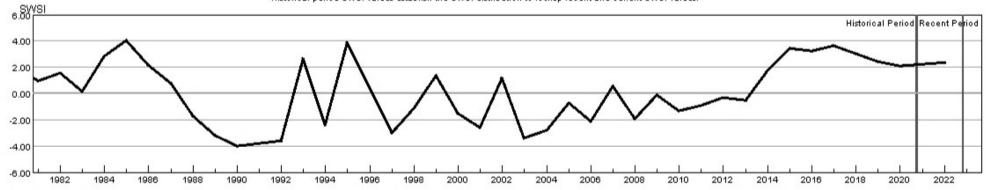
HUC:11020010-OCT-PrevMoStreamflow-SWSI HUC:11020010-UCT-FreeWostream10W-SWS HUC:11020010-UCT-ForecastedRunoff-SWSI HUC:11020010-UCT-DataComposite-SWSI

# HUC 13010001 (Rio Grande Headwaters) Surface Water Supply - OCT



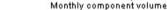
HUC:13010001-0CT-DataComposite
HUC:13010001-0CT-PrevMoStreamflow
HUC:13010001-0CT-ForecastedRunoff
HUC:13010001-0CT-ReservoirStorage

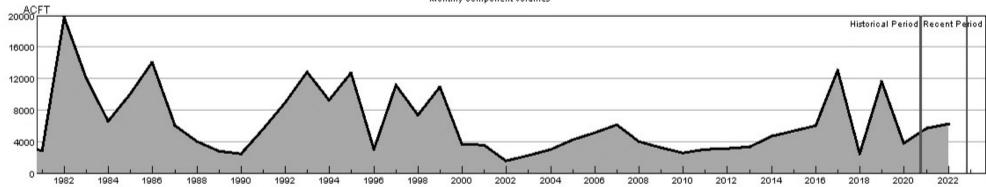
#### HUC 13010001 (Rio Grande Headwaters) SWSI Values - OCT Historical period SWSI values establish the SWSI distribution to lookup recent and current SWSI values.



HUC:13010001-OCT-PrevMoStreamflow-SWSI HUC: 13010001-OCT-ForecastedRunoff-SWSI HUC: 13010001-OCT-ReservoirStorage-SWSI HUC:13010001-OCT-DataComposite-SWSI

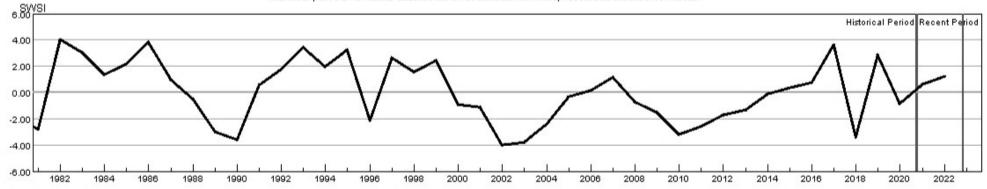
### HUC 13010002 (Alamosa-Trinchera) Surface Water Supply - OCT





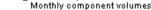
HUC:13010002-0CT-DataComposite
HUC:13010002-0CT-PrevMoStreamflow
HUC:13010002-0CT-ForecastedRunoff
HUC:13010002-0CT-ReservoirStorage

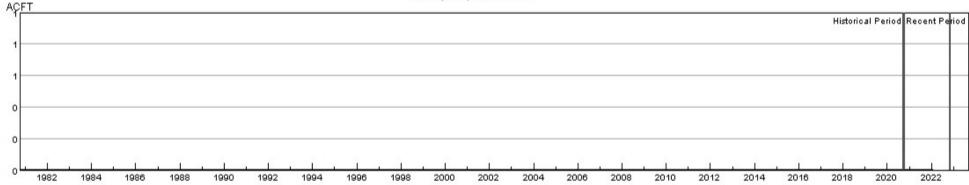
#### HUC 13010002 (Alamosa-Trinchera) SWSI Values - OCT Historical period SWSI values establish the SWSI distribution to lookup recent and current SWSI values.



■ HUC:13010002-0CT-PrevMoStreamflow-SWSI HUC:13010002-0CT-ForecastedRunoff-SWSI HUC:13010002-0CT-ReservoirStorage-SWSI ■HUC:13010002-0CT-DataComposite-SWSI

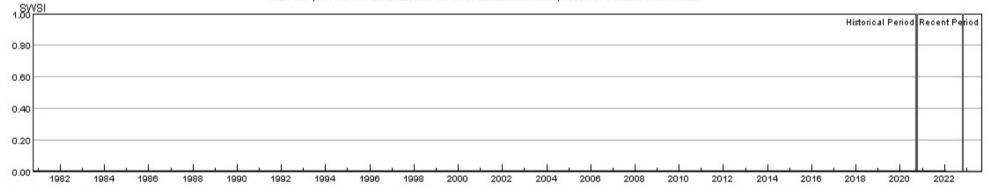
# HUC 13010004 (Saguache) Surface Water Supply - OCT





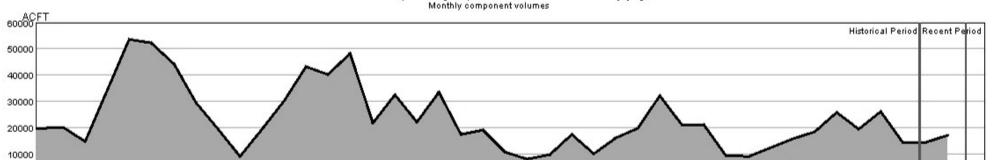
HUC:13010004 OCT-DataComposite
HUC:13010004 OCT-PrevMoStreamflow
HUC:13010004 OCT-ForecastedRunoff
HUC:13010004 OCT-ReservoirStorage

#### HUC 13010004 (Saguache) SWSI Values - OCT Historical period SWSI values establish the SWSI distribution to lookup recent and current SWSI values.



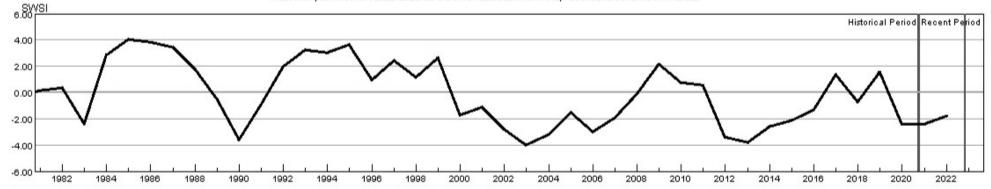
HUC:13010004-OCT-PrevMoStreamflow-SWSI HUC:13010004-0CT-FreeWostream1006-5WS HUC:13010004-0CT-ReservoirStorage-SWSI HUC:13010004-0CT-DataComposite-SWSI

### HUC 13010005 (Conejos) Surface Water Supply - OCT




HUC:13010005-0CT-DataComposite
HUC:13010005-0CT-PrevMoStreamflow
HUC:13010005-0CT-ForecastedRunoff
HUC:13010005-0CT-ReservoirStorage

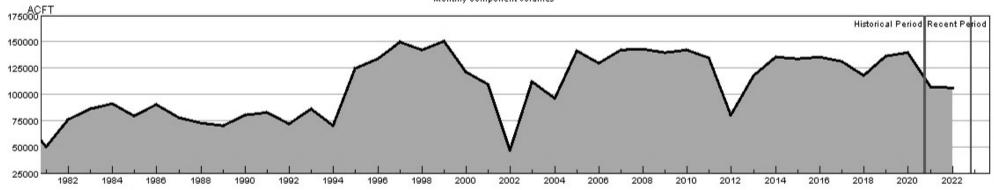
#### HUC 13010005 (Conejos) SWSI Values - OCT Historical period SWSI values establish the SWSI distribution to lookup recent and current SWSI values.



HUC:13010005-OCT-PrevMoStreamflow-SWSI HUC:13010006-DCT-FreeWostream10W-SWS HUC:13010006-DCT-ForecastedRunoff-SWSI HUC:13010006-DCT-PataComposite-SWSI

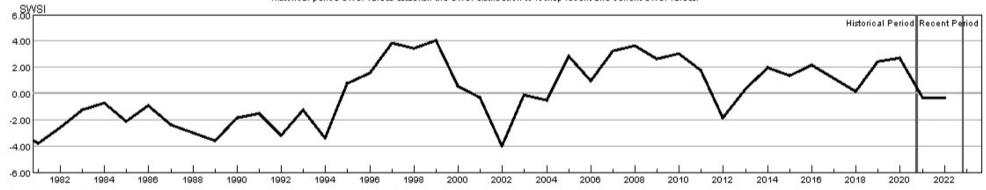
### HUC 14010001 (Colorado Headwaters) Surface Water Supply - OCT





HUC:14010001-0CT-DataComposite
HUC:14010001-0CT-PrevMoStreamflow
HUC:14010001-0CT-ForecastedRunoff
HUC:14010001-0CT-ReservoirStorage

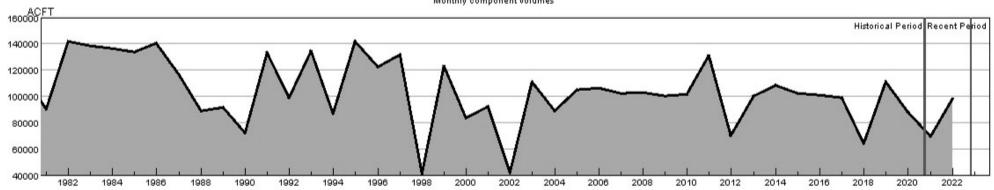
#### HUC 14010001 (Colorado Headwaters) SWSI Values - OCT Historical period SWSI values establish the SWSI distribution to lookup recent and current SWSI values.



HUC:14010001-OCT-PrevMoStreamflow-SWSI HUC:14010001-UCT-FreeWostream1006-SWS HUC:14010001-UCT-ForecastedRunoff-SWSI HUC:14010001-UCT-DataComposite-SWSI

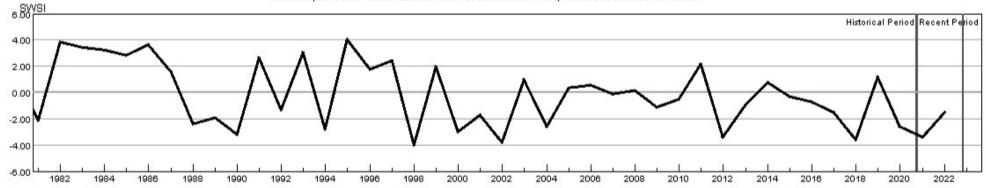
### HUC 14010002 (Blue) Surface Water Supply - OCT





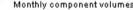
HUC:14010002-0CT-DataComposite
HUC:14010002-0CT-PrevMoStreamflow
HUC:14010002-0CT-ForecastedRunoff
HUC:14010002-0CT-ReservoirStorage

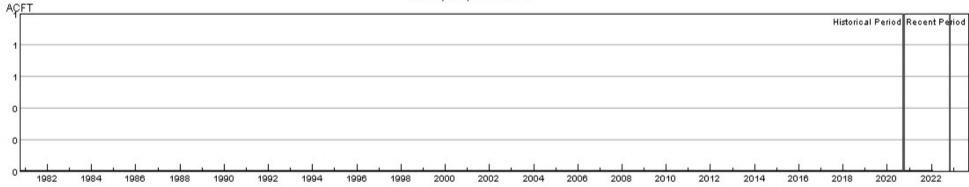
#### HUC 14010002 (Blue) SWSI Values - OCT Historical period SWSI values establish the SWSI distribution to lookup recent and current SWSI values.



→ HUC:14010002-0CT-PrevMoStreamflow-SWSI HUC:14010002-0CT-ForecastedRunoff-SWSI → HUC:14010002-0CT-ReservoirStorage-SWSI → HUC:14010002-0CT-DataComposite-SWSI

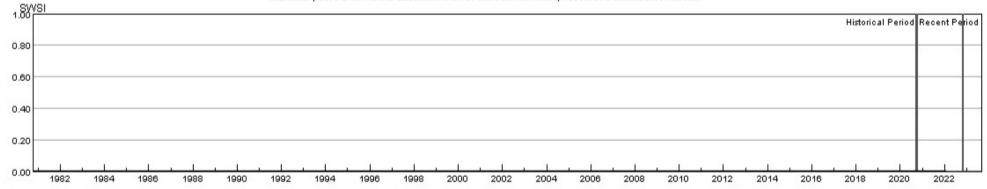
# HUC 14010003 (Eagle) Surface Water Supply - OCT





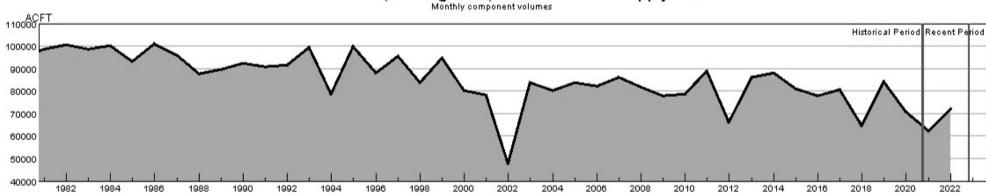
HUC:14010003-0CT-DataComposite
HUC:14010003-0CT-PrevMoStreamflow
HUC:14010003-0CT-ForecastedRunoff
HUC:14010003-0CT-ReservoirStorage

#### HUC 14010003 (Eagle) SWSI Values - OCT Historical period SWSI values establish the SWSI distribution to lookup recent and current SWSI values.



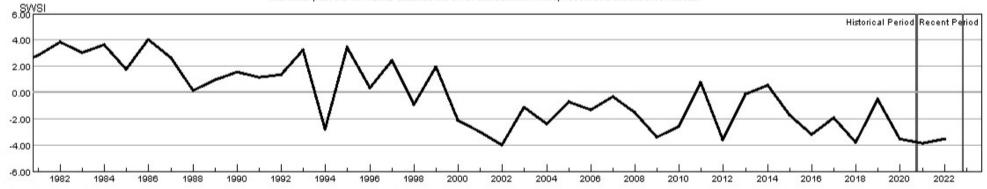
HUC:14010003-0CT-PrevMoStreamflow-SWSI
 HUC:14010003-0CT-ForeoastedRunoff-SWSI
 HUC:14010003-0CT-ReservoirStorage-SWSI
 HUC:14010003-0CT-DataComposite-SWSI

## HUC 14010004 (Roaring Fork) Surface Water Supply - OCT



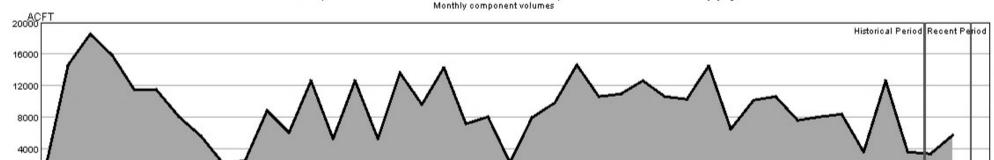
HUC:14010004-0CT-DataComposite HUC:14010004-0CT-PrevMoStreamflow HUC:14010004-0CT-ForecastedRunoff HUC:14010004-0CT-ReservoirStorage

### HUC 14010004 (Roaring Fork) SWSI Values - OCT Historical period SWSI values establish the SWSI distribution to lookup recent and current SWSI values.



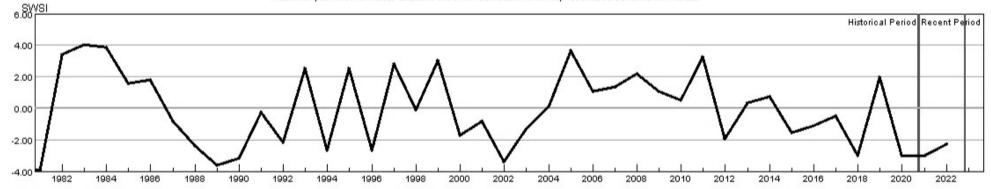
HUC:14010004-0CT-PrevMoStreamflow-SWSI HUC:14010004-0CT-ForecastedRunoff-SWSI HUC:14010004-0CT-ReservoirStorage-SWSI HUC:14010004-0CT-DataComposite-SWSI

# HUC 14010005 (Colorado Headwaters-Plateau) Surface Water Supply - OCT



HUC:14010005-0CT-DataComposite
HUC:14010005-0CT-PrevMoStreamflow
HUC:14010005-0CT-ForecastedRunoff
HUC:14010005-0CT-ReservoirStorage

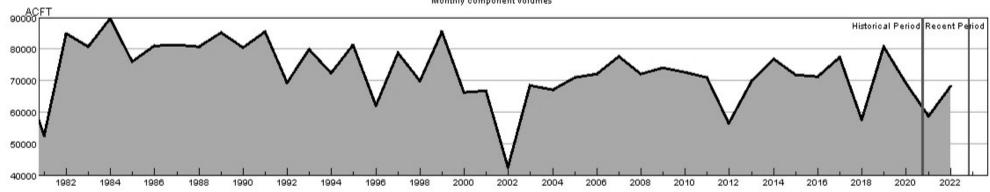
### HUC 14010005 (Colorado Headwaters-Plateau) SWSI Values - OCT Historical period SWSI values establish the SWSI distribution to lookup recent and current SWSI values.



HUC:14010005-OCT-PrevMoStreamflow-SWSI HUC:14010005-DCT-Forewastreamnow-SWS HUC:14010005-DCT-ForecastedRunoff-SWSI HUC:14010005-DCT-DataComposite-SWSI

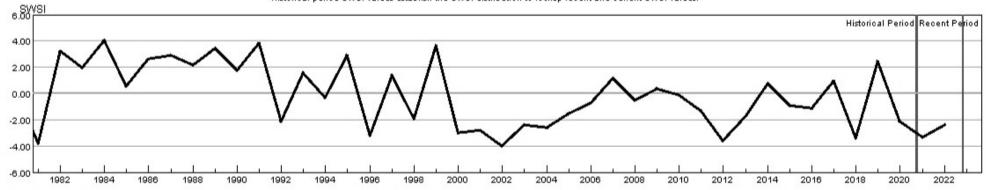
## HUC 14020001 (East-Taylor) Surface Water Supply - OCT





HUC:14020001-0CT-DataComposite
HUC:14020001-0CT-PrevMoStreamflow
HUC:14020001-0CT-ForecastedRunoff
HUC:14020001-0CT-ReservoirStorage

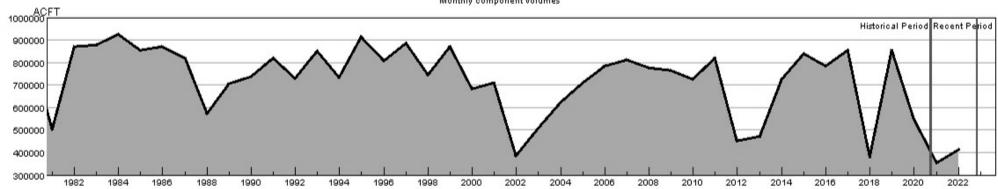
### HUC 14020001 (East-Taylor) SWSI Values - OCT Historical period SWSI values establish the SWSI distribution to lookup recent and current SWSI values.



HUC:14020001-0CT-PrevMoStreamflow-SWSI HUC:14020001-0CT-ForecastedRunoff-SWSI HUC:14020001-0CT-ReservoirStorage-SWSI HUC:14020001-OCT-DataComposite-SWSI

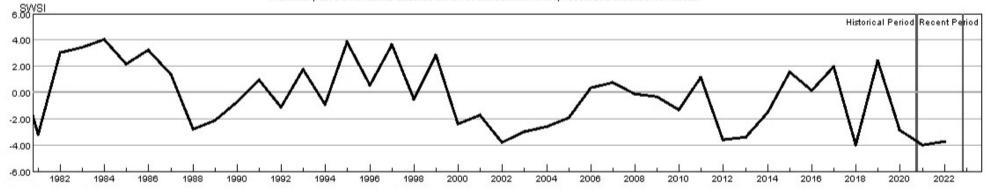
# HUC 14020002 (Upper Gunnison) Surface Water Supply - OCT





HUC:14020002-0CT-DataComposite HUC:14020002-0CT-PrevMoStreamflow HUC:14020002-0CT-ForecastedRunoff HUC:14020002-0CT-ReservoirStorage

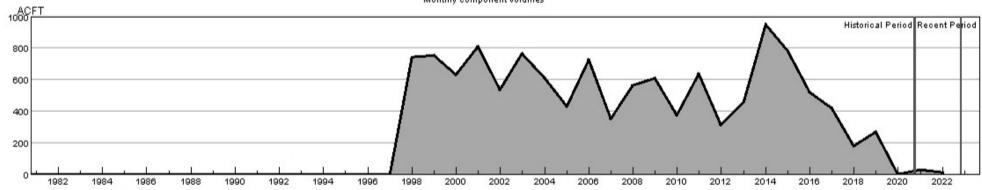
### HUC 14020002 (Upper Gunnison) SWSI Values - OCT Historical period SWSI values establish the SWSI distribution to lookup recent and current SWSI values.



HUC:14020002-0CT-PrevMoStreamflow-SWSI HUC:14020002-0CT-ForecastedRunoff-SWSI HUC:14020002-0CT-ReservoirStorage-SWSI HUC:14020002-0CT-DataComposite-SWSI

## HUC 14020003 (Tomichi) Surface Water Supply - OCT

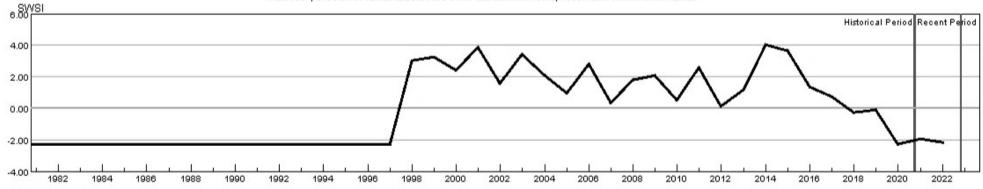




HUC:14020003-0CT-DataComposite
HUC:14020003-0CT-PrevMoStreamflow
HUC:14020003-0CT-ForecastedRunoff
HUC:14020003-0CT-ReservoirStorage

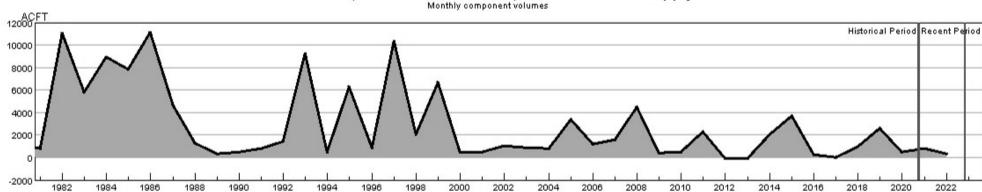
#### HUC 14020003 (Tomichi) SWSI Values - OCT

Historical period SWSI values establish the SWSI distribution to lookup recent and current SWSI values.



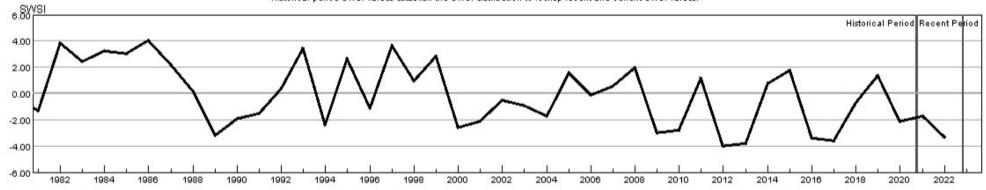
HUC:14020003-OCT-PrevMoStreamflow-SWSI HUC:14020003-DCT-FreeWostreamfow-SWS HUC:14020003-DCT-ForecastedRunoff-SWSI HUC:14020003-DCT-DataComposite-SWSI

## HUC 14020004 (North Fork Gunnison) Surface Water Supply - OCT



HUC:14020004-0CT-DataComposite
HUC:14020004-0CT-PrevMoStreamflow
HUC:14020004-0CT-ForecastedRunoff
HUC:14020004-0CT-ReservoirStorage


### HUC 14020004 (North Fork Gunnison) SWSI Values - OCT Historical period SWSI values establish the SWSI distribution to lookup recent and current SWSI values.



HUC:14020004-0CT-PrevMoStreamflow-SWSI HUC:14020004-0CT-ForecastedRunoff-SWSI HUC:14020004-0CT-ReservoirStorage-SWSI HUC:14020004-0CT-DataComposite-SWSI

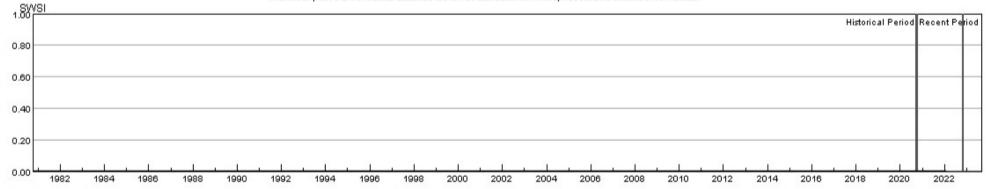
# HUC 14020005 (Lower Gunnison) Surface Water Supply - OCT





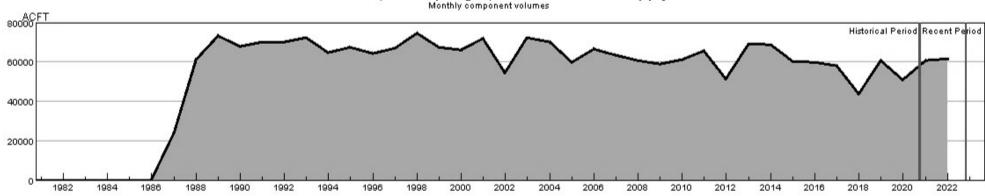
HUC:14020005-0CT-DataComposite
HUC:14020005-0CT-PrevMoStreamflow
HUC:14020005-0CT-ForecastedRunoff
HUC:14020005-0CT-ReservoirStorage

### HUC 14020005 (Lower Gunnison) SWSI Values - OCT Historical period SWSI values establish the SWSI distribution to lookup recent and current SWSI values.



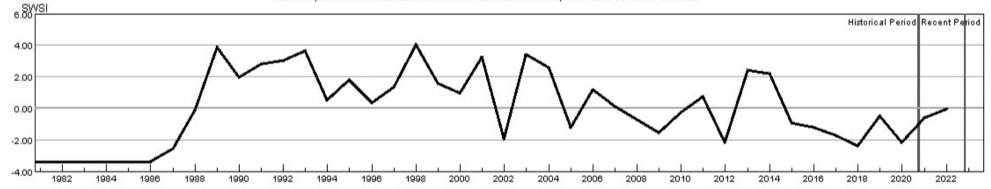
HUC:14020005-OCT-PrevMoStreamflow-SWSI HUC:14020005-DCT-Foreworstreamfow-SWS HUC:14020005-DCT-ForecastedRunoff-SWSI HUC:14020005-DCT-DataComposite-SWSI

## HUC 14020006 (Uncompandere) Surface Water Supply - OCT



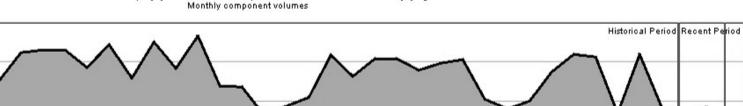
HUC:14020006-0CT-DataComposite
HUC:14020006-0CT-PrevMoStreamflow
HUC:14020006-0CT-ForecastedRunoff
HUC:14020006-0CT-ReservoirStorage

### HUC 14020006 (Uncompandere) SWSI Values - OCT Historical period SWSI values establish the SWSI distribution to lookup recent and current SWSI values.



= HUC:14020006-OCT-PrevMoStreamflow-SWSI HUC:14020006-OCT-ForecastedRunoff-SWSI = HUC:14020006-OCT-ReservoirStorage-SWSI = HUC:14020006-OCT-DataComposite-SWSI

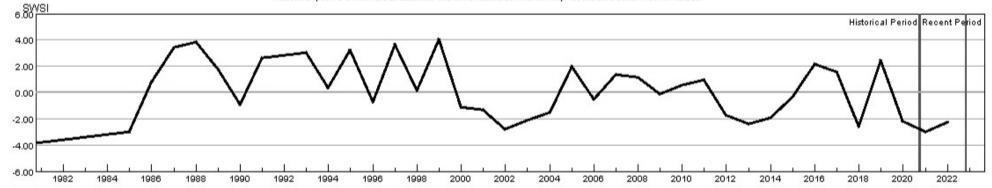
# HUC 14030002 (Upper Dolores) Surface Water Supply - OCT



HUC:14030002-0CT-DataComposite
HUC:14030002-0CT-PrevMoStreamflow
HUC:14030002-0CT-ForecastedRunoff
HUC:14030002-0CT-ReservoirStorage

400000FT


### HUC 14030002 (Upper Dolores) SWSI Values - OCT Historical period SWSI values establish the SWSI distribution to lookup recent and current SWSI values.



HUC:14030002-0CT-PrevMoStreamflow-SWSI HUC:14030002-0CT-ForecastedRunoff-SWSI HUC:14030002-0CT-ReservoirStorage-SWSI HUC:14030002-0CT-DataComposite-SWSI

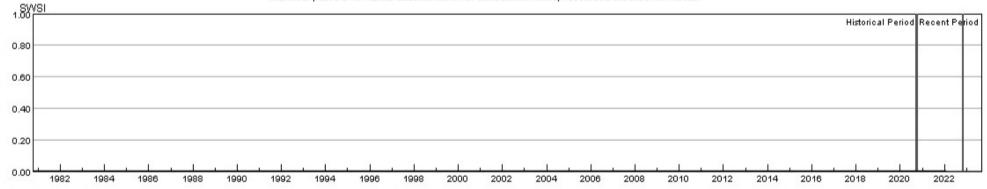
# HUC 14030003 (San Miguel) Surface Water Supply - OCT





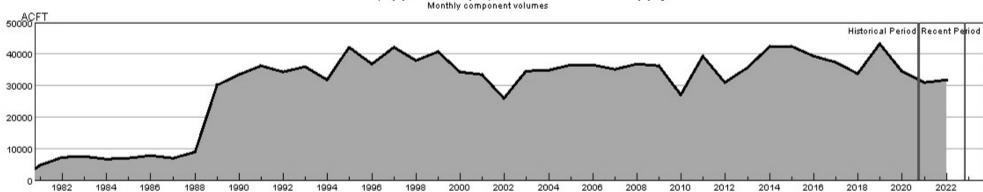
HUC:14030003-0CT-DataComposite
HUC:14030003-0CT-PrevMoStreamflow
HUC:14030003-0CT-ForecastedRunoff
HUC:14030003-0CT-ReservoirStorage

### HUC 14030003 (San Miguel) SWSI Values - OCT Historical period SWSI values establish the SWSI distribution to lookup recent and current SWSI values.



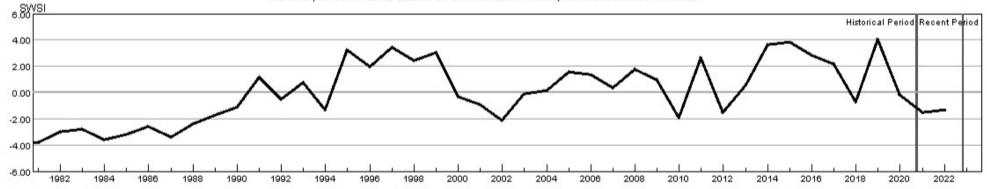
HUC:14030003-DCT-PrevMoStreamflow-SWSI HUC:14030003-DCT-ForecastedRunoff-SWSI HUC:14030003-DCT-ReservoirStorage-SWSI ■HUC:14030003-OCT-DataComposite-SWSI

## HUC 14050001 (Upper Yampa) Surface Water Supply - OCT



HUC:14050001-0CT-DataComposite
HUC:14050001-0CT-PrevMoStreamflow
HUC:14050001-0CT-ForecastedRunoff
HUC:14050001-0CT-ReservoirStorage

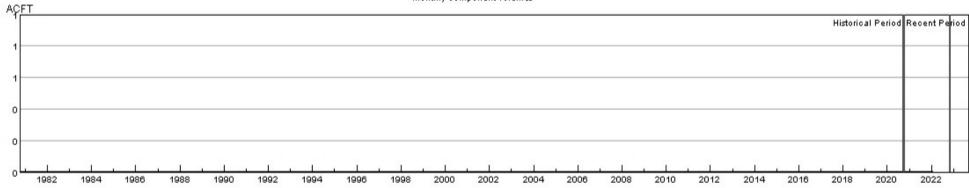
### HUC 14050001 (Upper Yampa) SWSI Values - OCT Historical period SWSI values establish the SWSI distribution to lookup recent and current SWSI values.



HUC:14050001-OCT-PrevMoStreamflow-SWSI HUC:14050001-0CT-FreeWostreamnow-SWS HUC:14050001-0CT-ForecastedRunoff-SWSI HUC:14050001-0CT-DataComposite-SWSI

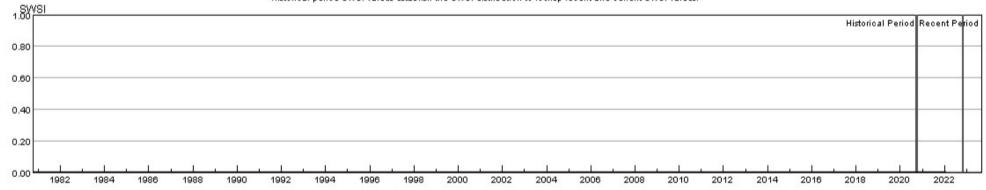
### HUC 14050002 (Lower Yampa) Surface Water Supply - OCT





HUC:14050002-0CT-DataComposite
HUC:14050002-0CT-PrevMoStreamflow
HUC:14050002-0CT-ForecastedRunoff
HUC:14050002-0CT-ReservoirStorage


### HUC 14050002 (Lower Yampa) SWSI Values - OCT Historical period SWSI values establish the SWSI distribution to lookup recent and current SWSI values.



HUC:14050002-0CT-PrevMoStreamflow-SWSI HUC:14050002-0CT-ForecastedRunoff-SWSI HUC:14050002-0CT-ReservoirStorage-SWSI HUC:14050002-0CT-DataComposite-SWSI

#### HUC 14050003 (Little Snake) Surface Water Supply - OCT

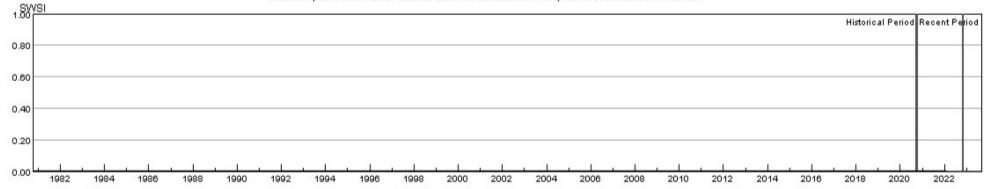




HUC:14050003-OCT-DataComposite
HUC:14050003-OCT-PrevMoStreamflow
HUC:14050003-OCT-ForeoastedRunoff
HUC:14050003-OCT-ReservoirStorage

#### HUC 14050003 (Little Snake) SWSI Values - OCT


Historical period SWSI values establish the SWSI distribution to lookup recent and current SWSI values.



HUC:14050003-OCT-PrevMoStreamflow-SWSI HUC:14050003-OCT-ForecastedRunoff-SWSI HUC:14050003-OCT-ReservoirStorage-SWSI HUC:14050003-OCT-DataComposite-SWSI

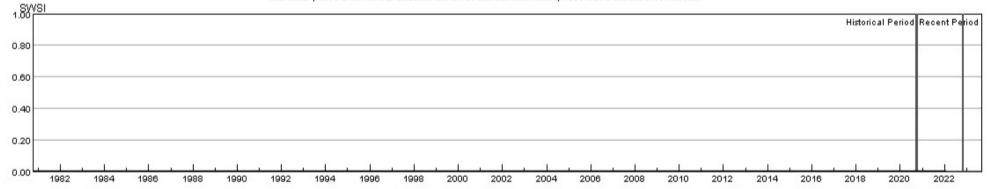
### HUC 14050005 (Upper White) Surface Water Supply - OCT





HUC:14050005-0CT-DataComposite
HUC:14050005-0CT-PrevMoStreamflow
HUC:14050005-0CT-ForecastedRunoff
HUC:14050005-0CT-ReservoirStorage

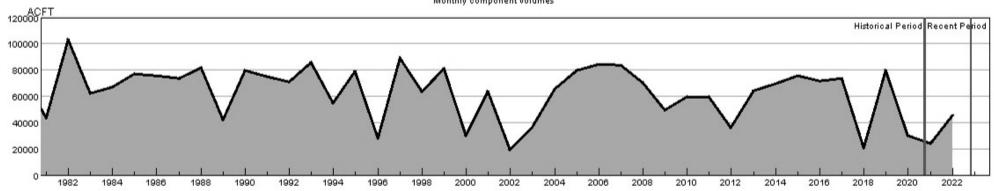
### HUC 14050005 (Upper White) SWSI Values - OCT Historical period SWSI values establish the SWSI distribution to lookup recent and current SWSI values.



HUC:14050005-OCT-PrevMoStreamflow-SWSI HUC:14050005-DCT-Forewastreamnow-SWS HUC:14050005-DCT-ForecastedRunoff-SWSI HUC:14050005-DCT-DataComposite-SWSI

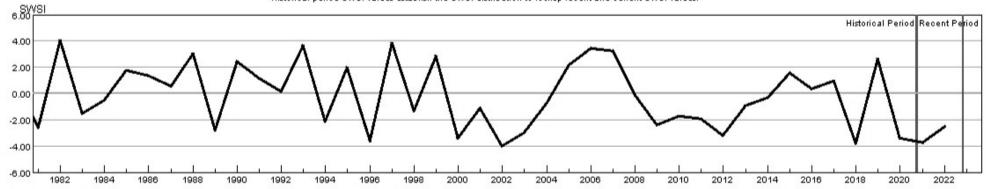
# HUC 14080101 (Upper San Juan) Surface Water Supply - OCT





HUC:14080101-0CT-DataComposite
HUC:14080101-0CT-PrevMoStreamflow
HUC:14080101-0CT-ForecastedRunoff
HUC:14080101-0CT-ReservoirStorage


### HUC 14080101 (Upper San Juan) SWSI Values - OCT Historical period SWSI values establish the SWSI distribution to lookup recent and current SWSI values.



HUC:14080101-OCT-PrevMoStreamflow-SWSI HUC:14080101-0CT-FreeWostream1006-5WS HUC:14080101-0CT-ForecastedRunoff-5WSI HUC:14080101-0CT-DataComposite-SWSI

## HUC 14080102 (Piedra) Surface Water Supply - OCT

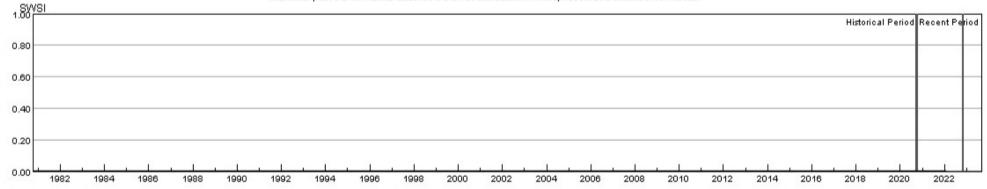




HUC:14080102-0CT-DataComposite HUC:14080102-0CT-PrevMoStreamflow HUC:14080102-0CT-ForecastedRunoff HUC:14080102-0CT-ReservoirStorage

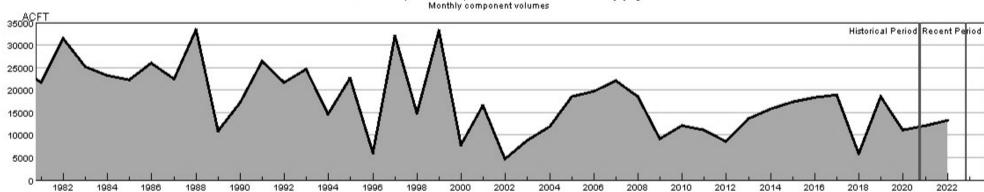
#### HUC 14080102 (Piedra) SWSI Values - OCT

Historical period SWSI values establish the SWSI distribution to lookup recent and current SWSI values.



HUC:14080102-0CT-PrevMoStreamflow-SWSI HUC:14080102-0CT-ForecastedRunoff-SWSI HUC:14080102-0CT-ReservoirStorage-SWSI ■HUC:14080102-OCT-DataComposite-SWSI

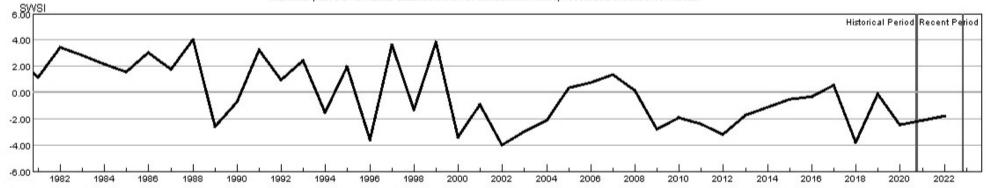
## HUC 14080104 (Animas) Surface Water Supply - OCT



HUC:14080104-0CT-DataComposite
HUC:14080104-0CT-PrevMoStreamflow
HUC:14080104-0CT-ForecastedRunoff
HUC:14080104-0CT-ReservoirStorage

#### HUC 14080104 (Animas) SWSI Values - OCT

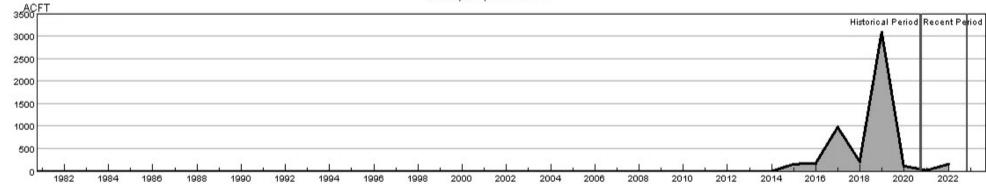
Historical period SWSI values establish the SWSI distribution to lookup recent and current SWSI values.



HUC:14080104-OCT-PrevMoStreamflowSWSI
 HUC:14080104-OCT-ForecastedRunoff-SWSI
 HUC:14080104-OCT-ReservoirStorage-SWSI
 HUC:14080104-OCT-DataComposite-SWSI

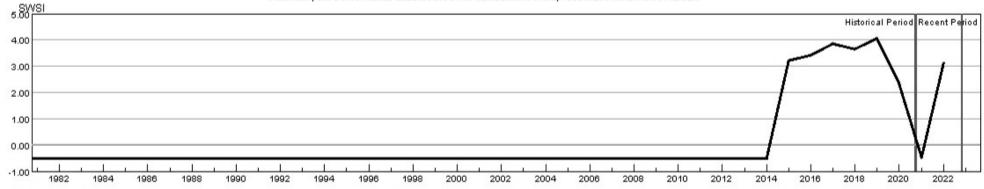
# HUC 14080105 (Middle San Juan) Surface Water Supply - OCT





HUC:14080105-0CT-DataComposite
HUC:14080105-0CT-PrevMoStreamflow
HUC:14080105-0CT-ForecastedRunoff
HUC:14080105-0CT-ReservoirStorage

### HUC 14080105 (Middle San Juan) SWSI Values - OCT Historical period SWSI values establish the SWSI distribution to lookup recent and current SWSI values.



HUC:14080105-OCT-PrevMoStreamflow-SWSI HUC:14080105-OCT-Forevalostreamnow-SWS HUC:14080105-OCT-ForevastedRunoff-SWSI HUC:14080105-OCT-DataComposite-SWSI