Colorado Climate Center – WATF Climate Update

Peter Goble, Service Climatologist
Water Availability Task Force
November 20th, 2020



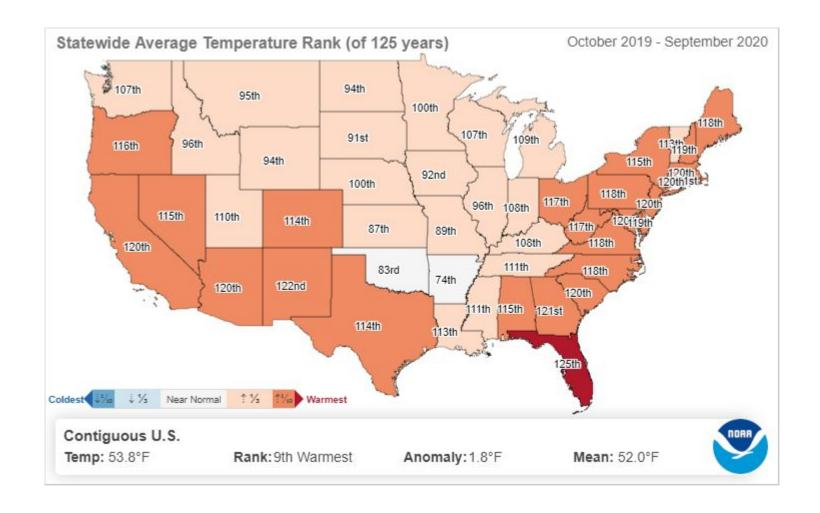




2020 Water Year To Date

temperature, precipitation, standardized precipitation index





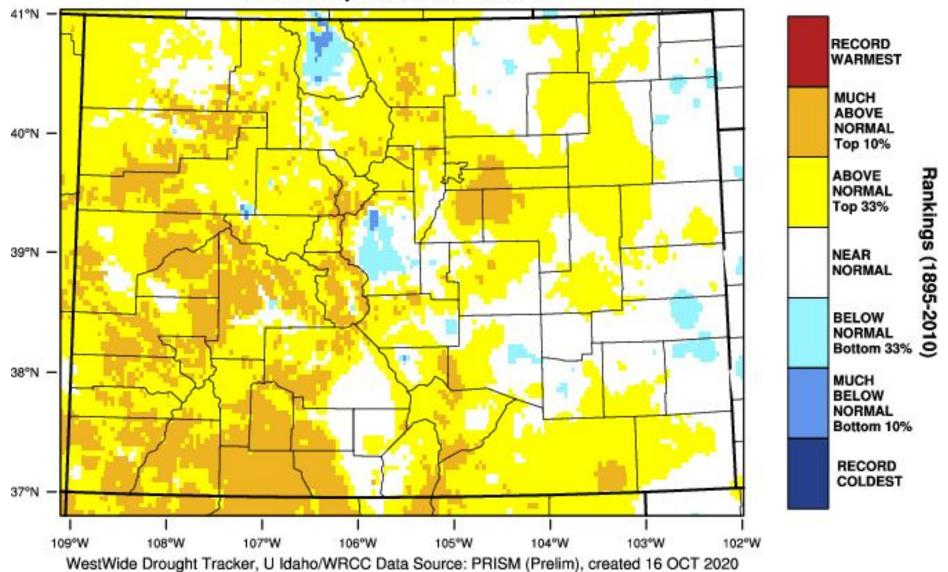
WY 2020 was the 12th warmest on record

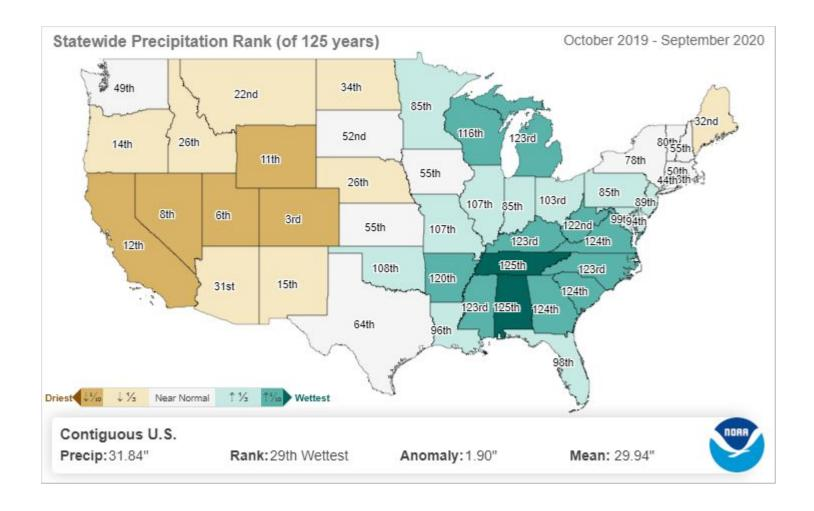
Warm temperature anomalies took place during the summer more so than winter

The water year started cold, but ended with near record warmth

Colorado - Mean Temperature

October-September 2020 Percentile





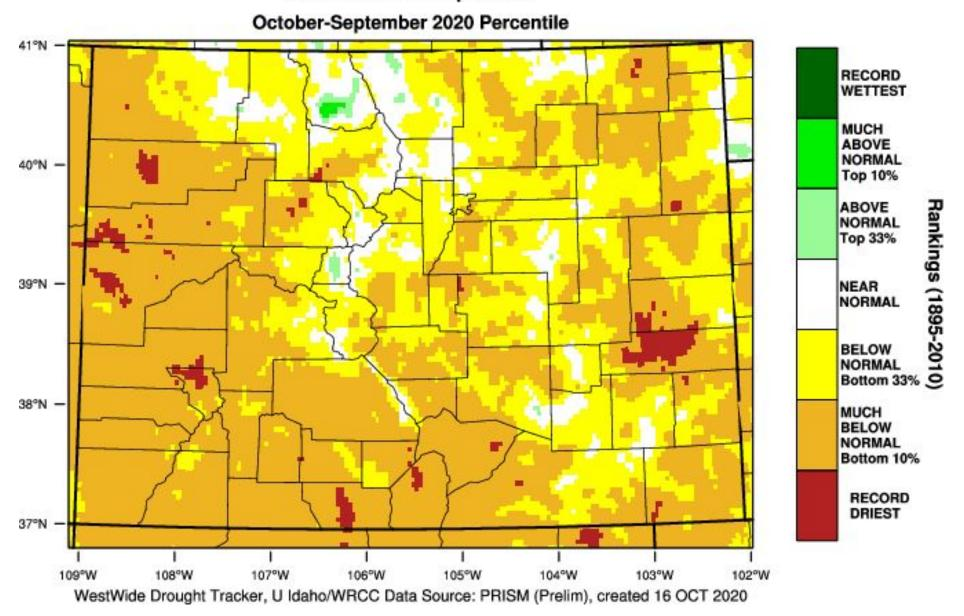
WY 2020 was the third driest on record

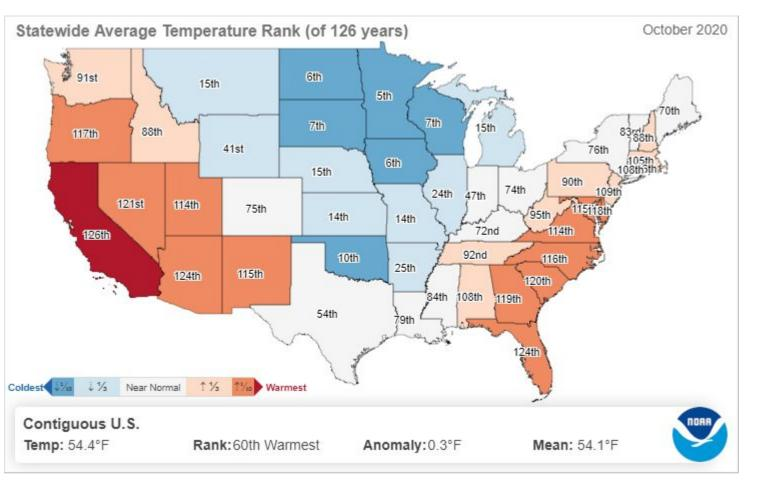
The last year this dry or drier was 2018

2002 was the driest year on record

Conditions late in the water year cemented widespread agricultural and ecological drought

Colorado - Precipitation





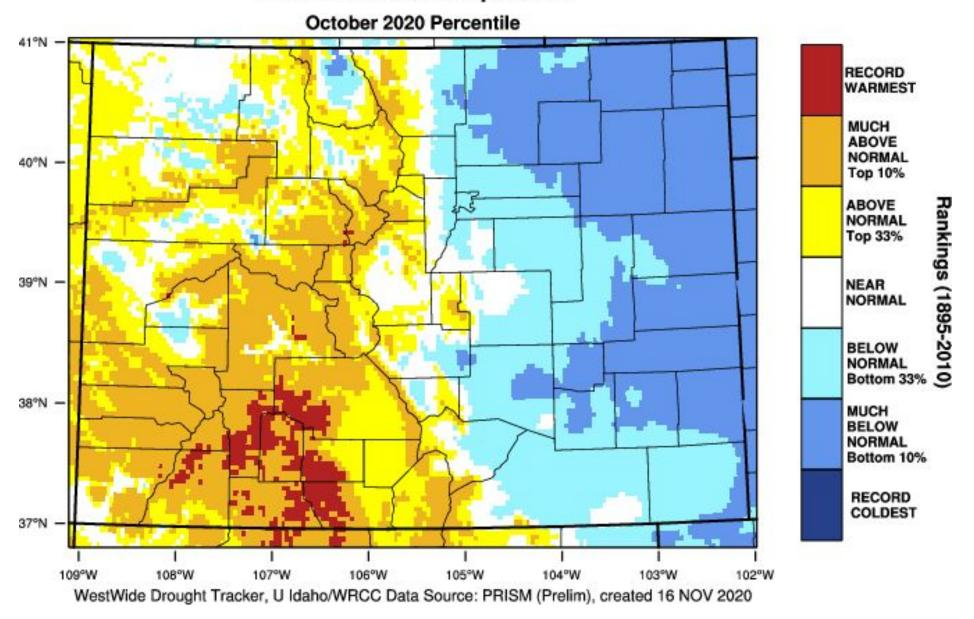
October temperatures were above normal for most of the month, but a strong cold snap hit just before Halloween

This is similar to what happened last year

Month	T Rank (of 126 years)	Above, below, or near avg?
Oct	52 nd warmest	Near normal
Nov		
Dec		
Jan		
Feb		
Mar		
Apr		
May		
Jun		
Jul		
Aug		
Sep		

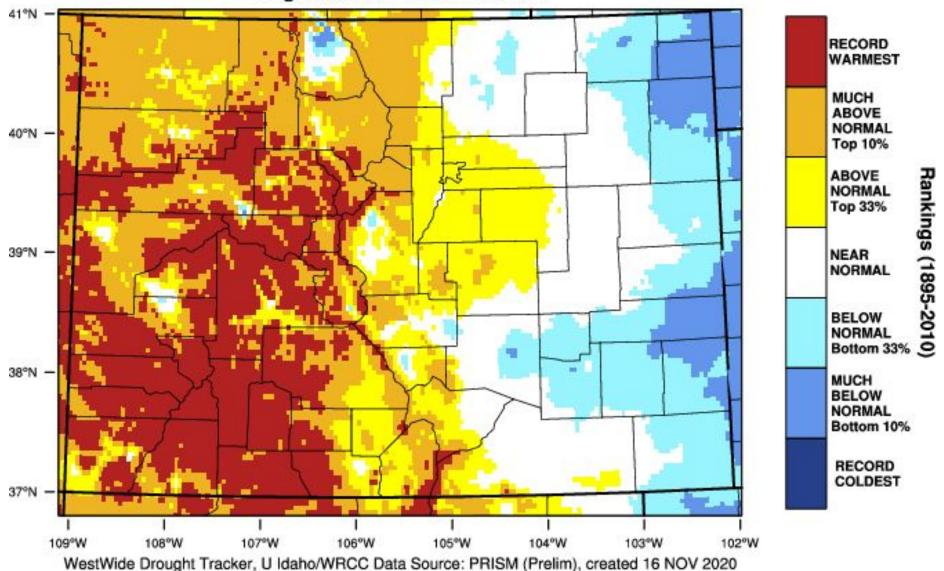


Colorado - Mean Temperature



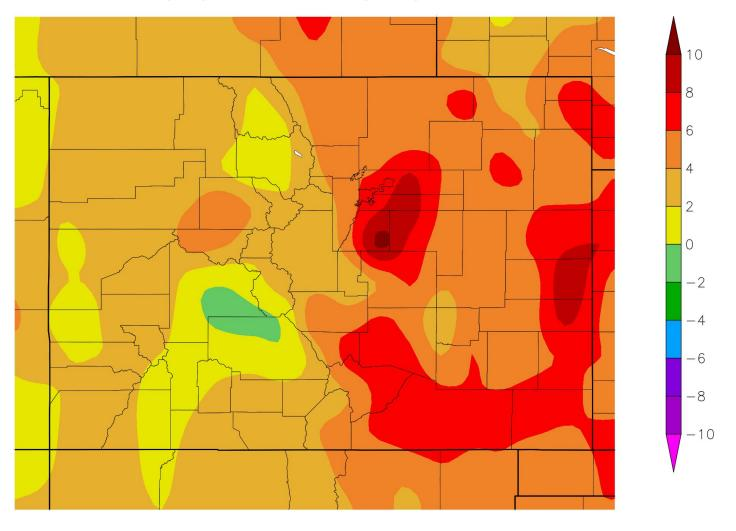
Colorado - Mean Temperature

August-October 2020 Percentile





Departure from Normal Temperature (F) 11/1/2020 - 11/18/2020



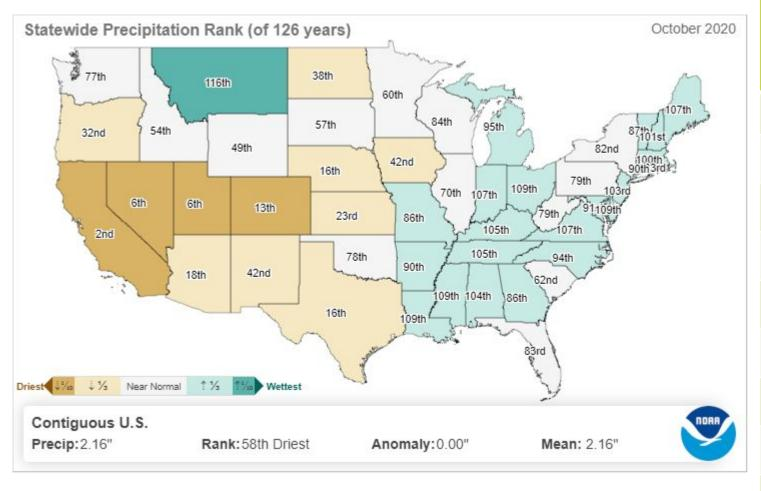
November is off to a warm start in eastern Colorado

This is likely to continue

Generated 11/19/2020 at HPRCC using provisional data.

NOAA Regional Climate Centers



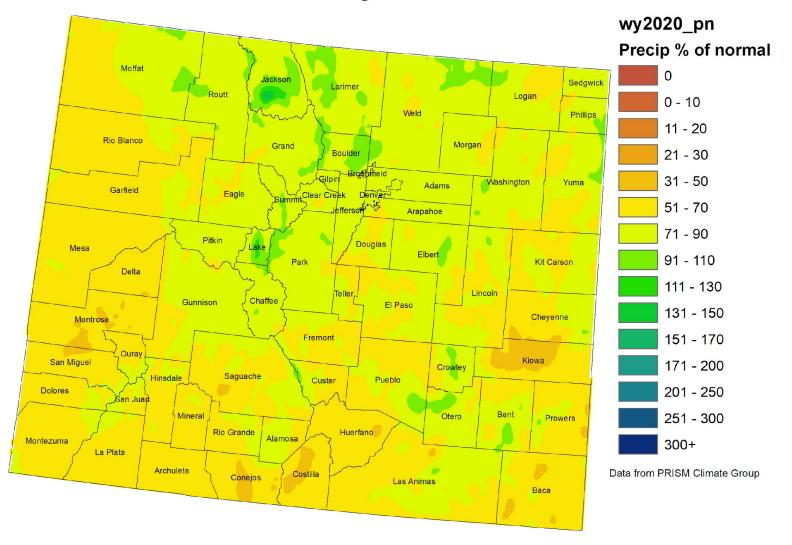


Rough start to the water year from a moisture standpoint

Month	P Rank (of 126 years)	Above, below, or near avg?
Oct	13 th driest	below
Nov		
Dec		
Jan		
Feb		
Mar		
Apr		
May		
Jun		
Jul		
Aug		
Sep		



Colorado Water Year 2020 Precipitation as a Percentage of Normal

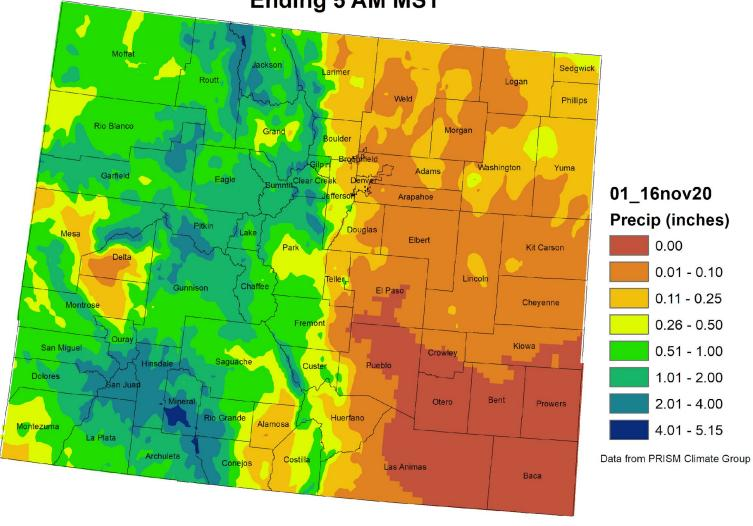


Colorado has leaned dry to start the water year, though anomalies are not as extreme as August

Very few areas starting above average

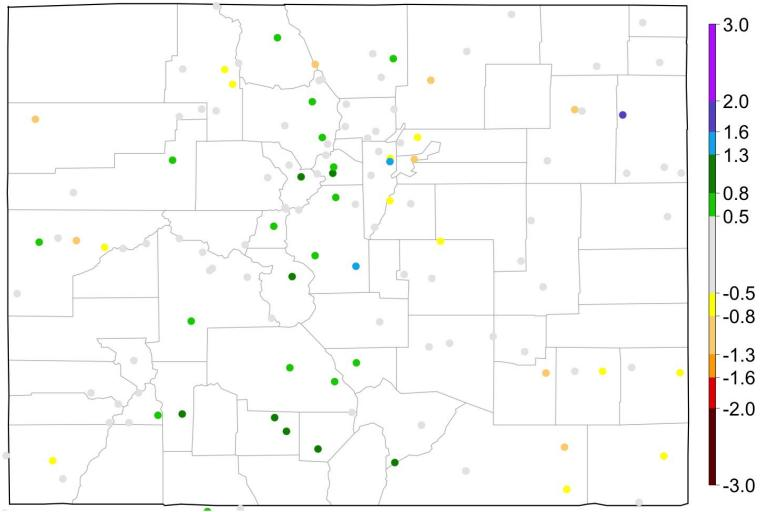


Colorado Month to Date Precipitation 1 - 16 November 2020 Ending 5 AM MST



November has given the mountains several decent storms, leading to an average start to the snow year

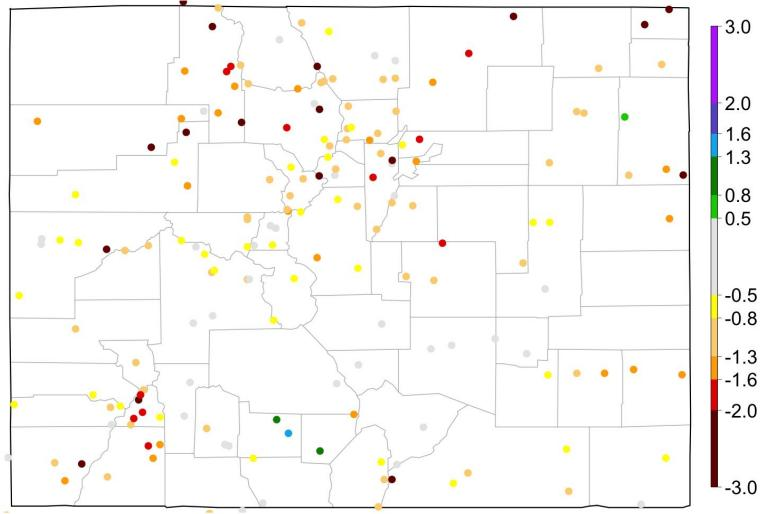
30-day SPI: 2020/10/18 - 2020/11/16



Data from High Plains Regional Climate Center and ACIS



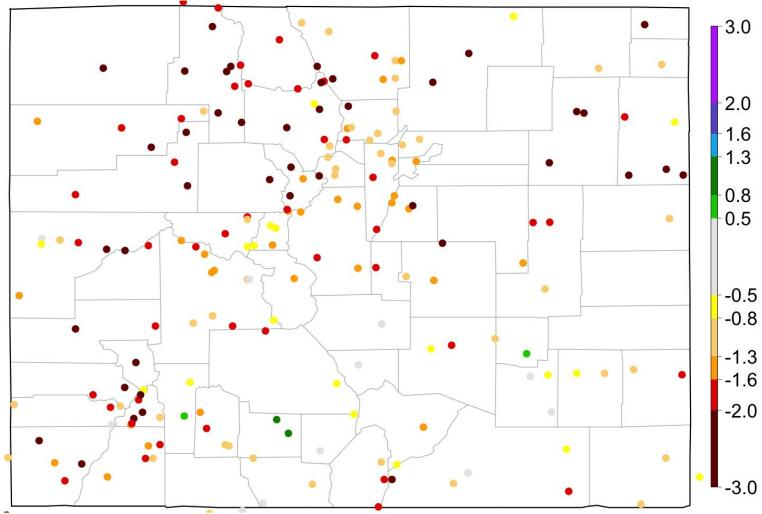
90-day SPI: 2020/08/19 - 2020/11/16



Data from High Plains Regional Climate Center and ACIS



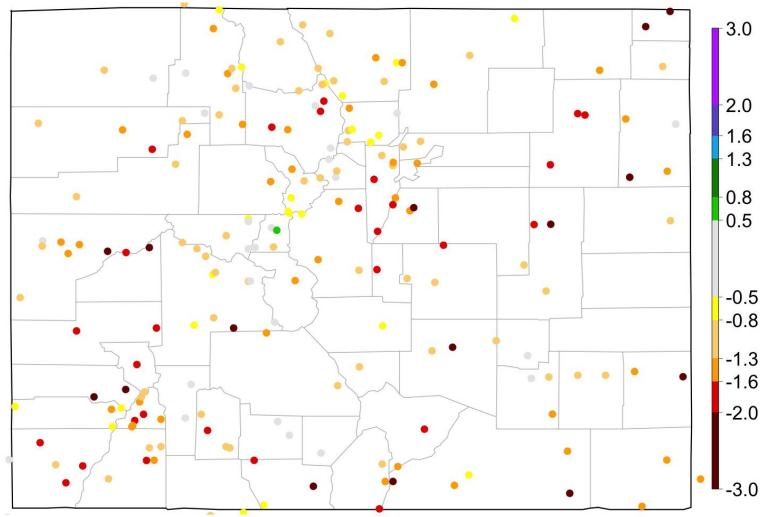
6-month SPI: 2020/05/17 - 2020/11/16



Data from High Plains Regional Climate Center and ACIS



12-month SPI: 2019/11/17 - 2020/11/16



Our state hasn't caught a big break since spring 2019.

Data from High Plains Regional Climate Center and ACIS







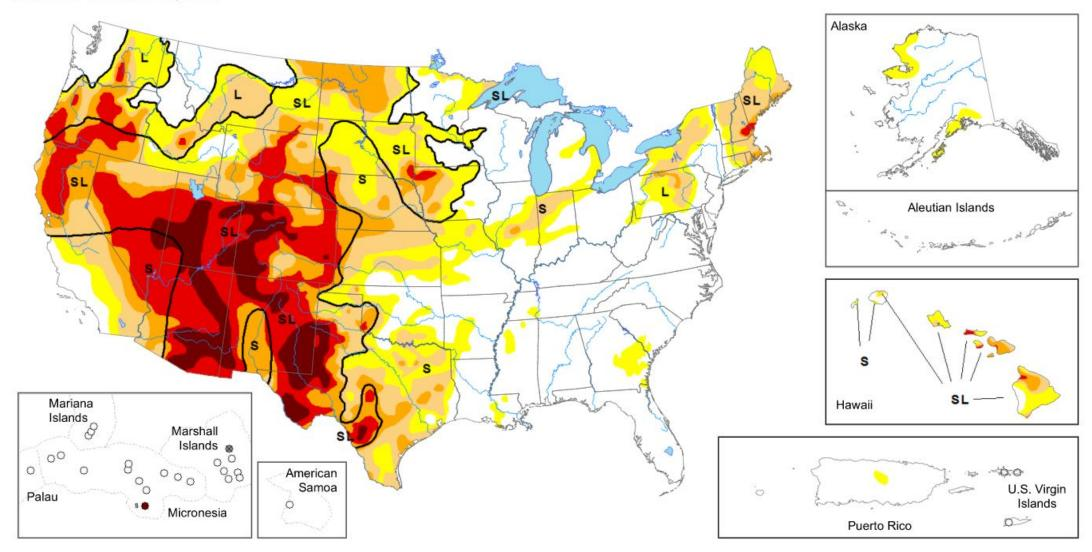
Drought

National Drought
Colorado Drought
Flash Drought?

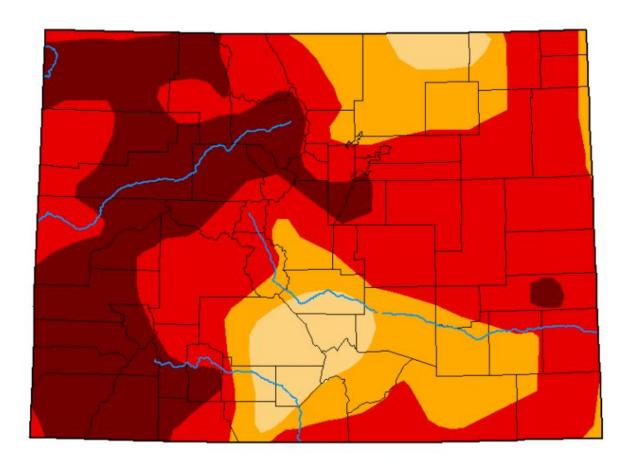


Map released: November 19, 2020

Data valid: November 17, 2020



Colorado



Map released: Thurs. November 19, 2020

Data valid: November 17, 2020 at 7 a.m. EST

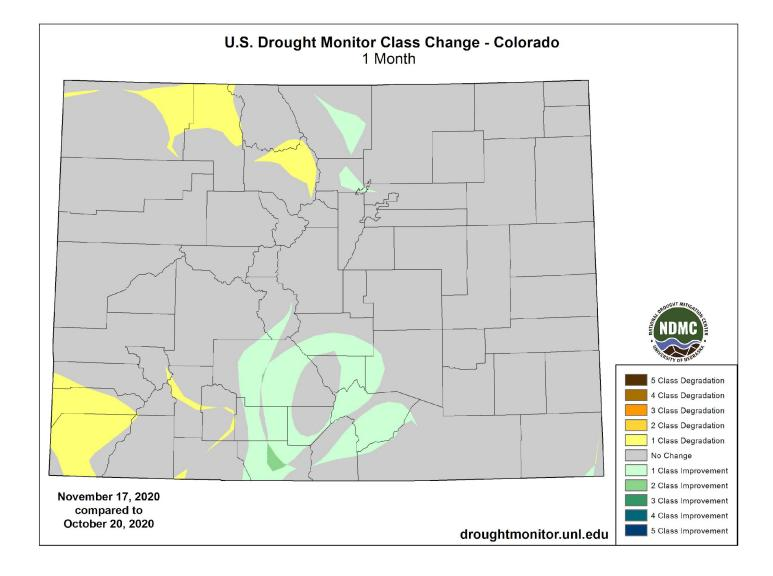
Intensity:

- None
- **D0** (Abnormally Dry)
- D1 (Moderate Drought)
- D2 (Severe Drought)
- D3 (Extreme Drought)
- D4 (Exceptional Drought)
- No Data

Author(s):

Richard Tinker, NOAA/NWS/NCEP/CPC

The Drought Monitor focuses on broad-scale conditions. Local conditions may vary. See accompanying **text summary** for forecast statements.

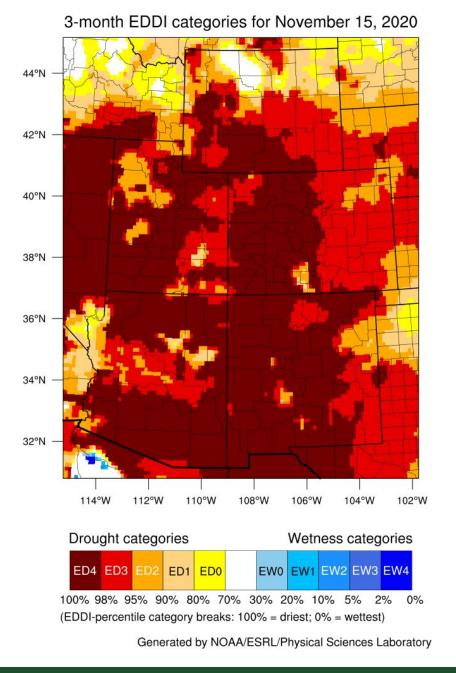


Improvements in San Luis Valley

Degredations in W CO

Steadily bad most places



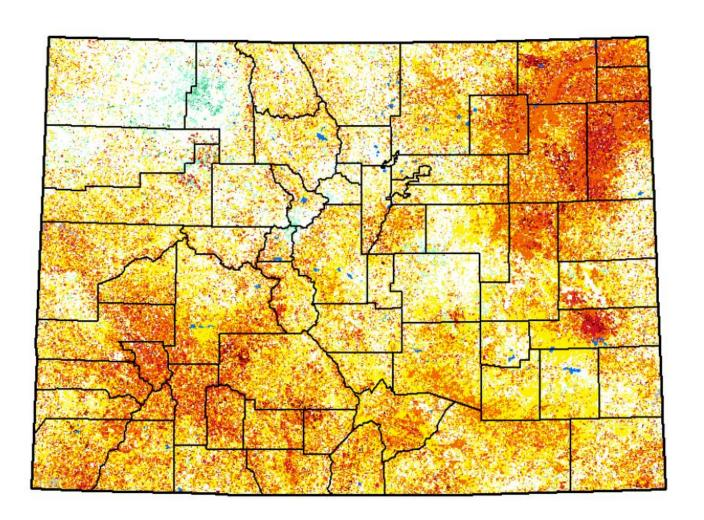


Highest fall evaporative demand across much of the west

These numbers are August-heavy

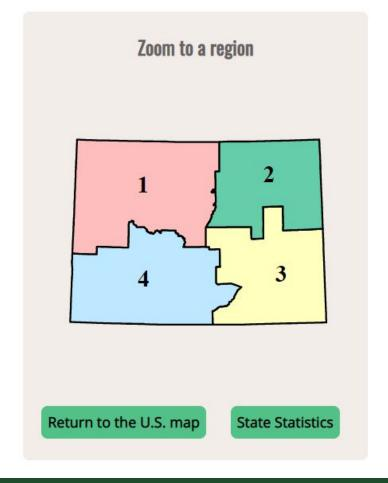
Wind has been a factor

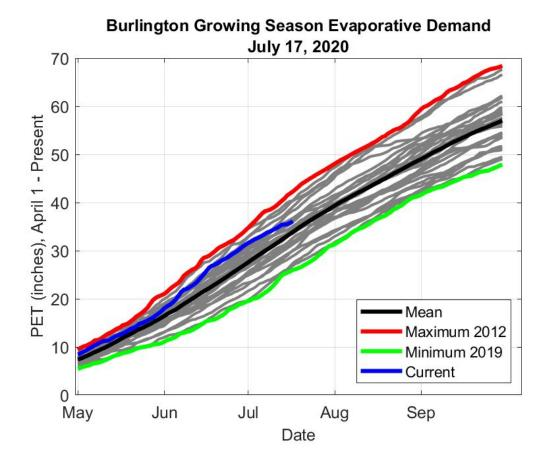
This played a role in the fire situation

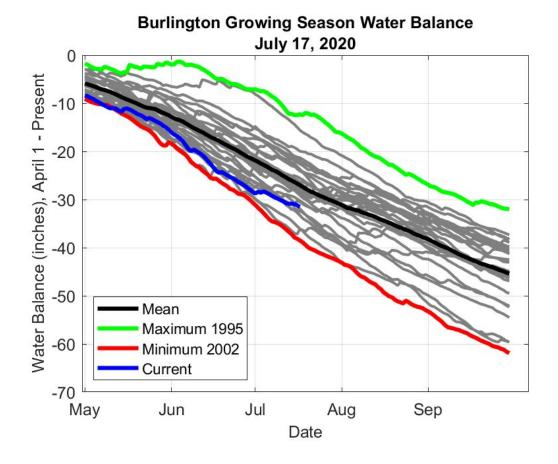


Vegetation Condition



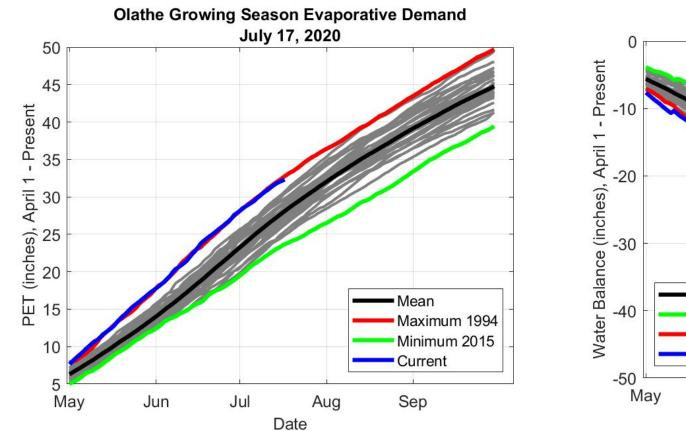


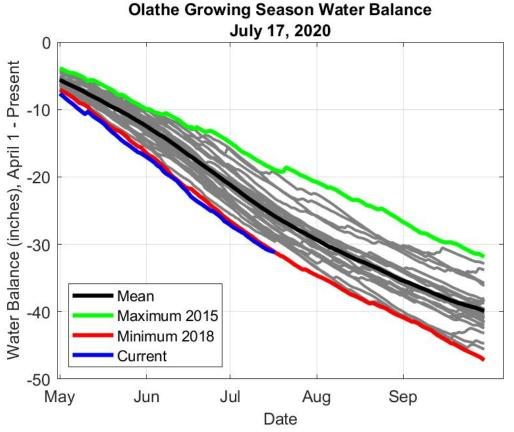




http://climate.colostate.edu/~drought/et.php



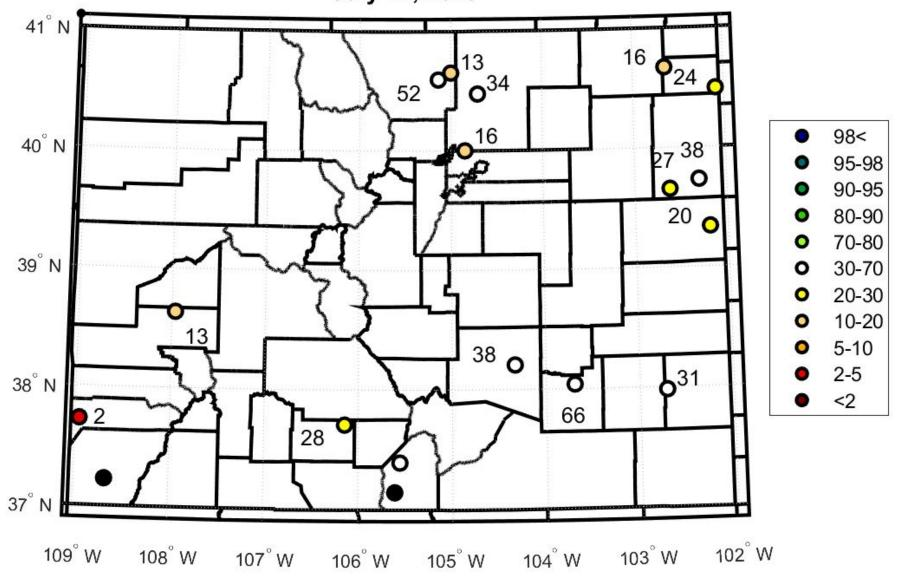




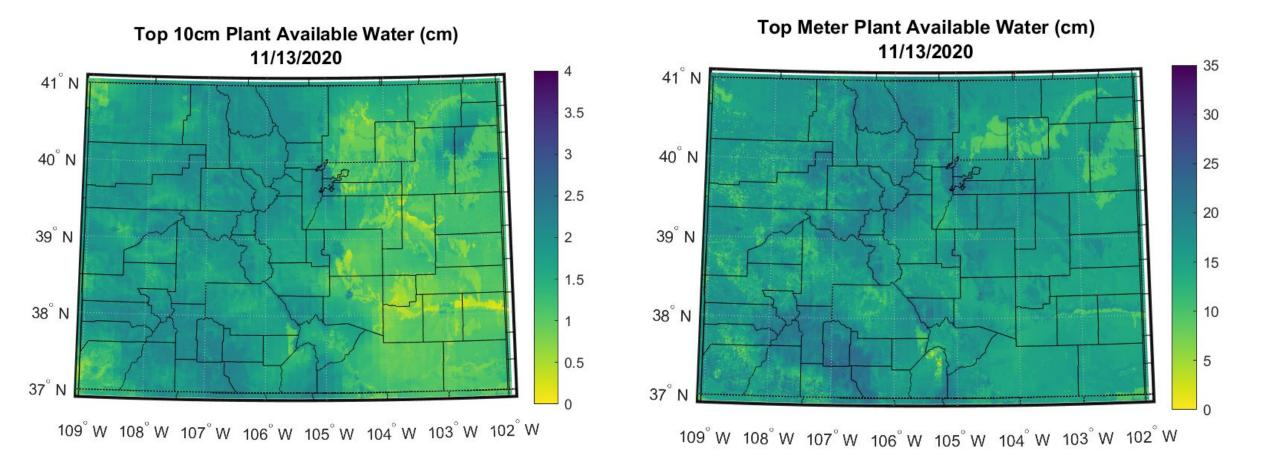
http://climate.colostate.edu/~drought/et.php



Growing Season Water Balance (P/PET) Percentiles July 17, 2020



Water balance (P/PET) from CoAgMET stations shows substantial recovery in the Arkansas River Valley, particularly at Rocky Ford



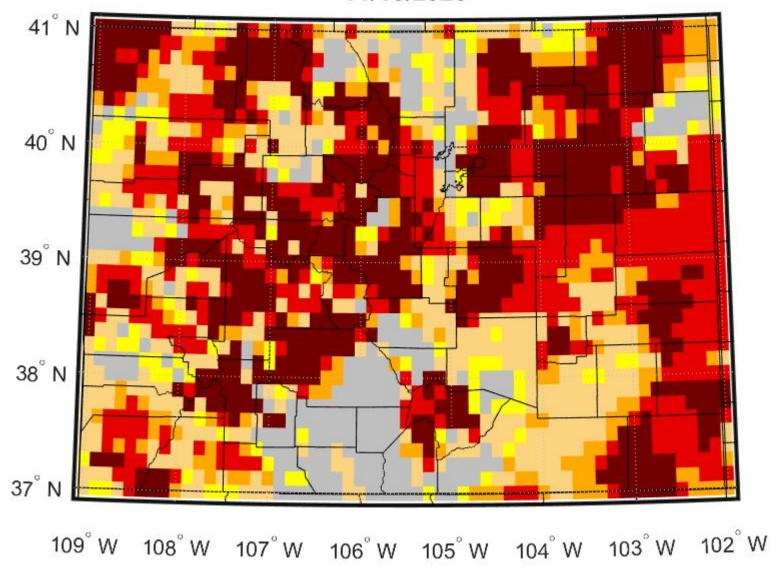
Soil moisture has actually improved recently save for the Arkansas basin



But it's still awfully low. This will have consequences on the runoff season come springtime

Dark red = drier than 2002, 2012, 2018

Top Meter Soil Moisture Drought Category 11/13/2020





Fires

- Cameron Peak (209ka), East Troublesome (194ka), and Pine Gulch (139ka) Fires are now the three largest wildfires in state history (in that order)
- 2020 is now Colorado's largest fire season on record
- Such rapid and intense expansion of fires in October is completely unprecedented. The East Troublesome fire's 193,812 acre footprint was burned completely in October
- Is this the new normal? Not every year will suck like 2020, but in a warmer climate dry years hurt more



Credti: Estes Park Inc





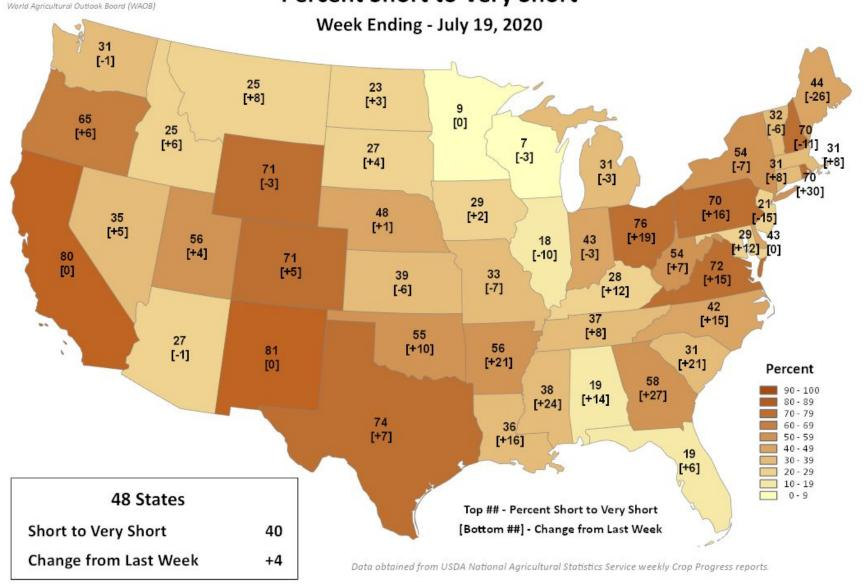


USDA Office of the Chief Economist (OCE)

This product was prepared by the

Topsoil Moisture

Percent Short to Very Short







Outlook

Next 7 days

CPC Outlooks

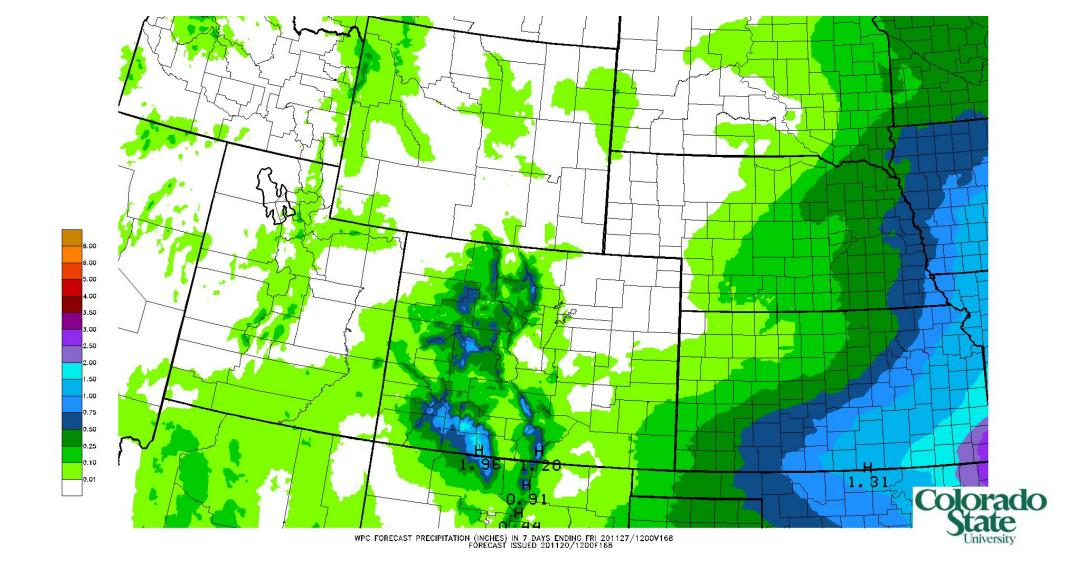
ENSO Information

Precipitation Projections



NOAA 7-day precip forecast

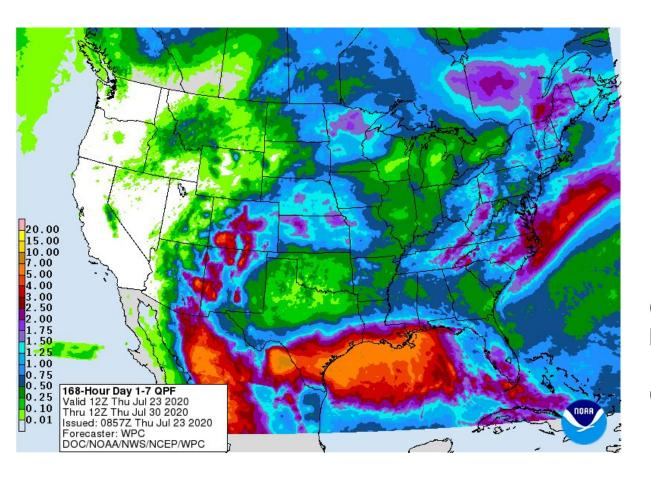
Another sparse QPF. We would like to see our high terrain averaging 0.75-1.00"/w eek

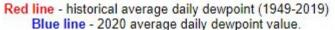


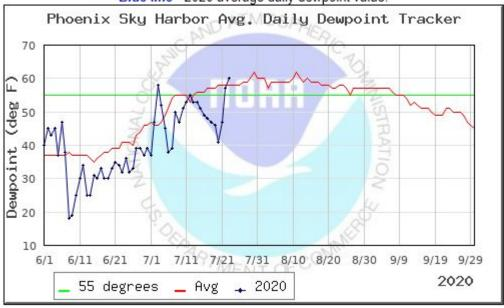
http://schumacher.atmos.colostate.edu/weather/real_time/hpc_qpf_168h_imw/hpc_qpf_168h_imw.gif



Monsoon





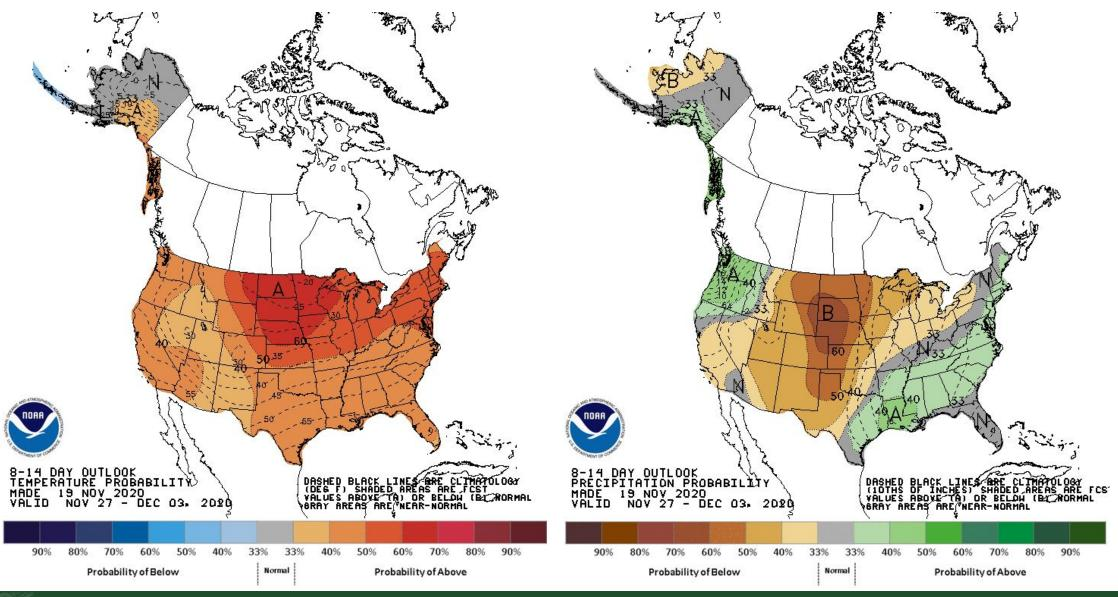


Clearly some monsoonal precipitation patterns beginning to take shape

Clear monsoonal pattern this week

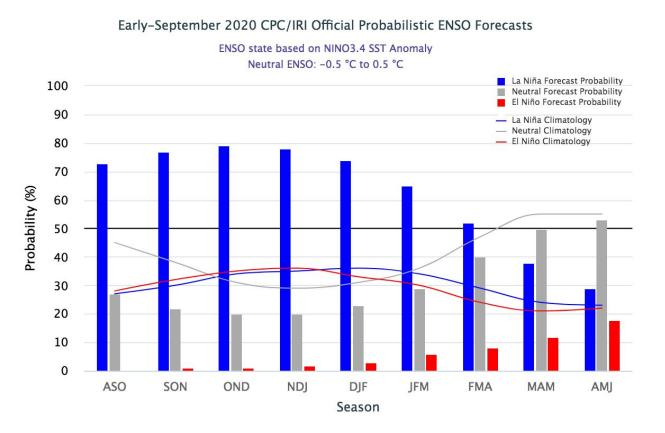


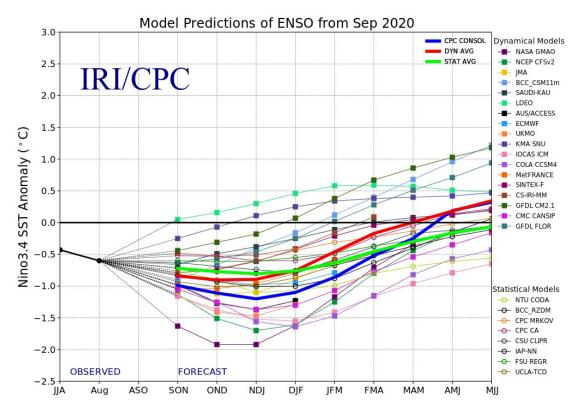
8-14 day outlook





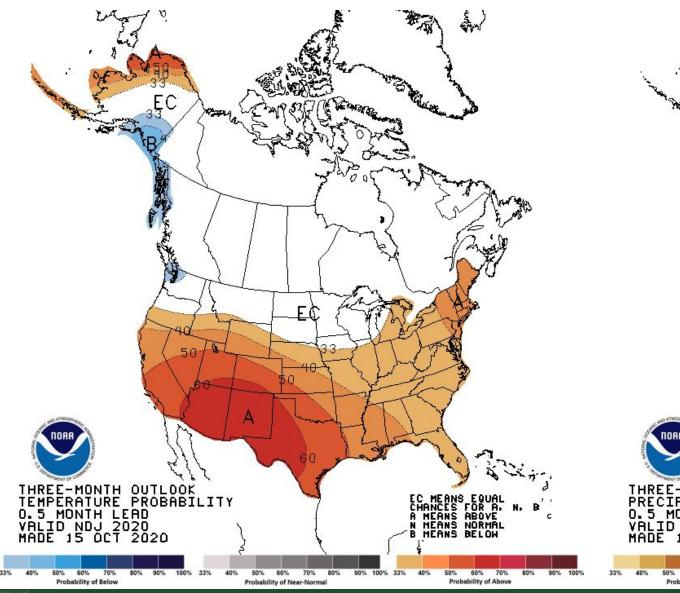
What's the ENSO forecast?

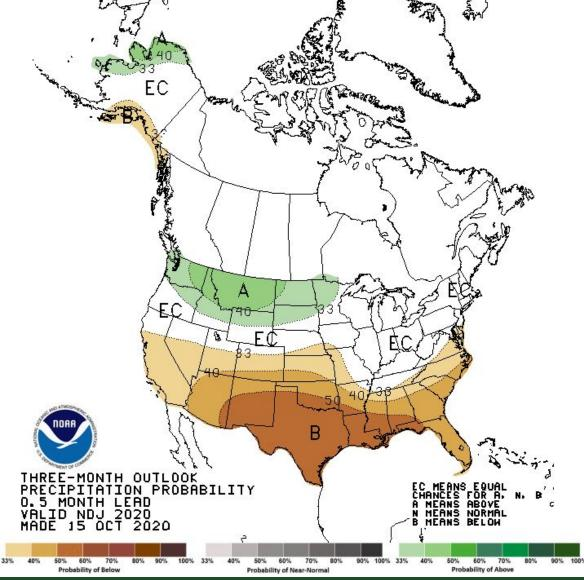




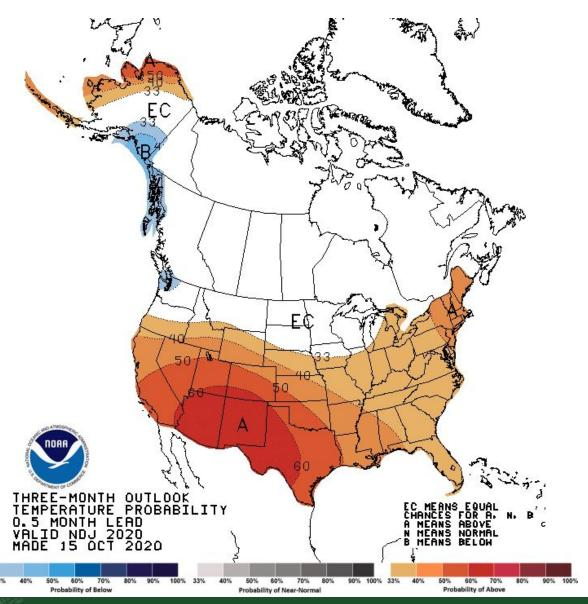
La Niña conditions are likely to last through the winter. It may well fall apart in the spring. That is actually a good combination for Colorado.











Moderate La Niña in play. May strengthen further

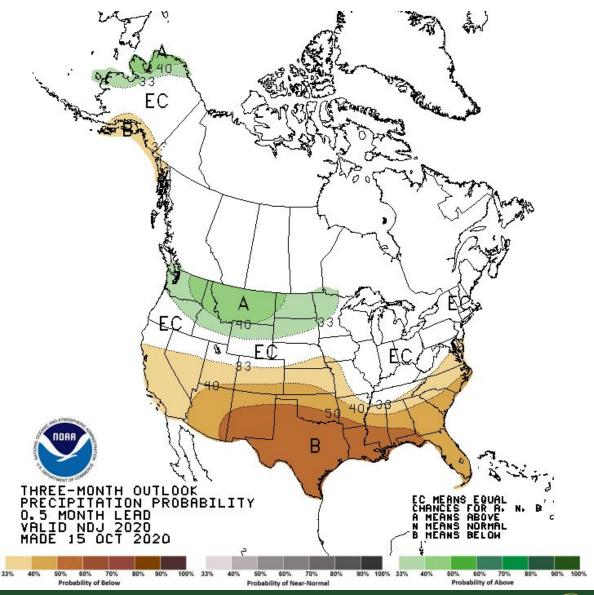
Temperature trends heavily factor into all seasonal guidance



La Niña generally means more moisture to the north, less to the south

La Niña actually leads to snowier winters in the northern Rockies. Tilt towards below normal precip oversimplifies topographic impacts

Expect snow in the northern Rockies and wind in the Ark Valley





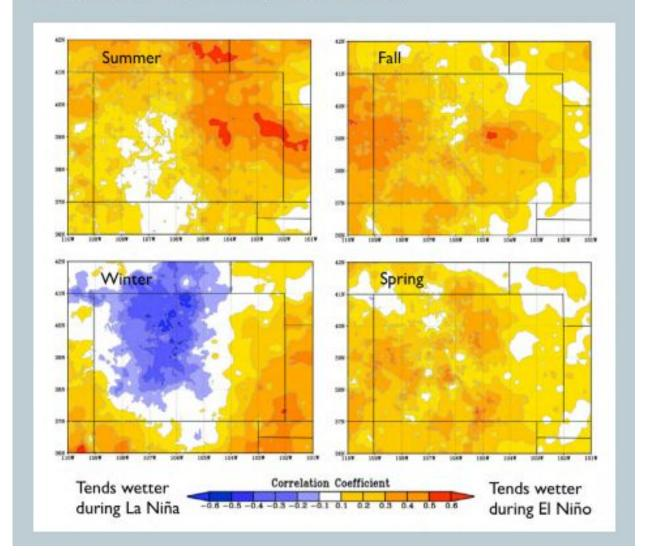
La Niña generally means more moisture to the north, less to the south

La Niña actually leads to snowier winters in the northern Rockies. Tilt towards below normal precip oversimplifies topographic impacts

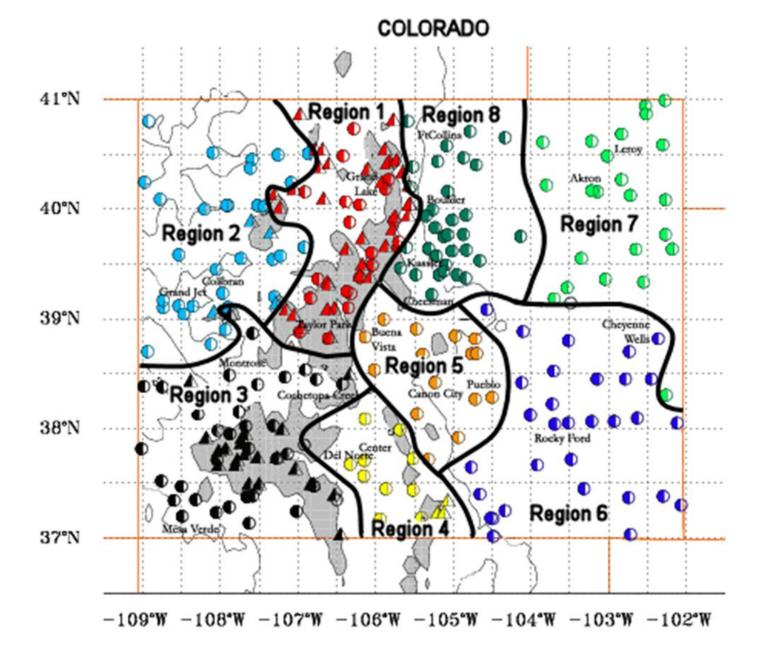
Expect snow in the northern Rockies and wind in the Ark Valley

Lukas et al. 2014

FIGURE 2-4. Correlations between seasonal precipitation for Colorado and Multivariate ENSO Index (MEI), 1956–2005

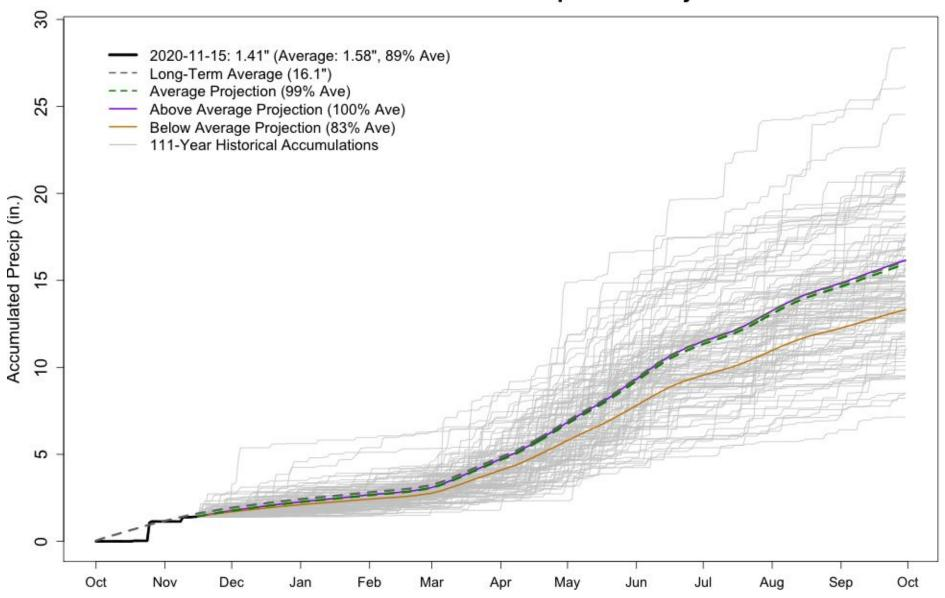






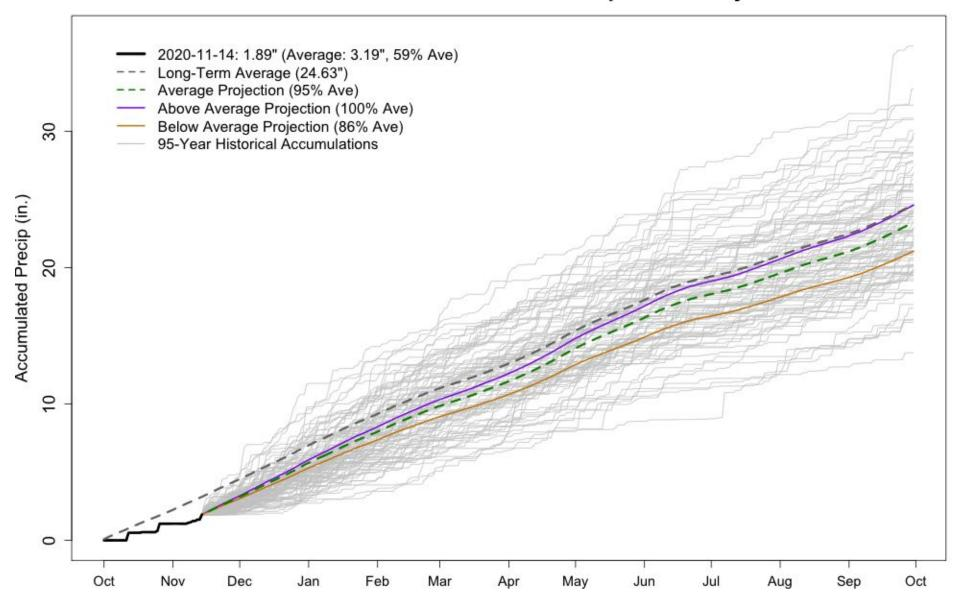
Precipitation Projections by Climate Region (credit: Klaus Wolter NOAA)

FORT COLLINS WY2021 Precipitation Projections



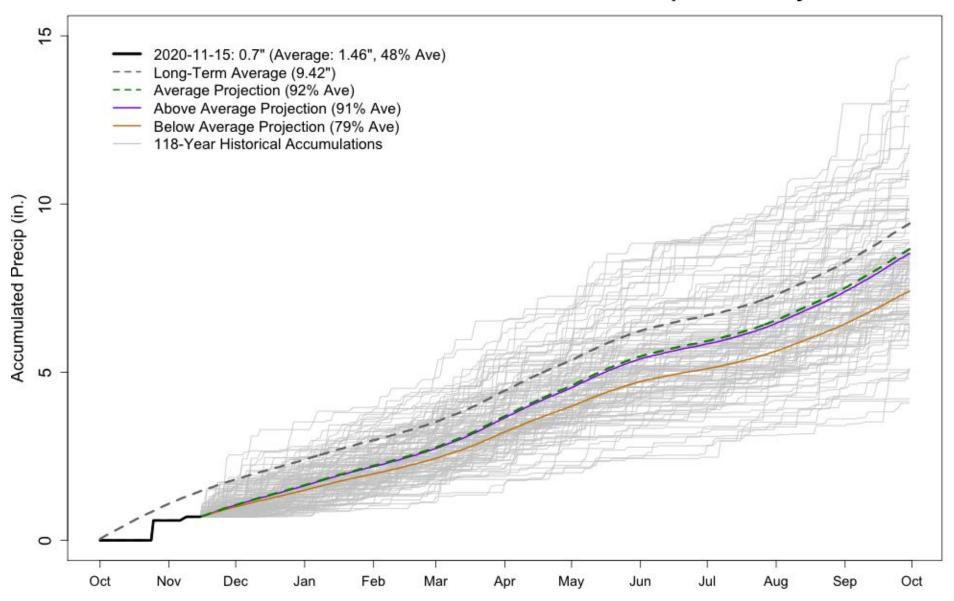


STEAMBOAT SPRINGS WY2021 Precipitation Projections



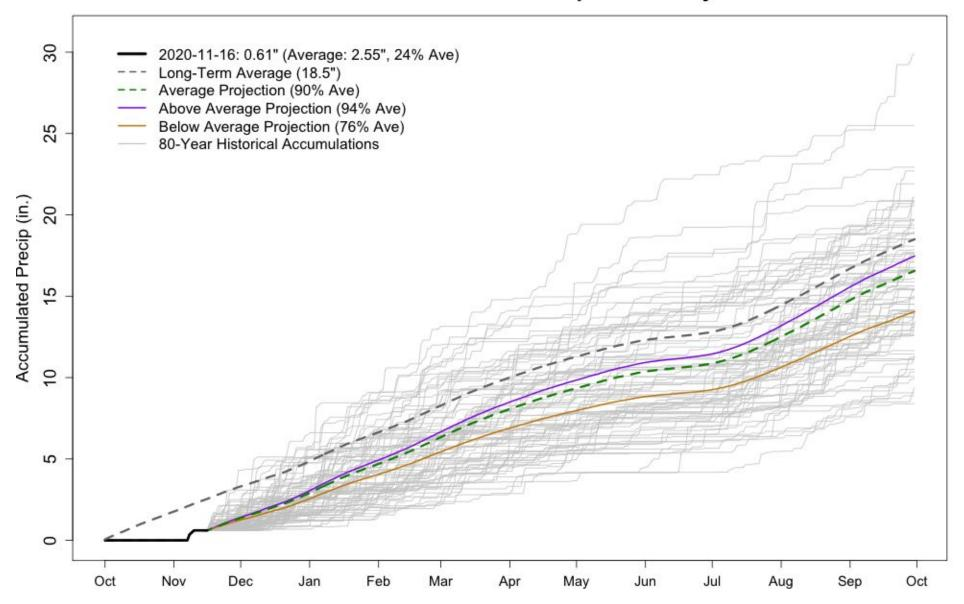


GRAND JUNCTION WALKER FIELD WY2021 Precipitation Projections



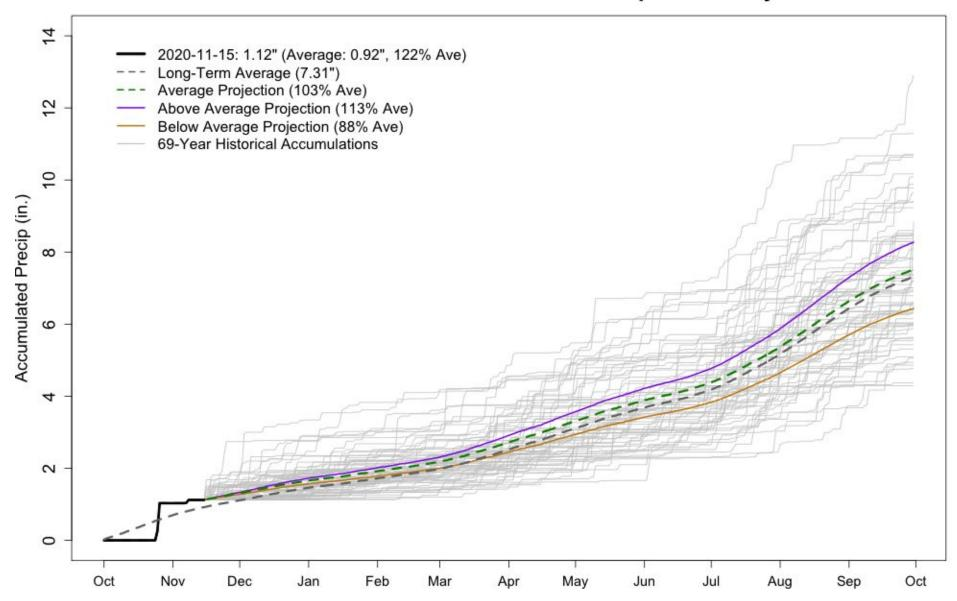


MESA VERDE NP WY2021 Precipitation Projections

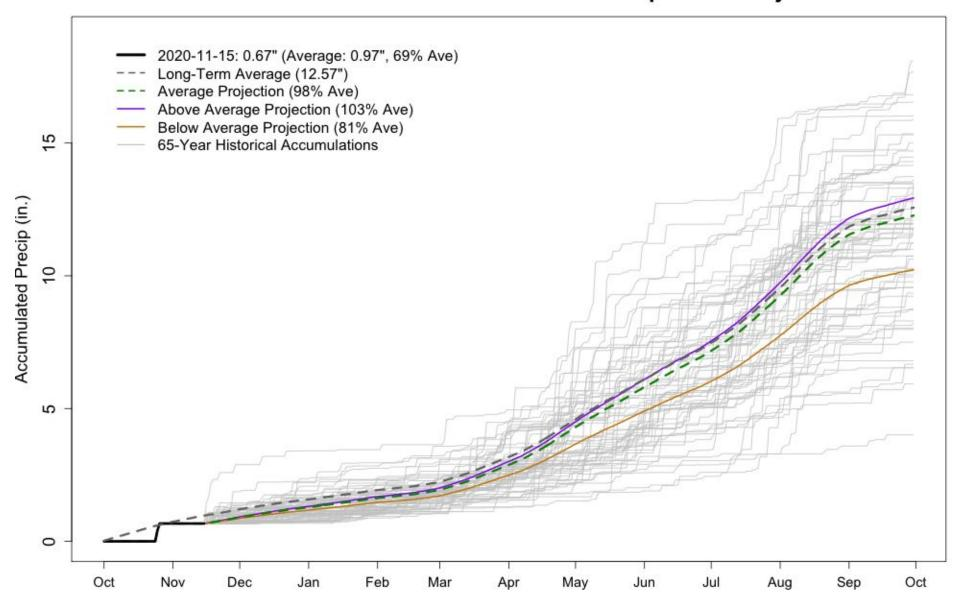




ALAMOSA-BERGMAN FIELD WY2021 Precipitation Projections

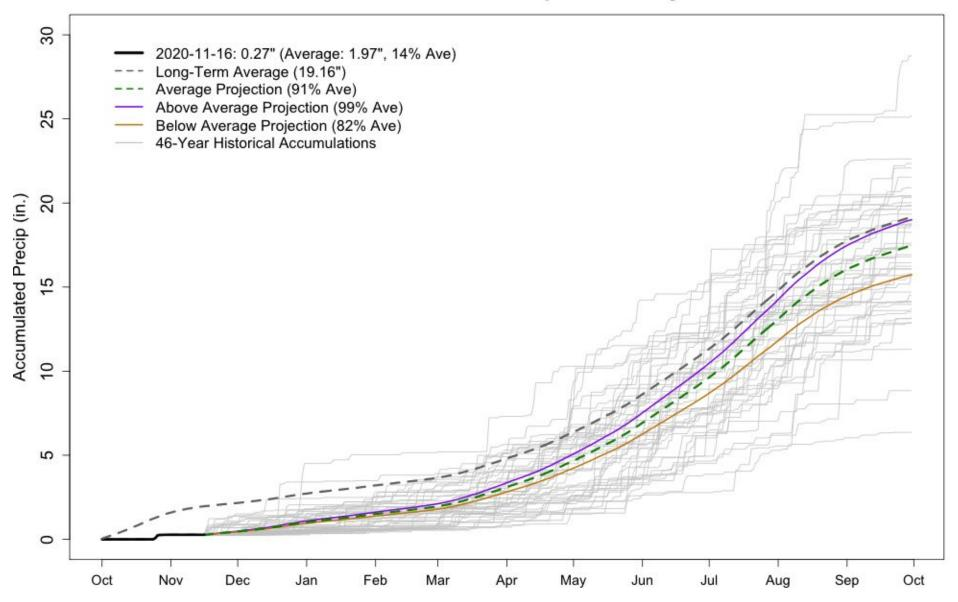


PUEBLO MEMORIAL AIRPORT WY2021 Precipitation Projections



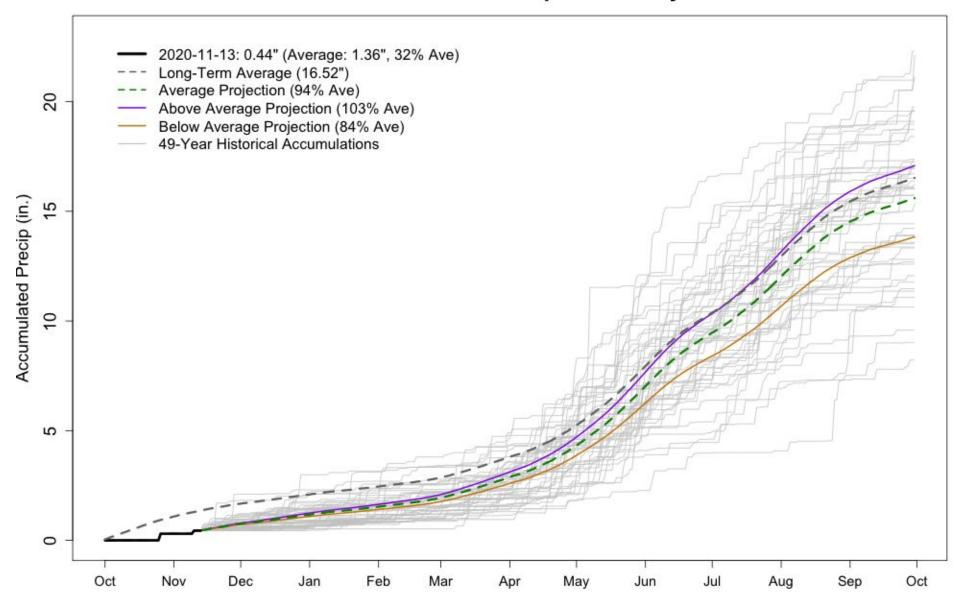


WALSH 1 W WY2021 Precipitation Projections



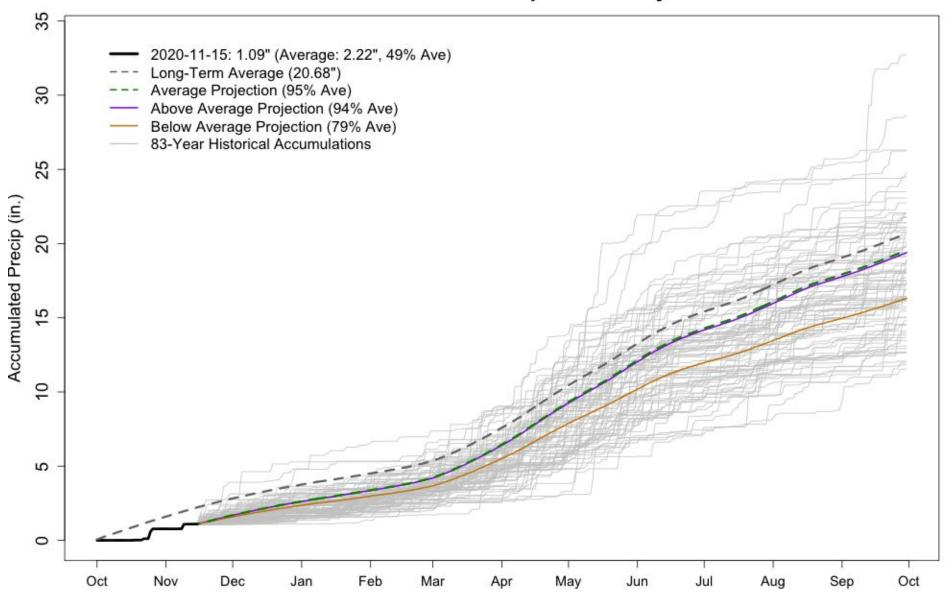


AKRON 4 E WY2021 Precipitation Projections





BOULDER WY2021 Precipitation Projections





Summary points

- WY 2020 is one we would like to forget (12th warmest and 3rd driest)
- The start of WY 2021 has been unsettling. We had a huge fire month in October, not typically part of high fire season for Colorado.
- The cool down at the end of October has brought back blue skies along the Front Range as fire growth have been brought back under control
- November to date hasn't been especially atypical. It has leaned a bit dry and warm with a few decent snows to start the mountain snowpack season
- The next several weeks are likely to lean warm and dry. No major breaks in the forecast. Expect snowpack numbers to fall a bit behind
- Weak La Niña is likely this winter. Expect warmer and dry conditions to be more likely to the south and more normal conditions to the north. Don't expect any widespread bailouts. Winners: NW CO. Losers: SE CO
- Above normal moisture is needed to put us on track next spring



To view this and other presentations: http://climate.colostate.edu/ccc_archive.html

Peter.Goble@colostate.edu

Thank you!



