

# Climate Update



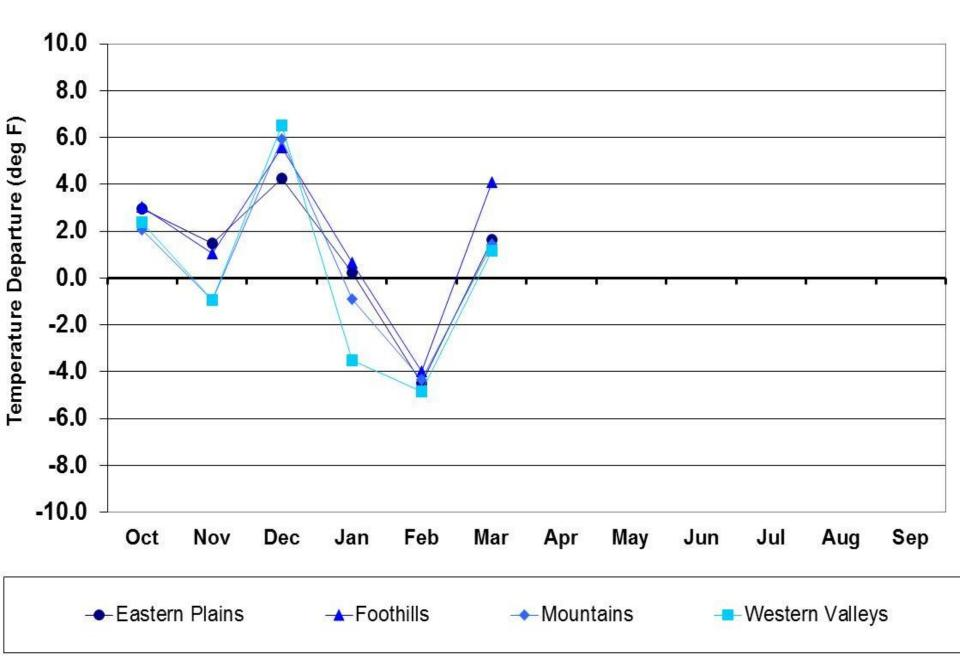
### Becky Smith Colorado Climate Center

Atmospheric Science Department Colorado State University

> Presented to Water Availability Task Force April 14<sup>th</sup>, 2011 Denver, CO

> > Prepared by Wendy Ryan

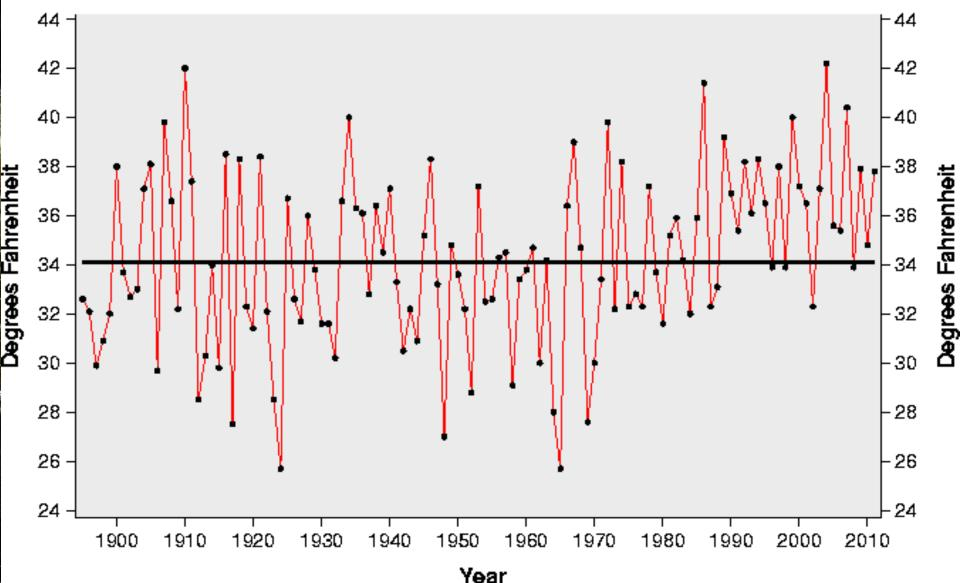
### Water Year 2011 Temperature Departures



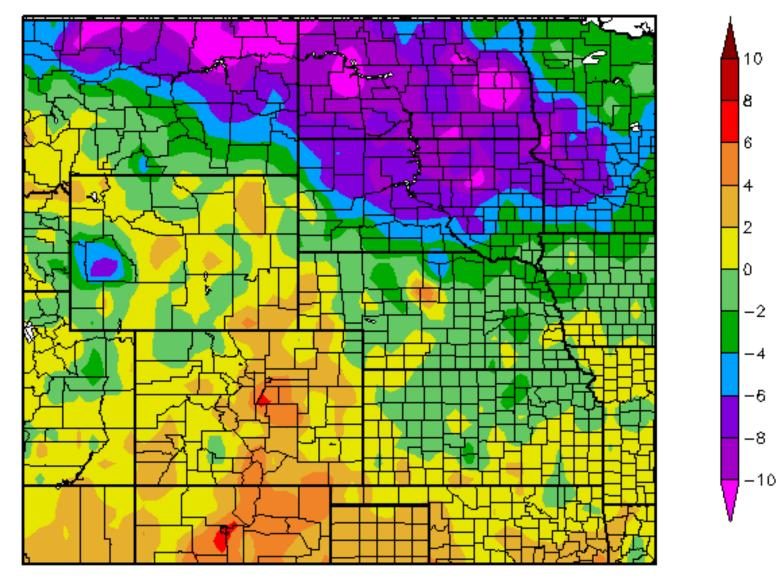
### March Average Temperature History for Colorado (NCDC)

Actual Temperature Average Temperature

37.8 Degrees ranks 96<sup>th</sup> coolest for the period (1895-2011)

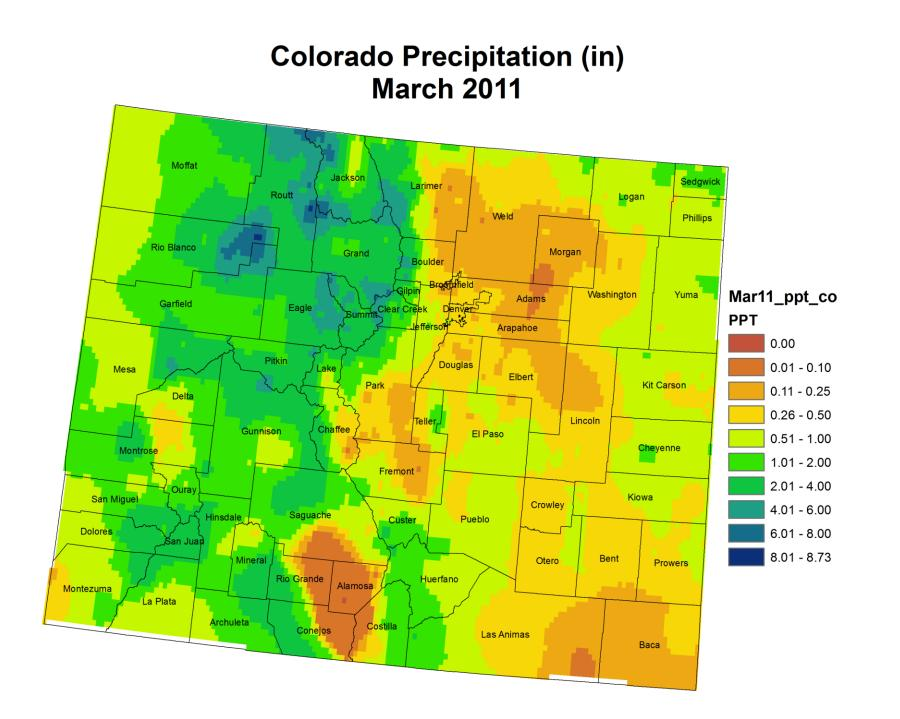


Departure from Normal Temperature (F) 3/1/2011 - 3/31/2011

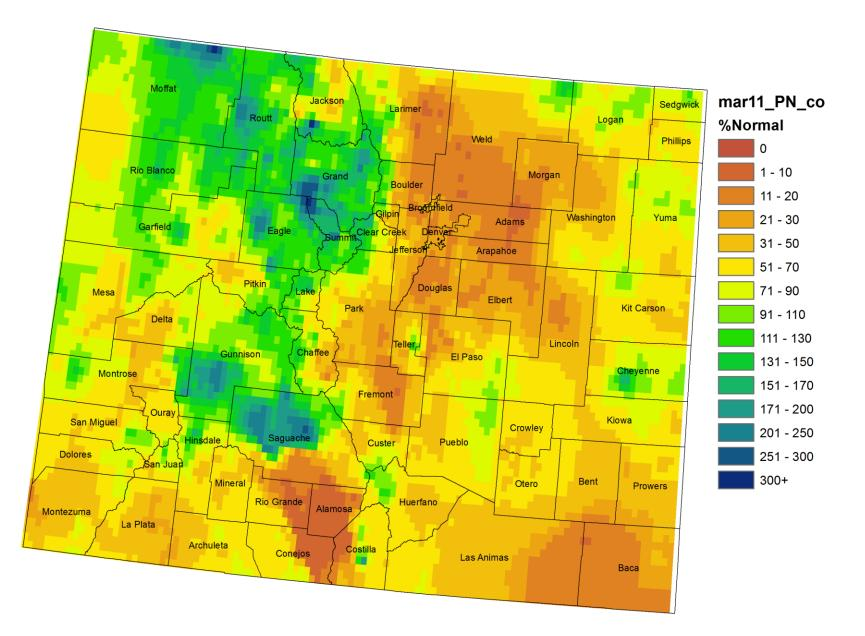


Generated 4/5/2011 at HPRCC using provisional data.

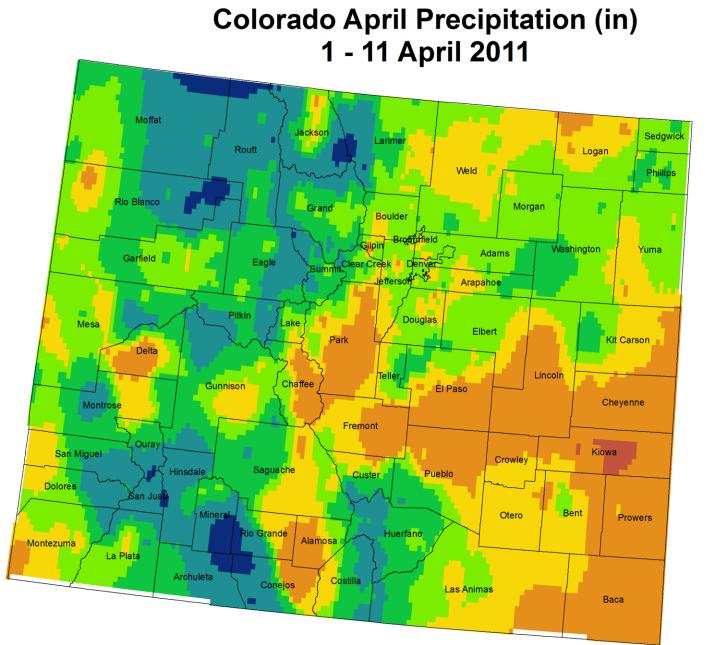
Regional Climate Centers



#### **Colorado March Precipitation as Percentage of Normal**

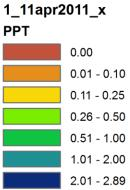


#### **Colorado Water Year Precipitation as Percentage of Normal** (Oct 10 - Mar 11) Moffat Jackson awy\_mar\_pn\_co Sedgwick imer Routt Logan %Normal Weld Phillips 0 **Rio Blanco** 1 - 10 Grand Morgan Boulder 11 - 20 Broomfield Denver Washington Yuma 21 - 30 Adams Garfield Eagle Clear Creek Summit Jeffersoff 31 - 50 Arapahoe 51 - 70 Pitkin Douglas 71 - 90 Mesa Lake Elbert Park Kit Carson 91 - 110 Delta 111 - 130 Lincoln Chaffee Gunnison El Paso 131 - 150 Cheyenne Montrose 151 - 170 Fremont 171 - 200 Ouray Kiowa San Miguel Crowley 201 - 250 Saguache Hinsdale Pueblo Custer Dolores 251 - 300 San Juan 300+ Bent Mineral Otero Prowers Rio Grande Huerfano Alamosa Montezuma La Plata Archuleta Costilla Conejos Las Animas Baca

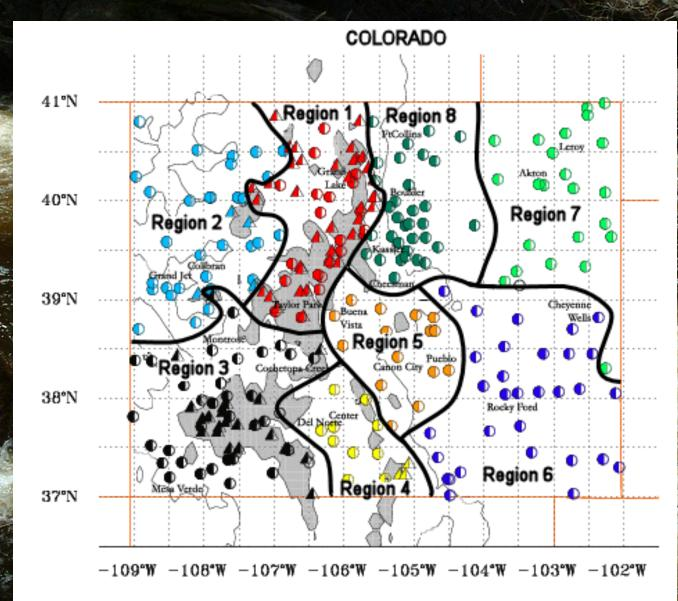


dimit.

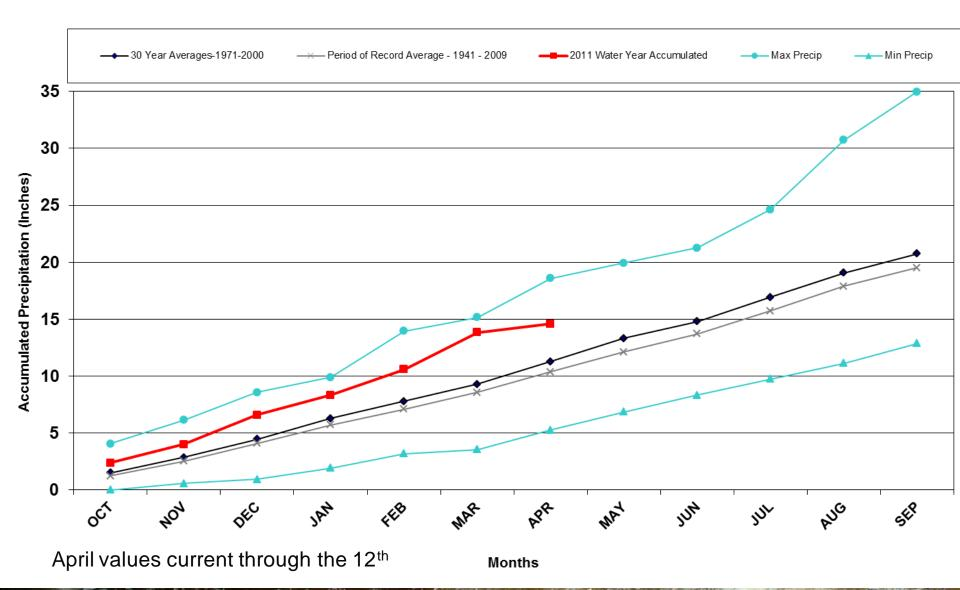
-



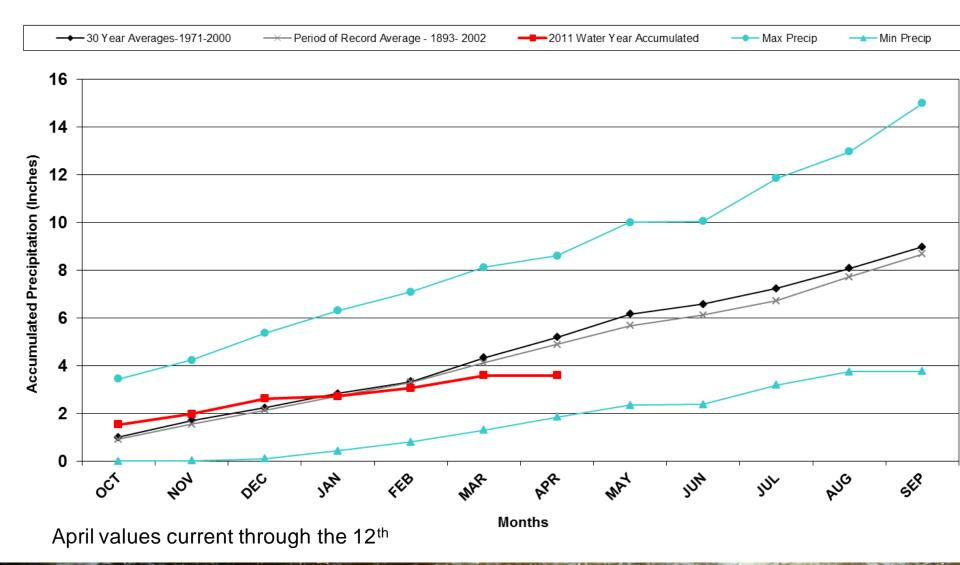
# Climate divisions defined by Dr. Klaus Wolter of NOAA's Climate Diagnostic Center in Boulder, CO



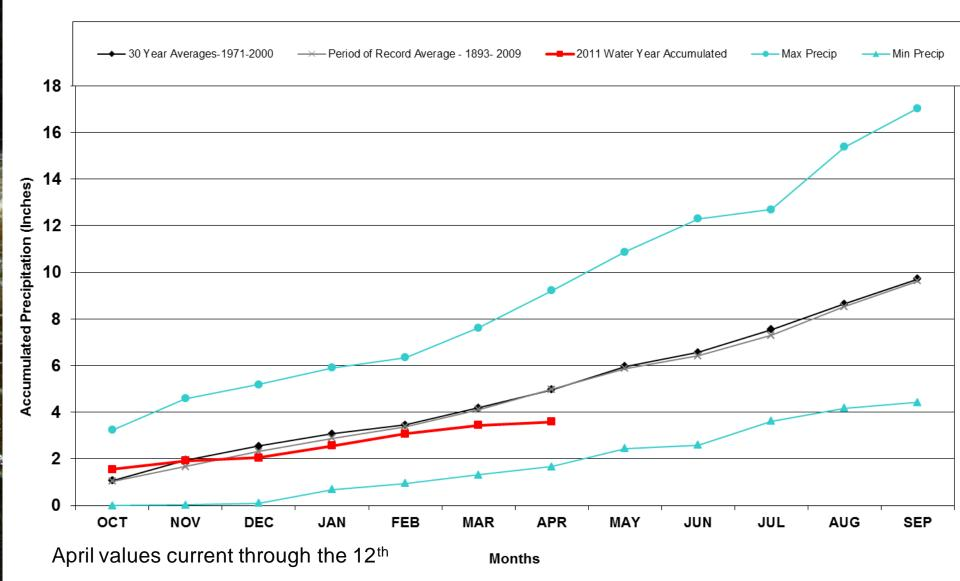
### Grand Lake 1 NW 2011 Water Year



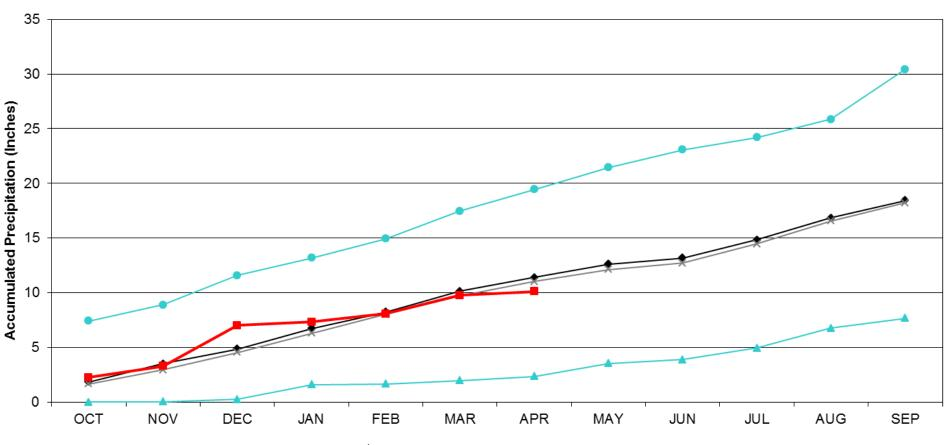
#### Grand Junction WSFO 2011 Water Year



#### Montrose #2 2011 Water Year



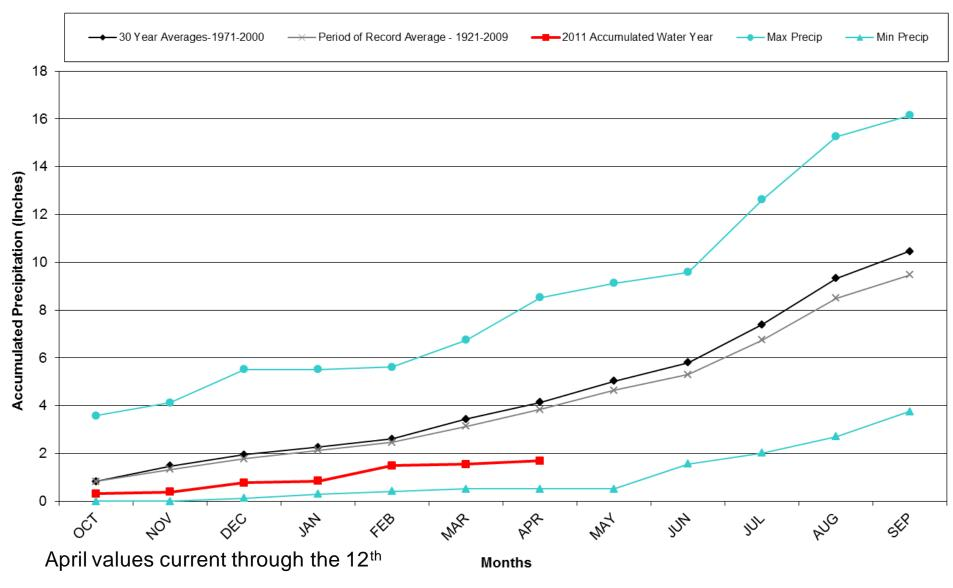
#### Mesa Verde NP 2011 Water Year



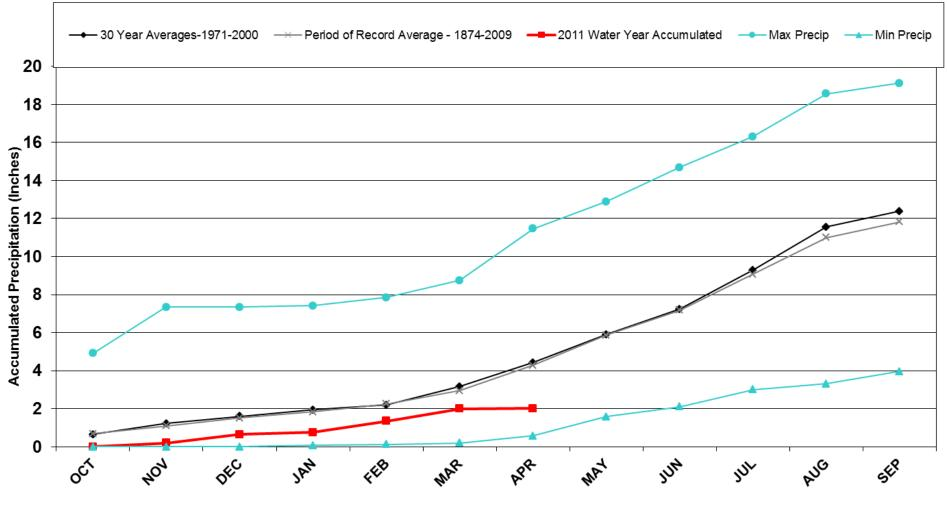
April values current through the 12th

Months

#### Del Norte 2011 Water Year



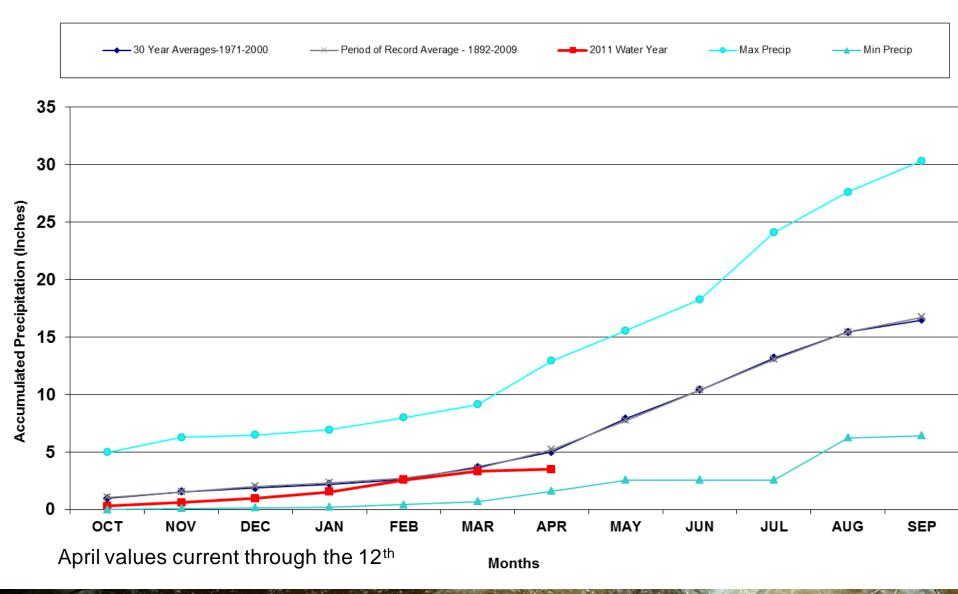
#### Pueblo WSO 2011 Water Year



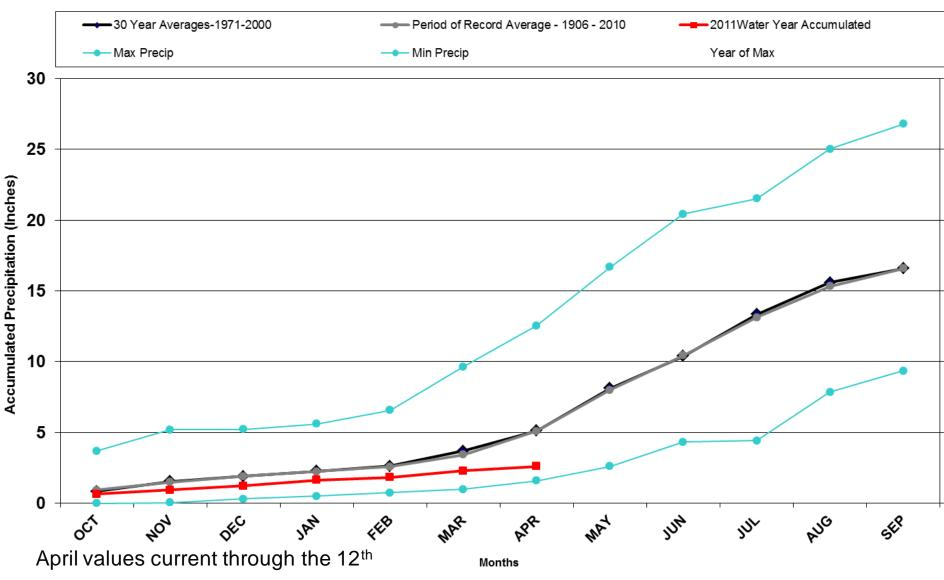
April values current through the 12th

Months

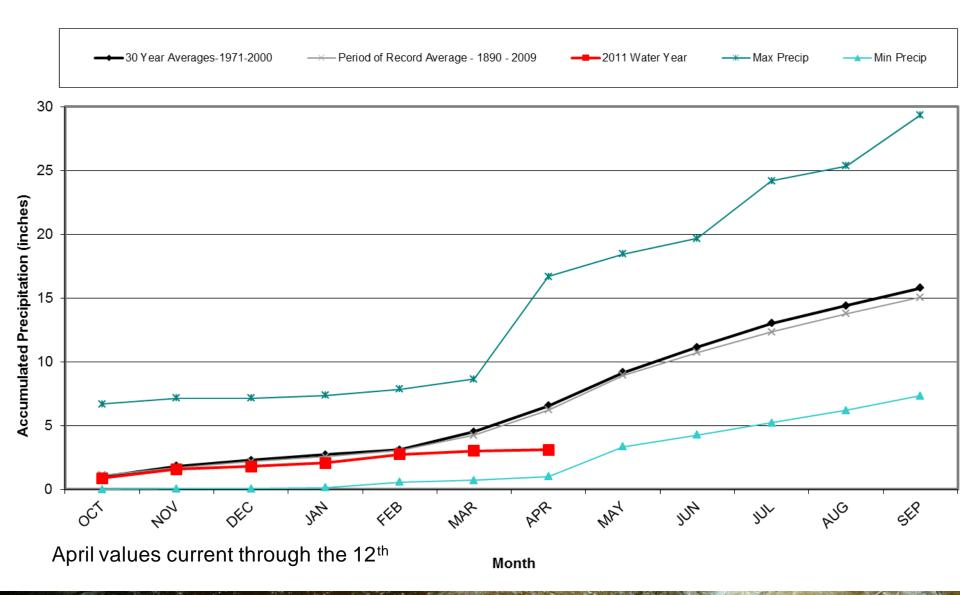
#### Burlington 2011 Water Year



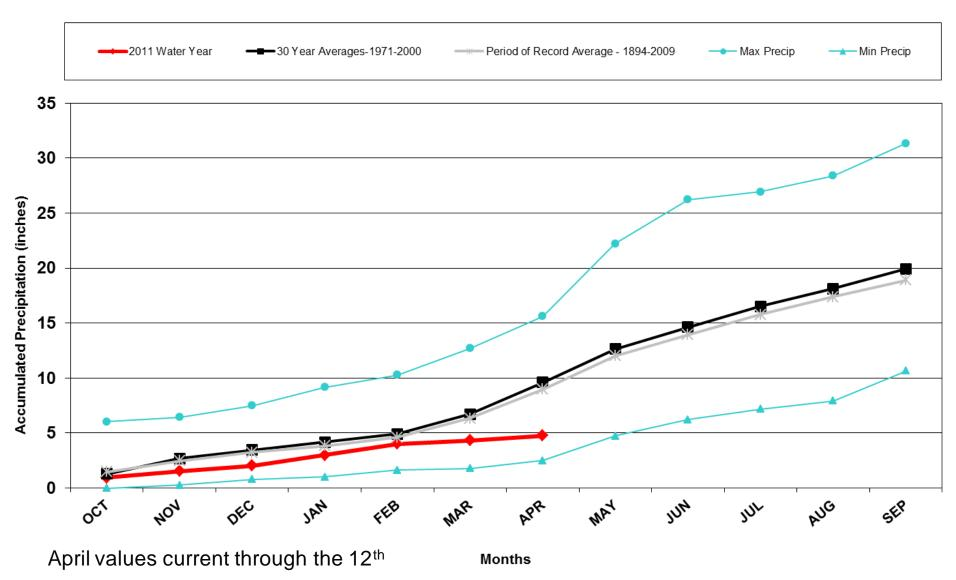
#### Akron 4E 2011 Water Year



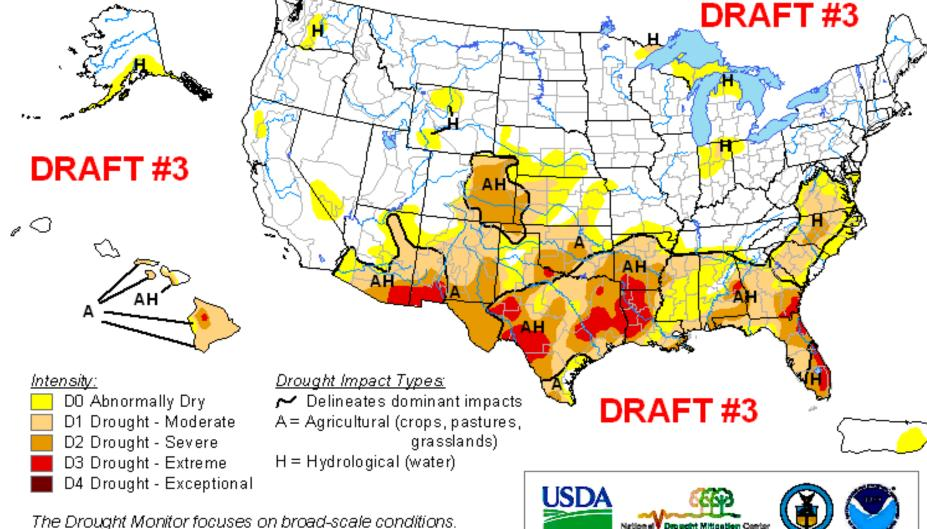
#### Fort Collins 2011 Water Year



#### Boulder 2011 Water Year



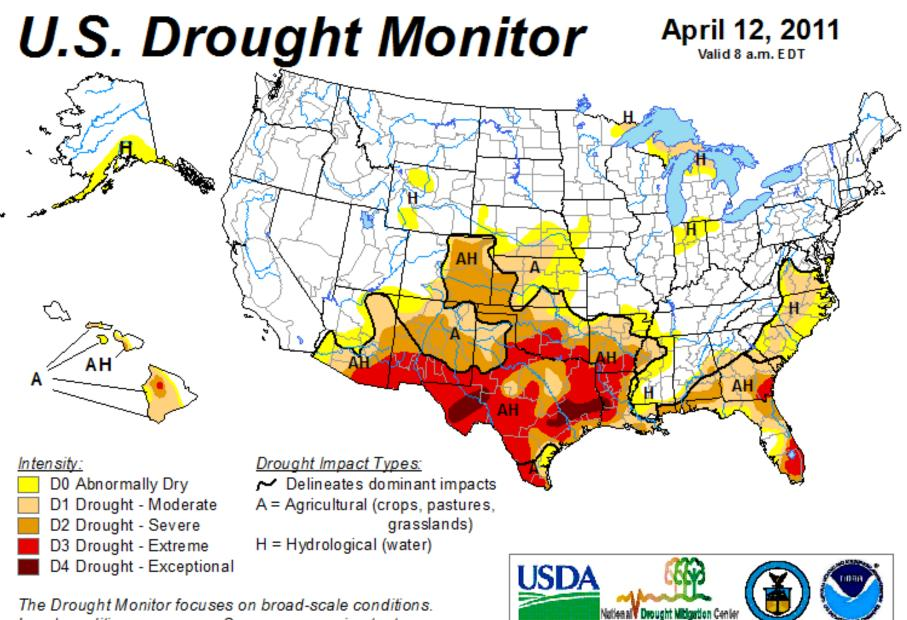
## U.S. Drought Monitor March 15, 2011



The Drought Monitor focuses on broad-scale conditions. Local conditions may vary. See accompanying text summary for forecast statements.

#### http://drought.unl.edu/dm

Released Thursday, March 17, 2011 Author: Laura Edwards, Western Regional Climate Center

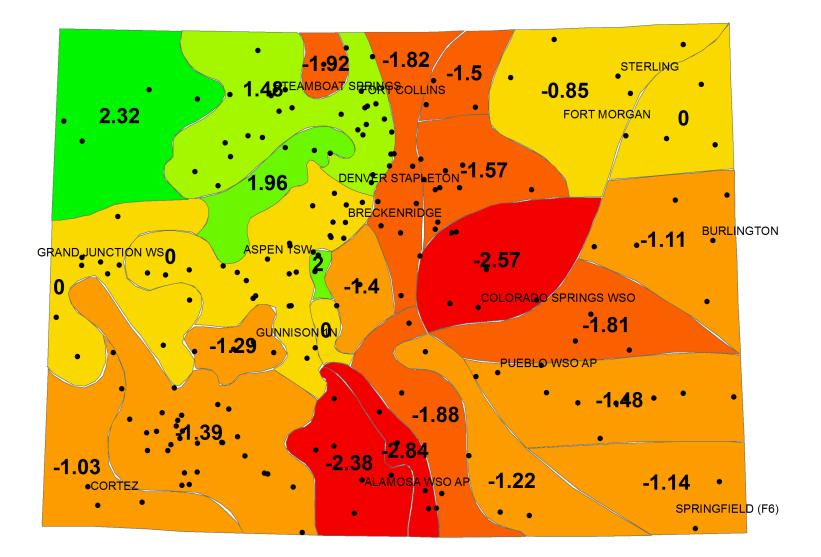


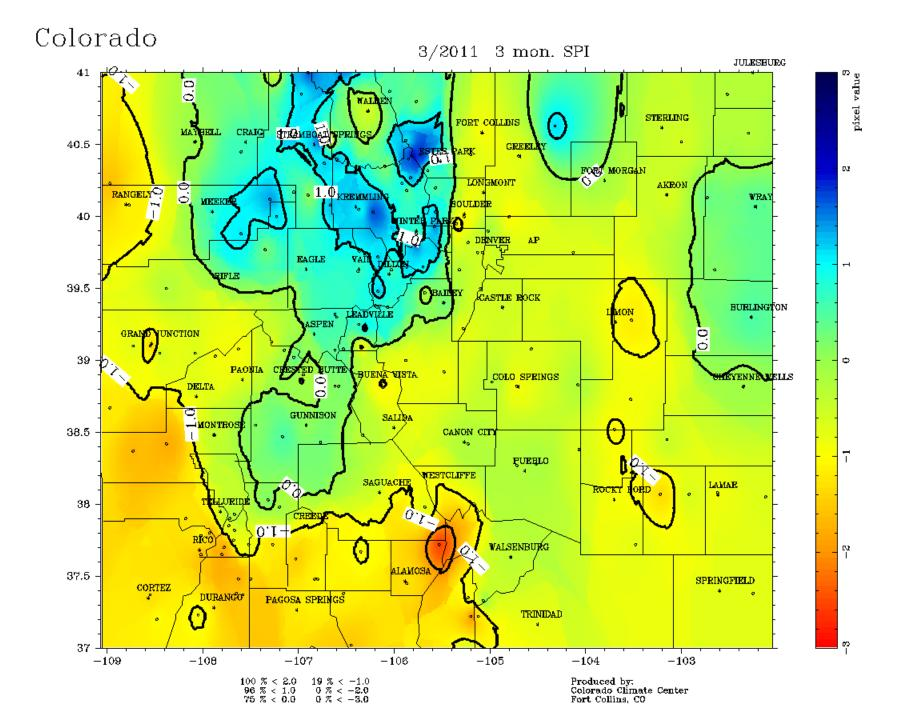
Local conditions may vary. See accompanying text summary for forecast statements.

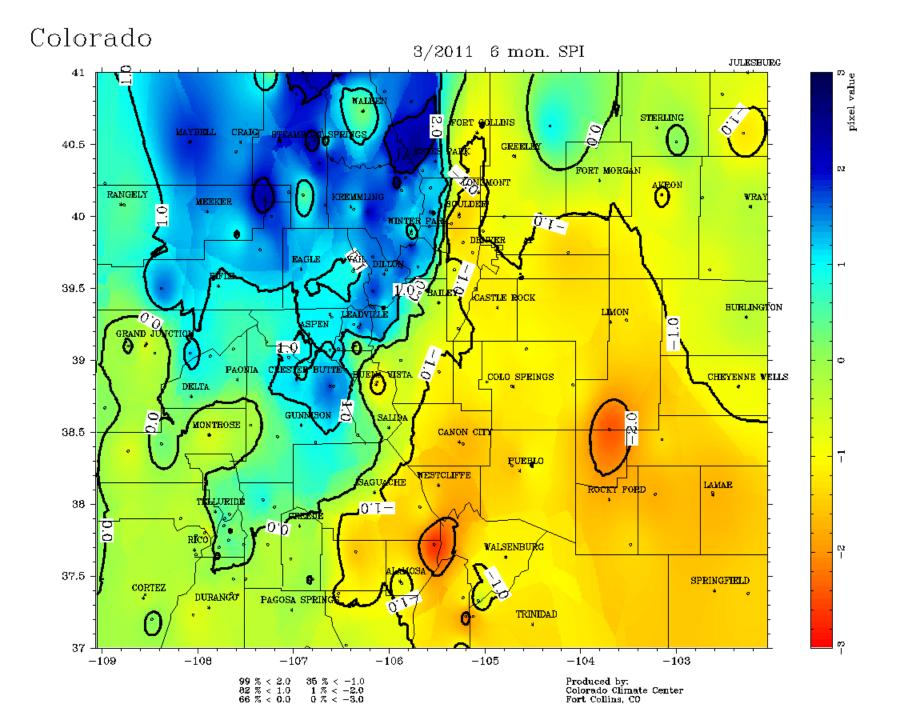
#### http://drought.unl.edu/dm

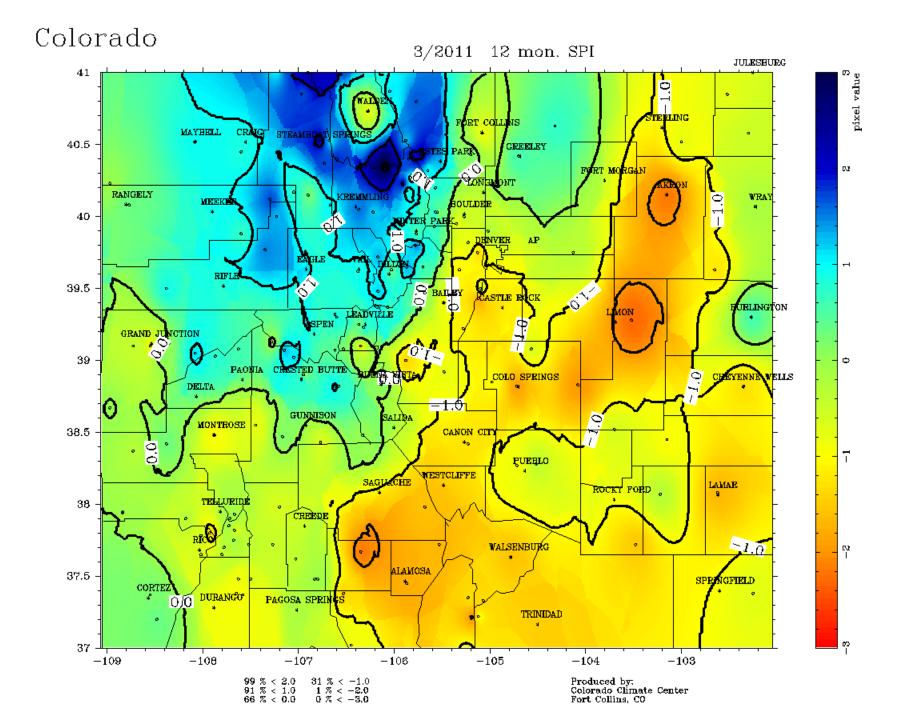
Released Thursday, April 14, 2011 Author: Anthony Artusa, NOAA/NWS/NCEP/CPC

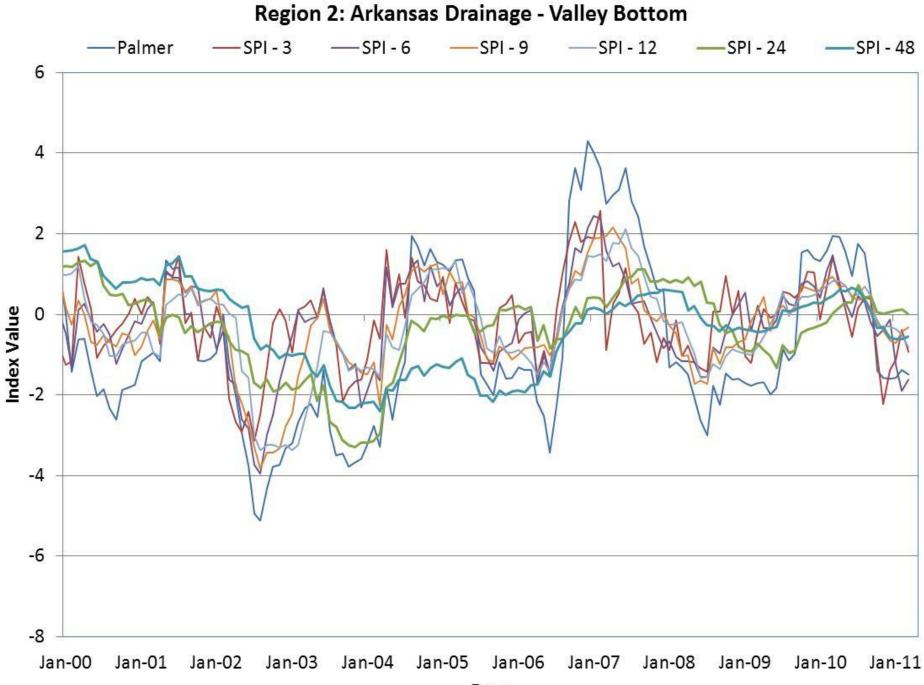
#### Modified Palmer Drought Severity Index for Colorado March 2011



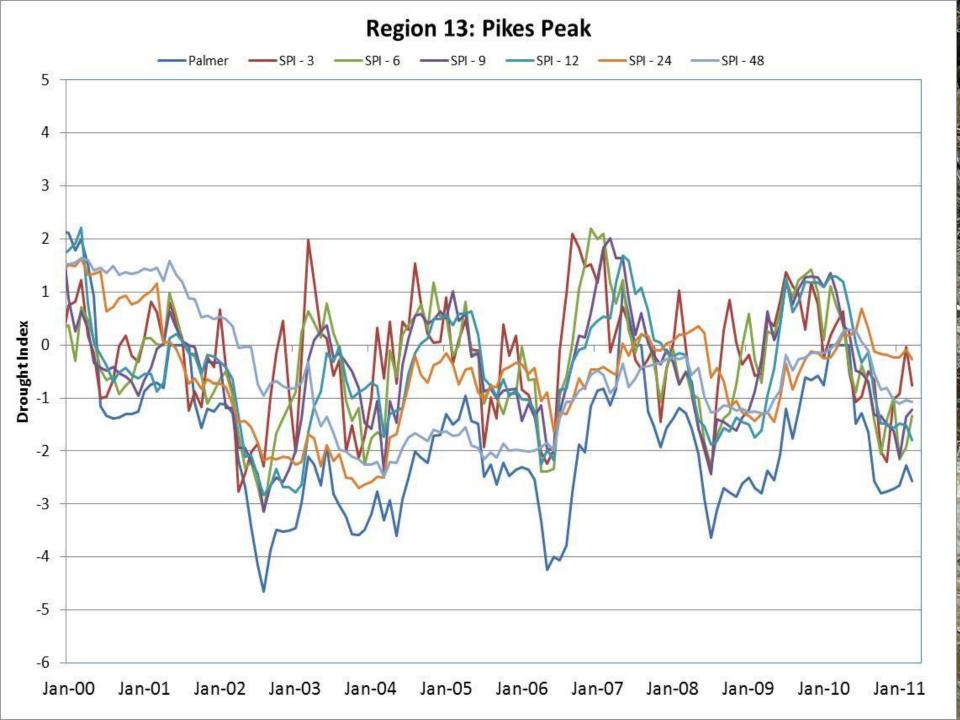


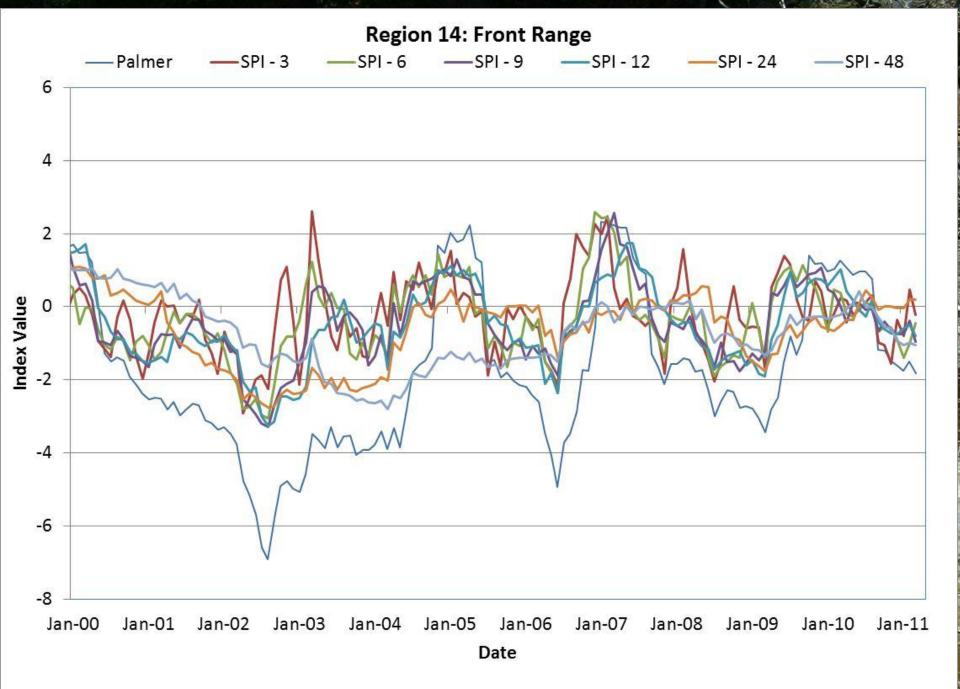


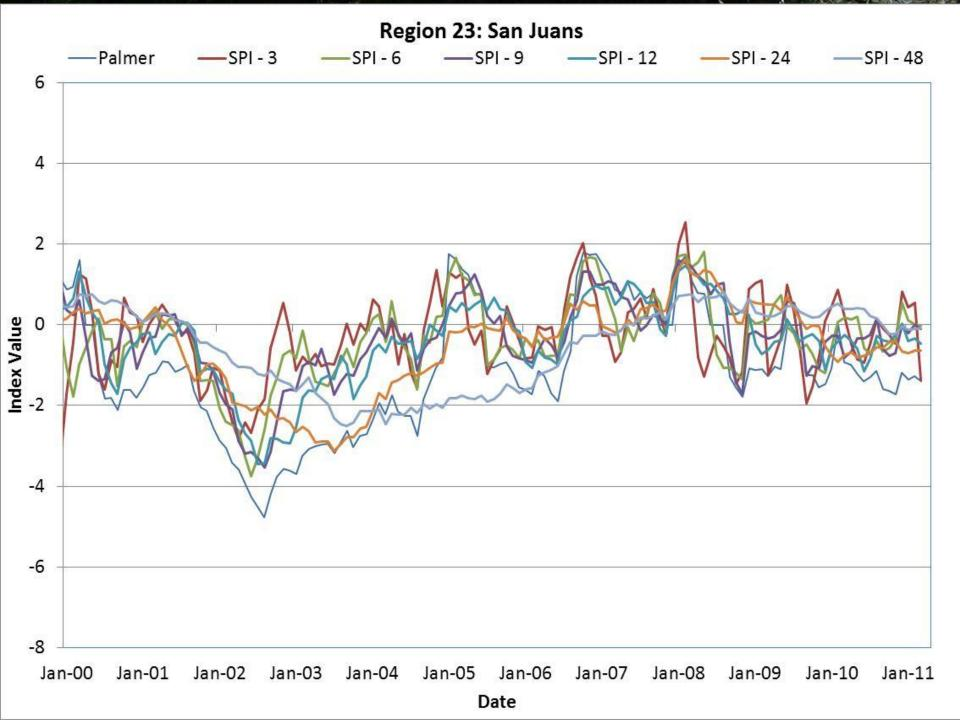


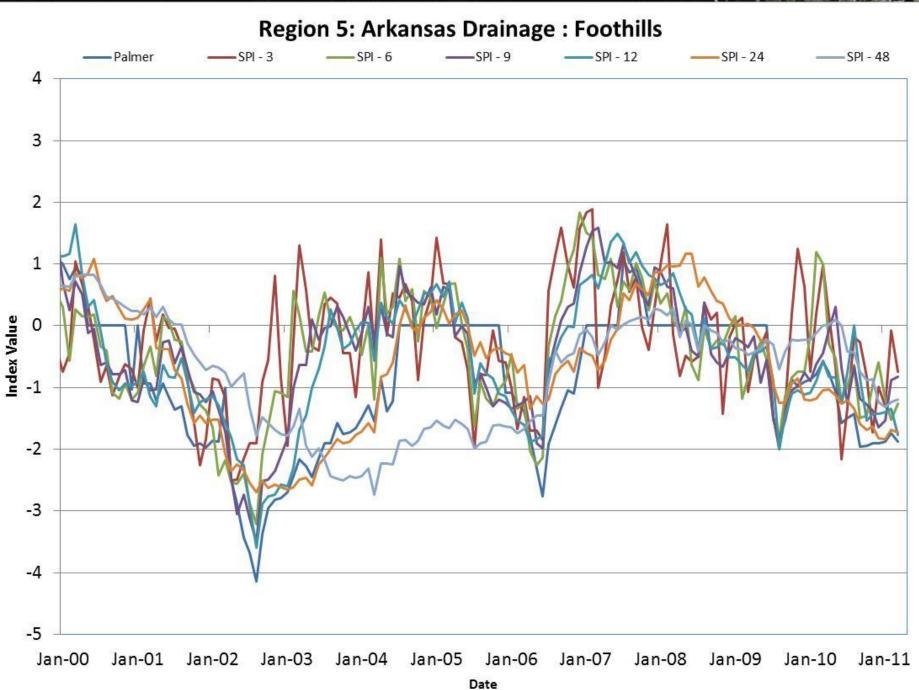


Date

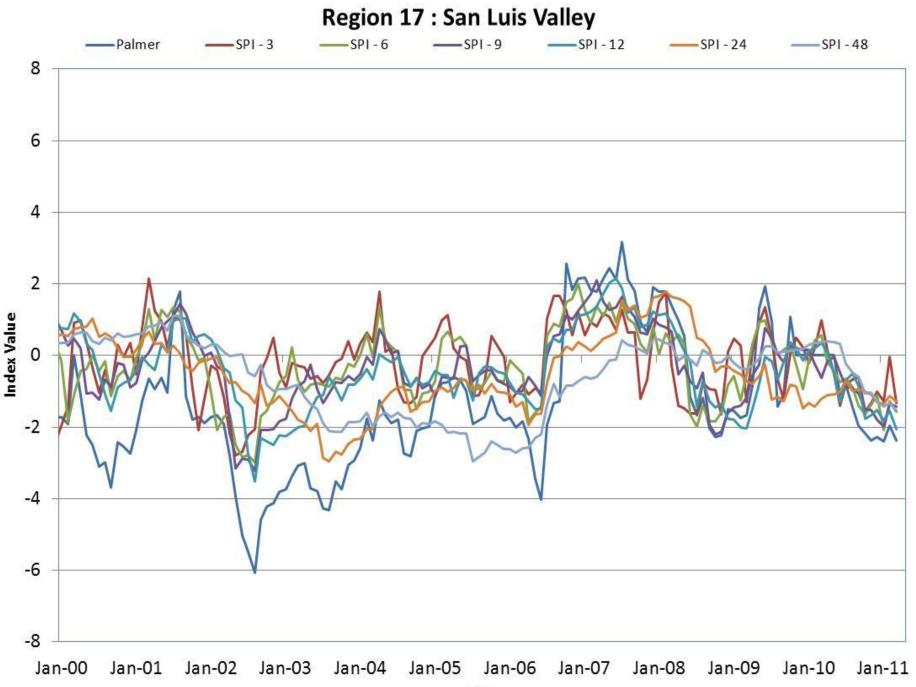








Date



### Colorado Climate Center





Colorado State University\* Knowledge to Go Places

Data and Power Point Presentations available for downloading

http://ccc.atmos.colostate.edu/droughtpresentations.ph