COLORADO DIVISION OF WILDLIFE

## 2010 Colorado Sheep & Goat



COLORADO DIVISION OF WILDLIFE • 6060 Broadway, Denver, CO 80216 • (303) 297-1192 • www.wildlife.state.co.us

#### Click here to see a CORRECTIONS list!


## Contents

- 1 •What's New in 2010
  - •License Fees & Information
- 2 Habitat Stamp Requirements
  - •Residency Requirements
  - Definitions
  - Evidence of Sex
- **Legal Hunting Methods** 
  - •It's Against The Law to
- 4 Guide to Hunting Hours
  - Carcass Tags
  - Mandatory Checks
  - •Transporting Game
  - •Land Use Restrictions
- 5 Donating Game Meat
  - Groups
  - Preference Points
- Filling Out Your Application
  - Submitting Your Application
  - •Refunds
- 7-8 Bighorn Sheep Licenses
- 9 •Bighorn Sheep Unit Map
- 10 Mountain Goat Licenses
- 11 Mountain Goat Unit Map
- 12-13 Unit Descriptions
- 13 DOW Offices Contact Information

# 2010 Colorado Sheep & Goat

#### NOTICE

This brochure is not a legal notice nor a complete collection of hunting regulations and laws. It is a condensed guide issued for hunters' convenience. You can find copies of wildlife statutes and regulations on our website or at any DOW office.



Bighorn Sheep by @ Allen Thornton

#### **APPLICATION DEADLINE: APRIL 6, 2010**

#### WHAT'S NEW IN 2010:

- Desert Bighorn Ram Licenses: Unit S63 (Middle Dolores River) is now open for resident rifle hunters.
- Nonresident Desert Bighorn Ram License: A nonresident ram license is now available in unit S56 (Black Ridge).
- Bighorn Sheep Ewe Licenses: Ewe licenses are now available in units S57 (Big Thompson), S15, S16, S21, S28, S33 and S53 (San Juan Mountains).
- •Bighorn Sheep Ram Licenses: Units S40 (Lone Pine), S39 (Mt. Silverheels) and S41 (Peru Creek) are now open for rifle hunters.
- Female-Only Goat Licenses: Female-only (nanny) goat licenses are now available in units G15 and G16. Please see hunt codes for further details.
- •GMU Boundaries: Unit boundaries for sheep have been reviewed and may have been modified. Please see updated units maps and unit descriptions.

2010 LICENSE FEES (see Habitat Stamp Requirements)					
ROCKY MOUNTAIN BIGHORN LICENSE	LICENSE FEE	APPLICATION FEE	TOTAL		
Resident	\$251	\$3	\$254		
Nonresident	\$1,816	\$3	\$1,819		
MOUNTAIN GOAT LICENSE	LICENSE FEE	APPLICATION FEE	TOTAL		
Resident	\$251	\$3	\$254		
Nonresident	\$1,816	\$3	\$1,819		
DESERT BIGHORN LICENSE	LICENSE FEE	APPLICATION FEE	TOTAL		
Resident	\$251	\$3	\$254		
Nonresident	\$1,211	\$3	\$1,214		

Cost include 25-cent search and rescue fee and 75-cent Wildlife Management Education Fund surcharge.

#### **HUNTER EDUCATION (SAFETY)**

Hunters born on or after Jan. 1, 1949, must have completed an approved hunter education course or bowhunter education course (for archery licenses only) sanctioned by a state or province **before** applying for or purchasing a license. Colorado honors hunter education courses from other states and provinces. Hunters must enter the required information when applying by mail or online. When buying a license in person, hunters must present an original hunter education card. Hunters must carry their hunter education card when hunting in Colorado unless a "V" is printed on the license which indicates hunter educations has been verified at a CDOW office.

#### LICENSE INFORMATION

- 1. Bighorn sheep and mountain goat licenses are limited, available only by drawing for specific units.
- 2. Bighorn Sheep: If you harvest a Rocky Mountain bighorn ram (1/2 curl or larger), except with an auction, raffle or special sheep management license, you must wait 5 years (6th year after harvest) before applying for a Rocky Mountain bighorn ram license.
- 3. You can apply for 1 bighorn sheep license and 1 mountain goat license a year. However, you cannot apply for a Rocky Mountain bighorn and desert bighorn in the same year. If you apply for more than 1 bighorn sheep license, your applications become void.
- 4. Desert Bighorn Sheep: If you harvest a desert bighorn sheep, you cannot participate in future desert bighorn sheep drawings.
- **5.** Mountain Goat: If you harvest a mountain goat, except with an auction, raffle or special goat management license, you must wait 5 years (6th year after harvest) before applying for a mountain goat license.
- 6. Youths 12-17 can hunt sheep and goats but must meet hunter education requirements. Youths under 16 must hunt with a mentor. A mentor must be 18 or older and have a hunter education card, if born on or after Jan. 1, 1949. A mentor is not required to hunt. Youths and mentors must be able to see and hear each other while hunting without binoculars, radios, other devices or aids. Youths may apply for a sheep or goat license at age 11 if they turn 12 before they go hunting.
- 7. Ten percent of limited licenses are allocated to nonresidents.
- **8.** Licenses expire on the date printed on them and are not transferrable.
- 9. It is illegal to make false statements to obtain a license or alter a license, and doing so voids the license.
- 10. For information on raffle or auction licenses, call (303) 297-1192 or see the information on the bottom of Page 5. Licenses are available for any unit open to hunting sheep or goats this season. These licenses are valid in addition to sheep or goat licenses obtained in the DOW drawing.
- 11. Lost or destroyed licenses can be replaced by paying a replacement fee at any DOW office or license agent.

#### **AUCTION AND RAFFLE LICENSES**

Special auction and raffle licenses are available for Rocky Mountain bighorn sheep and mountain goats, allowing you to hunt during extended seasons. These licenses are offered by participating wildlife organizations that return at least 75 percent of the proceeds to the DOW for research, management and education. For information, go to our website www.wildlife.state.co.us/Hunting/BigGame/RaffleAuction or see the information on the bottom of Page 5.

Printed for free distribution by the COLORADO DIVISION OF WILDLIFE Department of Natural Resources 6060 Broadway, Denver 80216 (303) 297-1192

www.wildlife.state.co.us

Published February 2010; 80,000 copies Editor: Brynne Shoaf Cover photo by Allen Thorton Printer: American Web, Denver



The Colorado Division of Wildlife of the Department of Natural Resources prohibits discrimination on the basis of race, color, religion, sex, national origin and disabilities in all aspects of employment and public participation in its programs and services. For information or to register a complaint, contact the Colorado Division of Wildlife, 6060 Broadway, Denver 80216, or call (303) 297-1192. The Wildlife Commission sets sheep and goat regulations in January. Commissioners (as of Jan. 2010: Brad Coors, chair; Tim Glenn, vice chair; Dennis Buechler, secretary; Jeffrey A. Crawford, member; Dorothea Farris, member; Roy McAnally, member; John Singletary, member; Mark Smith, member; Robert Streeter, member; James B. Martin, ex-officio member; John Stulp, ex-officio member.

#### **HABITAT STAMP REQUIREMENTS**

For License Buyers: A habitat stamp is required of people 18-64 who buy hunting or fishing licenses. With a license purchase, the stamp is \$5 and required with the first 2 licenses bought per year (\$10 total).

Lifetime Stamp: Anyone can buy a \$200 lifetime stamp to satisfy these requirements.

Licenses are NOT mailed until you meet your habitat stamp requirement.

#### RESIDENCY REQUIREMENTS

These are the requirements to qualify as a Colorado resident to buy a hunting license:

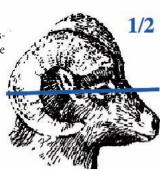
- 1. You must have lived continuously in Colorado at least six months immediately before applying for or buying a license, and must intend to make Colorado home (except #2 and 3 below.) The residence address you give when purchasing or applying for a license must be the same as on your Colorado income tax return.
- 2. U.S. military personnel and military personnel of U.S. allies on active duty in Colorado under permanent orders and their dependents. This includes people who were Colorado residents when they entered the military and keep Colorado as their home of record, and their dependents (unless they change their home of record to another state.) Also included are personnel of the U.S. Diplomatic Service or diplomatic services of nations recognized by the U.S. assigned here on permanent active duty orders and their dependents. Active duty does not include reserve status or National Guard.
- 3. Full-time students enrolled and attending a Colorado college, university or trade school at least six months immediately before applying for or buying a license. This includes students who are temporarily absent from Colorado but still enrolled. Colorado residents who attend school full time out of state and pay nonresident tuition still qualify for a resident license.
- 4. Children under 18 have the same residency status as their parent, legal guardian or person with whom they live most of the time per court order.
- **5.** If you have a home in Colorado and another state, call (303) 297-1192 to make sure you comply with Colorado residency requirements before obtaining a hunting or fishing license.
- **6.** Except as in #2 and 3 above, you lose your Colorado residency if you apply for, buy or accept hunting or fishing license as a resident of another state or country; register to vote outside Colorado or get a driver's license using an address in another state.

#### **OPERATION GAME THIEF**

Operation Game Thief (OGT) is a nonprofit organization working with the DOW's law enforcement program. It pays rewards to citizens who report poachers or resource violations. Callers don't have to reveal their names, testify in court or sign a deposition. Rewards are paid if the information leads to the arrest of a poacher or a citation is issued. Rewards do not depend on a conviction but must be requested when a violation is reported. Call toll-free, 1-877-COLOOGT (265-6648). The number should not be used for information requests or emergencies.

#### **DEFINITIONS**

- 1. One-half curl ram: Male bighorn with horn or horns having one or both tips grown at least through half or 180 degrees of a circle, measured by first establishing a reference line bisecting eye and base of the ear. A 1/2-curl ram has 1 or both horns grown at least as far as projection of reference line.
- **2.** Ewe: A female sheep with horn or horns at least 5 inches long measured on outside curve.



#### EVIDENCE OF SEX

- Males: head, including antlers, horns, testicle, scrotum or penis. Females: head, udder (mammary), or vulva.
- **2.** It is illegal to have or transport big game, or a considerable part of it, without evidence of sex *naturally attached*. Evidence of sex must be attached to carcass until it is cut into processed meat (commercially or otherwise), wrapped and frozen, or stored at licensee's home.
- **3.** Head or intact skull of sheep and goats with horns *naturally attached* to skull plate must accompany the carcass.

#### **RANCHING FOR WILDLIFE**

Public RFW licenses are available only to Colorado residents by drawing. Licenses are valid only for season and ranch on the license. RFW hunt codes are listed in this brochure. RFW landowners must provide free access to hunters who draw a public license for the ranch. By applying for a RFW license, hunters allow the DOW to provide applicant information to the ranch. RFW hunting rules are different on each ranch.

#### SHEEP AND GOAT HUNTER ORIENTATION

A free course on sheep and goat hunting is sponsored by the DOW, Rocky Mtn. Bighorn Society, Colorado Bowhunters Assoc. and the International Order of Rocky Mtn. Goats. For information, call (303) 297-1192. Successful applicants will receive an agenda and information by mail.

#### **SPECIAL MANAGEMENT LICENSES**

The DOW may issue special licenses to prevent spread of disease and unplanned expansion of sheep and goats. Licenses are offered to unsuccessful applicants from nearby units for the same species. Season dates to be determined. These licenses do not use or generate preference points.

#### **LEGAL HUNTING METHODS**

- 1. HAND-HELD BOW: a long bow, recurve bow or compound bow on which the string is not drawn mechanically or held mechanically under tension. String or mechanical releases are legal if they are hand-drawn or hand-held with no other attachments or connections to the bow (other than bowstring).
  - **a.** Hand-held bows, including compound bows, must use arrows with a broadhead having an outside diameter or min. width of 7/8 inch with min. 2 steel cutting edges. Each cutting edge must be in same plane for entire length of cutting surface.
  - **b.** Only legal hand-held bows allowed during archery seasons.
  - c. Min. draw weight: 35 lbs. Let-off max: 80 percent.
  - d. No part of bow's riser (handle) or track, trough, channel, arrow rest or other device (excluding cables and bowstring) that attaches to the riser can contact, support and/or guide the arrow from a point rearward of the bow's brace height behind the undrawn
  - e. Bows can propel only 1 arrow at a time. No mechanisms that automatically load arrows are allowed.
  - f. Scopes, electronic or battery-powered devices cannot be incorporated into or attached to a bow or arrow.
  - g. Hydraulic or pneumatic technology cannot be used to derive or store energy to propel arrows. Explosive arrows prohibited.

#### 2. CROSSBOWS:

- a. Min. draw weight: 125 lbs.
- b. Min. draw length: 14 inches from front of bow to nocking point of
- **c.** Positive mechanical safety device required.
- **d.** Bolts must be min. 16 inches long, have a broadhead min. 7/8 inch wide and min. of 2 steel cutting edges. Each cutting edge must be in same plane for entire length of cutting surface.
- e. Illegal in archery seasons.

#### 3. MUZZLELOADING RIFLES & SMOOTHBORE MUSKETS:

- **a.** In-line muzzleloaders are legal.
- **b.** Must have a single-barrel firing a single round-ball or conical
- c. From .40 caliber to .50 caliber, bullets must weigh min. 170 grains.
- **d.** If greater than .50 caliber, bullets must weigh min. 210 grains.
- e. Shotshell primers are legal.
- **4. RIFLES:** Must be min. .24 caliber (6 mm); have min. 16-inch barrel and be min. 26 inches long, fired from the shoulder. Must use expanding bullets that weigh min. 70 grains and have an impact energy (at 100 yards) of 1,000 ft. pounds, as rated by the manufacturer. Semi-automatic rifles cannot hold more than 6 rounds in the magazine and chamber combined. Fully automatic rifles prohibited.
- 5. SHOTGUNS: Min. 20 gauge and must fire a single slug. Barrel length: min. 18 inches. Overall length: min. 26 inches.
- 6. HANDGUNS: Barrel length: min. 4 inches. Must use a min. .24-caliber (6 mm) diameter expanding bullet, and with no shoulder stock or attachment. Must use only cartridge or load with min. energy of 550 ft. pounds at 50 yards.

#### YOUR 75 CENT WILDLIFE **EDUCATION FEE WORKS FOR YOU**

The Wildlife Management Public Education Advisory Council uses these funds to educate the public about the importance of wildlife management and that this management is funded primarily through the sale of hunting and fishing licenses. Look for our ads on TV and billboards throughout Colorado, or visit our website, www.keepingcoloradowild.org

#### IT'S AGAINST THE LAW TO:

- 1. Have a loaded (in the chamber) rifle or shotgun in or on any motor vehicle. Muzzleloading rifles are considered unloaded if the percussion cap or shotshell primer is removed, or if the powder is removed from flashpan. It is illegal for anyone to have a loaded electronic-ignition muzzleloader in or on a motor vehicle unless the chamber is unloaded or the battery is disconnected and removed from its compartment.
- 2. Carry firearms (except handguns) on an OHV during deer, elk, pronghorn antelope and bear seasons unless they are unloaded in the chamber and magazine. Firearms (except handguns) and bows carried on an OHV must be fully enclosed in a hard or soft case. Scabbards or cases with open ends or sides are prohibited. This does not apply to landowners or their agents who carry a firearm on an OHV to take depredating wildlife on property they own or lease.
- 3. Hunt carelessly or discharge a firearm or release an arrow disregarding human life or property.
- 4. Operate or ride a snowmobile with a firearm unless it's completely unloaded and cased, or with a bow unless it's unstrung or cased. Compound bows must be cased, not unstrung.
- 5. Shoot from or use a motor vehicle, motorcycle, off-highway vehicle, snowmobile or aircraft to hunt, intercept, chase, harass or drive wildlife.
- **6.** Use aircraft to hunt, to direct hunters on the ground or to hunt the same day or day after a flight was made to find wildlife.
- 7. Hunt under the influence of alcohol or controlled substances.
- **8.** Use artificial light as an aid in hunting wildlife.
- 9. Use poison, drugs or explosives to hunt or harass wildlife.
- **10.** Fail to extinguish a campfire.
- 11. Fail to make a reasonable attempt to track and kill animals you wound or may have wounded. It is against the law to pursue wounded wildlife that goes on private property without first obtaining permission from landowner or person in charge.
- 12. Fail to prepare edible wildlife meat for human consumption. At a minimum, the four quarters, tenderloins and backstraps are edible meat. Internal organs are not.
- 13. Shoot from, across or on a public road with a firearm, bow or crossbow. People firing a bow, rifle, handgun or shotgun with a single slug must be at least 50 feet from the centerline of the road.
- 14. Party hunt (kill someone else's game or let someone kill yours).15. Interfere with hunters. This includes distracting or frightening prey; causing prey to flee by using light or noise; chasing prey on foot or by vehicle; throwing objects; making movements; harassing hunters by using threats or actions; erecting barriers to deny access to hunting areas and intentionally injecting yourself into the line of fire. Violators face prosecution and may have to pay victim's damages and court costs.
- 16. Kill and abandon big game. It is illegal to remove only the hide, antlers or other trophy parts and leave the carcass in the field. (Felony)
- 17. Sell, buy or offer to sell or buy big game. (Felony)
- 18. Solicit someone to illegally kill big game for commercial gain or provide outfitting services without required registration. (Felony)
- 19. If convicted of these felony violations, you can face a lifetime license sus-
- 20. Use internet or other computer-assisted remote technology while hunting or fishing. Hunters and anglers must be physically present in the immediate vicinity while hunting and fishing.
- 21. For 2 or more people to use electronic equipment on the ground, in a vehicle or vessel while violating any wildlife law or regulation.



#### **LEGAL HUNTING HOURS**

One-half hour before sunrise to one-half hour after sunset.

#### **GUIDE TO LEGAL HUNTING HOURS**

The table below is valid for Denver, CO. SUBTRACT one minute from opening and closing time for each 12 1/2 miles east of Denver. ADD one minute to opening and closing time for each 12 1/2 miles west of Denver. The above changes assume each degree of longitude equals 50 miles and that a change of 1 degree of longitude equals 4 minutes change in sunrise and sunset times.

	Aug	gust	Septe	mber	Octo	ober	Nove	mber	Dece	mber	Janu	ıary
Date	Rise (AM)	Set (PM)										
1	5:58	8:14	6:27	7:32	6:55	6:43	7:28	5:59	7:01	4:36	7:21	4:45
2	5:59	8:13	6:28	7:31	6:56	6:42	7:29	5:57	7:02	4:35	7:21	4:46
3	6:00	8:12	6:29	7:29	6:57	6:40	7:30	5:56	7:03	4:35	7:21	4:46
4	6:01	8:11	6:30	7:28	6:58	6:39	7:31	5:55	7:04	4:35	7:21	4:47
5	6:02	8:10	6:31	7:26	6:59	6:37	7:32	5:54	7:05	4:35	7:21	4:48
6	6:03	8:08	6:32	7:24	7:00	6:35	7:33	5:53	7:06	4:35	7:21	4:49
7	6:03	8:07	6:33	7:23	7:01	6:34	6:34	4:52	7:07	4:35	7:21	4:50
8	6:04	8:06	6:34	7:21	7:02	6:32	6:36	4:51	7:08	4:35	7:21	4:51
9	6:05	8:05	6:34	7:20	7:03	6:31	6:37	4:50	7:09	4:35	7:21	4:52
10	6:06	8:04	6:35	7:18	7:04	6:29	6:38	4:49	7:09	4:35	7:21	4:53
11	6:07	8:02	6:36	7:16	7:05	6:28	6:39	4:48	7:10	4:35	7:20	4:54
12	6:08	8:01	6:37	7:15	7:06	6:26	6:40	4:47	7:11	4:35	7:20	4:55
13	6:09	8:00	6:38	7:13	7:07	6:25	6:41	4:46	7:12	4:35	7:20	4:56
14	6:10	7:59	6:39	7:11	7:08	6:23	6:42	4:45	7:13	4:35	7:20	4:57
15	6:11	7:57	6:40	7:10	7:09	6:22	6:44	4:44	7:13	4:36	7:19	4:58
16	6:12	7:56	6:41	7:08	7:10	6:20	6:45	4:44	7:14	4:36	7:19	4:59
17	6:13	7:54	6:42	7:07	7:11	6:19	6:46	4:43	7:15	4:36	7:18	5:00
18	6:14	7:53	6:43	7:05	7:12	6:17	6:47	4:42	7:15	4:36	7:18	5:01
19	6:15	7:52	6:44	7:03	7:13	6:16	6:48	4:41	7:16	4:37	7:18	5:02
20	6:16	7:50	6:45	7:02	7:15	6:14	6:49	4:41	7:16	4:37	7:17	5:04
21	6:17	7:49	6:46	7:00	7:16	6:13	6:50	4:40	7:17	4:38	7:16	5:05
22	6:18	7:47	6:47	6:58	7:17	6:12	6:52	4:39	7:17	4:38	7:16	5:06
23	6:19	7:46	6:48	6:57	7:18	6:10	6:53	4:39	7:18	4:39	7:15	5:07
24	6:20	7:45	6:49	6:55	7:19	6:09	6:54	4:38	7:18	4:39	7:15	5:08
25	6:20	7:43	6:49	6:53	7:20	6:07	6:55	4:38	7:19	4:40	7:14	5:09
26	6:21	7:42	6:50	6:52	7:21	6:06	6:56	4:37	7:19	4:40	7:13	5:11
27	6:22	7:40	6:51	6:50	7:22	6:05	6:57	4:37	7:20	4:41	7:12	5:12
28	6:23	7:39	6:52	6:48	7:23	6:04	6:58	4:37	7:20	4:42	7:12	5:13
29	6:24	7:37	6:53	6:47	7:24	6:02	6:59	4:36	7:20	4:42	7:11	5:14
30	6:25	7:35	6:54	6:45	7:25	6:01	7:00	4:36	7:20	4:43	7:10	5:15
31	6:26	7:34			7:27	6:00			7:21	4:44	7:09	5:16

#### **CARCASS TAGS**

You must attach a carcass tag to animals you kill per instructions on tag. Tags must stay on carcass until meat is processed and remain with meat until consumed. It is illegal to sign or tear the tag before a kill. If you lose, accidentally destroy or detach the tag, you must get a duplicate from the DOW before hunting and prove the loss, detachment or destruction was accidental. Do not remove other parts of a license except the carcass tag after a kill. Doing so voids the license and you must buy a duplicate.

#### **MANDATORY CHECK: BIGHORN SHEEP**

- 1. All bighorns, including ewes and desert bighorns, must be inspected by a DOW officer or at a DOW office within 5 working days of harvest. License holder must personally present sheep with horns and skull intact. A harvest report is completed at that time. A permanent marker will be attached to the horn of bighorn rams.
- **2.** All licensees (successful or not) must return completed questionnaire within 30 days after a season ends. If you don't, you become ineligible for future sheep licenses.
- **3.** It is illegal to trade, transfer or sell ram heads or horns unless DOW inspects and permanently marks horns.
- 4. The DOW permanently marks only rams killed with a license. It is illegal to trade, transfer or sell bighorn capes and horns, or skulls with unmarked horns.

#### MANDATORY CHECK: MOUNTAIN GOATS

- 1. Hunters must personally present goat carcasses with horns and skull intact to a DOW officer or office within 5 working days of the kill. You must complete a harvest report during inspection.
- 2. All licensees (successful or not) must return completed questionnaire within 30 days after a season ends. If you don't, you become ineligible for future goat licenses.

#### LAND USE RESTRICTIONS

- 1. Mt. Evans Hwy. (units G4 and S3): Hunting prohibited within 1/2 mile either side of the centerline of Mt. Evans Hwy. (Colo. 5) from Echo Lake to the summit; all of Summit Lake Cirque and all of Summit Lake Flats above 11,600 feet. Mt. Evans Rd. beyond Summit Lake is closed after Labor Day. From Echo Lake to Summit Lake, road may be closed after Labor Day.
- 2. It is illegal to hunt or fish on State Land Board properties unless they are leased by the DOW or without permission of lessee.
- **3.** It is illegal to hunt on private land without permission of owner or person in charge.

#### **CHANCELLOR RANCH STATE TRUST LAND (S61)**

Access only by permit to hunters and 1 non-hunting companion. Permits and applications issued by DOW, 2500 S. Main, Lamar, 81052, (719) 336-6600, or on our website. Deadline for bighorn sheep season: July 1. Successful applicants notified by mail. Access permits issued for bighorn sheep: 1 ram permit.

#### TRANSPORTING GAME

- 1. Sheep and goats must have carcass tags properly attached, except for 20 lbs. or less of meat with a donation certificate.
- 2. Sheep or goats shipped by common carrier must be accompanied by either the license, a photocopy of license or carcass tag and, if more than 20 lbs., a donation certificate.
- Processed big game meat must be accompanied by carcass tag or, if donated, a certificate.
- 4. If you transport someone else's game, animals must be properly tagged, or you can be cited. The upper part of carcass tag must be kept by whoever killed the animal. Carry a list identifying each hunter and animal.

#### **DONATING GAME MEAT**

- Donation certificates are required for all donations. Certificates must contain names, addresses and telephone numbers of donor and recipient; donor's hunting license number; species and amounts donated; date of kill; donor's signature. The certificate can be a simple note; no special form is required. Certificate must stay with the meat until completely consumed.
- 2. A "like license" is a license for exactly the same species, sex, season and method of take as a donor's license.
- 3. Donor and recipient are subject to all bag and possession limits.
- **4.** Any amount of processed and packaged game meat can be donated to anyone, anywhere.
- 5. You can donate to someone without a "like license":
  - a. up to 20 lbs. of unprocessed meat, anywhere.
  - b. more than 20 lbs. of unprocessed meat, only at recipient's home.
- **6.** You can donate to someone with a "like license":
  - a. up to 20 lbs. of unprocessed meat, anywhere.
  - **b.** more than 20 lbs. of unprocessed meat, anywhere, only if:
  - (1) recipient's license is unfilled, and
  - (2) recipient's carcass tag is on the meat. This establishes recipient's claim to his/her portion of meat and voids his/her license. Donor's tag must remain with his/her portion.
  - (3) If the entire carcass is donated, donor's carcass tag and recipient's "like license" must be attached to carcass.

#### **TIPs PROGRAM**

TIPs rewards people who voluntarily provide information resulting in charging poachers. Awards can be a preference point for species of choice or an unlimited license for the species reported. Some limited licenses also may be available. TIPs licenses do not count toward annual bag and possession limits.

#### **WEAPONS RESTRICTIONS**

Colorado and federal laws prohibit people convicted of certain crimes, such as domestic violence, from possessing weapons, even for hunting. Check with the appropriate law enforcement agency to learn how these laws apply to you.

#### CHILD SUPPORT DELINQUENCY

The Colorado Child Support Enforcement Act requires your Social Security number to buy licenses. It is not displayed on licenses but is provided, when requested, to Child Support Enforcement authorities. Hunting and fishing licenses are not issued to those delinquent in child support.

#### **GROUPS**

Group applications are accepted for Rocky Mountain bighorn sheep and mountain goat licenses. Max. 2 per group. Submit applications separately. Colorado residents and nonresidents cannot apply on the same group application. Group applications are not accepted for desert bighorn sheep.

#### PREFERENCE POINTS

- One preference point is awarded to hunters who apply properly and are unsuccessful in drawing a license for a first-choice hunt code. Priority goes to whoever has the most points. Hunters who make an application error, including on first-choice hunt codes, do not get a point.
- **2.** Second, third and fourth-choices don't use or generate points.
- 3. The max. points you can accumulate for Rocky Mountain bighorn sheep or mountain goat are 3. If you have 3 preference points for bighorn sheep or mountain goat and you fail to draw a first-choice license, you will receive weighted preference for that species. Weighted preference increases your probability of drawing. If you are issued a first choice license or don't apply at least once during a five-year period, accumulated points are purged from your record.
- 4. Preférence points don't apply to desert bighorn sheep.
- **5.** Preference points are not transferable.
- **6.** Group application priority based on member with fewest points.
- 7. If unsuccessful for a first choice, your accumulated points will be listed on your refund or other choice license.
- **8.** If you are waiting 5 years to reapply for a bighorn ram license, you can apply for a bighorn ewe license. If you don't draw a ewe license, you won't get a point.
- 9. Active duty U.S. military stationed in Colorado but deployed outside Colorado are eligible, when they return here, to apply for a preference point for a limited license offered in this year's drawing.

#### PREFERENCE POINT HUNT CODE

Rocky Mountain bighorn sheep and mountain goat hunters (not desert bighorn) can apply for a preference point without losing points they already have. A special hunt code is provided in the hunt code section for each species. Entering the preference point hunt code as a first choice on your application automatically awards you a point. You can apply for a license as your second, third or fourth choice. You must pay the full cost of a license and meet all license requirements even if you are applying only for a point. If you apply for a point only, your money, minus the \$3 application fee, is refunded.

# Auction & Raffle Licenses

Special auction and raffle licenses are available for moose, deer, elk, bighorn sheep, mountain goat and pronghorn. The licenses allow one to hunt during extended seasons in any unit open to hunting the specific species. These licenses are offered by participating wildlife conservation organizations that return at least 75 percent of the proceeds to the DOW for research, management and education.

#### Take a chance at winning the hunt of a lifetime today!

For more information on purchasing raffle tickets for licenses or participating in auctions, visit the following websites:

#### **Bighorn Sheep and Mountain Goat**

Rocky Mountain Bighorn Society - www.bighornsheep.org

#### Moose

Safari Club International, Colorado Chapter - www.scicolorado.org Ducks Unlimited, Inc. Colorado - www.ducks.org/states/33/

#### Dee

The Mule Deer Foundation - www.muledeer.org Safari Club International, Colorado Chapter - www.scicolorado.org Colorado Mule Deer Association - coloradomuledeer.org

#### Elk

Rocky Mountain Elk Foundation - www.rmef.org Colorado Bowhunters Association - www.coloradobowhunting.org The Mule Deer Foundation - www.muledeer.org Colorado Wildlife Federation - www.coloradowildlife.org

#### Pronghorn

Colorado Bowhunters Association - www.coloradobowhunting.org Rocky Mountain Bighorn Society - www.bighornsheep.org The Mule Deer Foundation - www.muledeer.org



Mike Duplan, 2009 Colorado bighorn sheep raffle winne

Additional Information on the Auction and Raffle License Program:

www.wildlife.state.co.us/Hunting/Big Game/RaffleAuction.htm

#### **FILLING OUT YOUR APPLICATION**

- 1. Print in capital, block letters and stay within the boxes.
- 2. Do not cut or fold applications. Tear along perforations.
- 3. Use black ballpoint pen only. Photocopies not accepted.
- **4**. If you were mailed this brochure, your CID number may be on the address label above your name. Starting from left to right, enter the number.
- **5.** If you've never had a CID, leave that part blank. Fill out the rest of the form, including the shaded area. You will receive a CID number if you draw a license.
- **6.** Enter a first choice. You can list up to three more choices.
- 7. Enter your name, using capital letters. Enter as many letters as fit. Enter your birth date with four digits for the year.
- **8.** Fill in "Colorado Resident Since" boxes with the month (MM) and year (YYYY) you moved here. If you always have lived here, enter month and year of birth. Colorado military, enter 88 8888. One number per box.
- 9. You are encouraged to buy your annual habitat stamp before or when applying for a license. Licenses are **NOT** mailed until you meet the annual habitat stamp requirement. To avoid delays in receiving a license, buy your habitat stamp online or call 1-800-244-5613. You also can include \$5 for a stamp with your license fee when you apply. Put an X in this box if you are sending \$5 for a stamp.
- **10.** Only applications with the same CID number in the group application box are entered as a group. Group leaders must complete this section. If the leader has no CID, the leader must call the DOW to get a number. All group members must fill out their applications the same, using the same person as leader. Members must mail applications separately.
- 11. If you have preference points, mark an X in this box.
- **12.** If you were born on or after Jan.1, 1949, and have completed hunter education, put "X" in the box.
- 13. Your Social Security number is required to buy or apply for hunting licenses. The SSN is not displayed on licenses. You can contact the DOW directly with your SSN. If you already gave us your SSN, leave this section blank.
- 14. The "permission to provide" box allows us to give information from applications to entities offering hunting information, services and products. If you check this box and change your mind, cancel by writing DOW, 6060 Broadway, Denver, CO 80216, Attn: Call Center; e-mail wildlife.dowinfo@state.co.us; call (303) 297-1192; or visit a DOW office.
- **15.** Change your address online or use change of address form in this brochure. Mail the form separately by April 6 to the DOW. Don't mail it with the application.
- 16. Sign the application. Enter a daytime phone number.

#### **SUBMITTING YOUR APPLICATION**

- One application and check per envelope. Include cashier's check, personal check or money order made to Colorado Division of Wildlife.
   U.S. currency only. No cash. Applications and payments NOT accepted at DOW offices, including Denver. Applications are rejected if your check is returned by the bank. Prosecution may result
- **2.** Mail your check and application in a 4 1/2 by 9 1/2 inch envelope (standard commercial #10) to the address below. If you have a CID number, enter it on the check.
- Mail application and payment, postmarked on or before April 6, 2010. Midnight postmark acceptable.

Colorado Division of Wildlife ATTENTION: MOUNTAIN GOAT P.O. Box 173758 Denver, CO 80217-3758

Colorado Division of Wildlife ATTENTION: BIGHORN SHEEP P.O. Box 173757 Denver, CO 80217-3757

#### **REFUNDS**

- 1. To get a refund, you must relinquish your license and carcass tag before opening day of that season. License must be accompanied by a completed request form obtained at a DOW office or on our website. Requests must be postmarked before the season starts. If there isn't enough time to request a form, mail your license and carcass tag with a letter to the DOW. The envelope must be postmarked before the season starts and mailed to DOW, 6060 Broadway, Denver, 80216, attn: Refund Office.
- **2.** After a season starts, refund or preference point restorations are limited to extreme medical circumstances of licensee, death of the licensee or death of licensee's immediate family member.
- **3.** Refunds and preference point restorations are not considered more than 30 days after a season starts. This limit is extended for members of the U.S. military whose service prevented requesting a refund on time.
- 4. Refunds for unsuccessful drawing applications are issued by May 10, 2010. The \$3 application fee is not refunded. Preference points used in applying are not restored to your record if you return your license and obtain a refund. Points may be restored in lieu of a refund at licensee's request if the license is returned before the season opens.

#### **BUY AND APPLY ONLINE!**

- Colorado residents can apply for sheep and goat licenses online. Habitat stamps and unlimited licenses are also sold online at www.wildlife.state.co.us.
- To make orders over the phone please call, 1-800-244-5613. Credit cards accepted for phone or internet purchases.

## 2010 BIGHORN SHEEP LICENSES

## ROCKY MOUNTAIN BIGHORN SHEEP PREFERENCE POINT HUNT CODE

Entering the preference point hunt code as a first choice on your application automatically awards you a point. You must pay the full license cost even if just applying for a point. If you only apply for a point, your cost, minus the \$3 application fee, is refunded. You also can use your second choice to apply for a license. To apply for a Rocky Mountain bighorn sheep point, enter hunt code

S-P-999-99-P as a First Choice.

2010 BIGHORN ARCHERY - RESIDENT LICENSES					
UNIT	DATES	LICENSES	HUNT CODE		
S06, S46	Nov. 10 - Nov. 30	1 Ram	S-M-S06-O1-A		
S09	Aug. 7 - Aug. 31	9 Ram	S-M-S09-O1-A		
S12	Aug. 7 - Aug. 31	9 Ram	S-M-S12-O1-A		
S20	Aug. 7 - Aug. 31	2 Ram	S-M-S20-O1-A		
	Aug. 1 - Aug. 16	5 Ram	S-M-S32-O1-A		
S32 Except within 1/4 mile N of US 6 and I-	Aug. 19 - Sept. 3	6 Ram	S-M-S32-O2-A		
70 or within 1/4 mile of US 40	Sept. 6 - Sept. 21	5 Ram	S-M-S32-O3-A		
	Sept. 6 - Sept. 21	4 Ewe	S-F-S32-O3-A		
	Oct. 17 - Oct. 31	1 Ram	S-M-S34-O1-A		
S34	Oct. 17 - Oct. 31	1 Ewe	S-F-S34-O1-A		
	Dec. 1 - Dec. 15	1 Ram	S-M-S34-O2-A		
S35	Aug. 7 - Aug. 31	4 Ram	S-M-S35-O1-A		
\$37	Sept. 7 - Oct. 10	1 Ram	S-M-S37-O1-A		
S38	Dec. 1 - Dec. 31	1 Ram	S-M-S38-O1-A		
S44	Sept. 1 - Oct. 6	4 Ram	S-M-S44-O1-A		
S49	Aug. 7 - Aug. 31	4 Ram	S-M-S49-O1-A		
S51	Aug. 7 - Aug. 26	2 Ram	S-M-S51-O1-A		
S54 Valid in area bounded on N by N boundary of T50N; on E by Colo 135; on S by Gunnison River, Blue Mesa Res and Mor- row Point Res; on W by Curecanti Ck.	Aug. 1 - Aug. 25	1 Ram	S-M-S54-O1-A		
S57	Sept. 7 - Sept. 10	2 Ram	S-M-S57-O1-A		
337	Sept. 7 - Sept. 10	1 Ewe	S-F-S57-O1-A		

2010 BIGHORN ARCHERY - NONRESIDENT LICENSES					
UNIT	DATES	LICENSES	HUNT CODE		
S09	Aug. 7 - Aug. 31	1 Ram	S-M-S09-O1-A		
S12	Aug. 7 - Aug. 31	1 Ram	S-M-S12-O1-A		
S32 Except within 1/4 mile N of US 6 and I- 70 or within 1/4 mile of US 40	Aug. 1 - Aug. 16	1 Ram	S-M-S32-O1-A		
S35	Aug. 7 - Aug. 31	1 Ram	S-M-S35-O1-A		
S44	Sept. 1 - Oct. 6	1 Ram	S-M-S44-O1-A		
S49	Aug. 7 - Aug. 31	1 Ram	S-M-S49-O1-A		

2010 BIG	HORN RIFLE -	RESIDENT	LICENSES
UNIT	DATES	LICENSES	HUNT CODE
S01, S18, S40	Sept. 7 - Oct. 10	1 Ram	S-M-S01-O1-R
	Aug. 2 - Aug. 16	1 Ram	S-M-S03-O1-R
	Aug. 19 - Sept. 6	2 Ram	S-M-S03-O2-R
S03	Sept. 1 - Sept. 12	2 Ewe	S-F-S03-O2-R
	Sept. 8 - Oct. 10	2 Ram	S-M-S03-O3-R
	Sept. 15 - Oct. 10	3 Ewe	S-F-S03-O3-R
	Aug. 2 - Aug. 16	2 Ram	S-M-S04-O1-R
	Aug. 19 - Sept. 6	1 Ram	S-M-S04-O2-R
S04	Sept. 1 - Sept. 12	2 Ewe	S-F-S04-O2-R
	Sept. 8 - Oct. 10	2 Ram	S-M-S04-O3-R
	Sept. 15 - Oct. 10	2 Ewe	S-F-S04-O3-R
004	Sept. 7 - Sept. 21	2 Ram	S-M-S06-O1-R
S06	Sept. 24 - Oct. 8	2 Ram	S-M-S06-O2-R
S07	Sept. 7 - Oct. 10	2 Ram	S-M-S07-O1-R
S08	Sept. 7 - Oct. 10	3 Ram	S-M-S08-O1-R
	Sept. 7 - Oct. 10	7 Ram	S-M-S09-O1-R
S09	Sept. 13 - Oct. 10	1 Ewe	S-F-S09-O1-R
S10	Sept. 7 - Oct. 10	1 Ram	S-M-S10-O1-R
S11	Sept. 7 - Oct. 10	6 Ram	S-M-S11-O1-R
S12	Sept. 7 - Oct. 10	5 Ram	S-M-S12-O1-R
S13	Sept. 7 - Oct. 10	2 Ram	S-M-S13-O1-R
	Sept. 7 - Oct. 10	4 Ram	S-M-S15-O1-R
S15	Sept. 18 - Oct. 10	1 Ewe	S-F-S15-O1-R
	Sept. 7 - Oct. 10	3 Ram	S-M-S16-O1-R
S16	Sept. 18 - Oct. 10	2 Ewe	S-F-S16-O1-R
S17	Sept. 7 - Oct. 10	6 Ram	S-M-S17-O1-R
*\$19	Sept. 7 - Oct. 10	1 Ram	S-M-S19-O1-R
S20	Sept. 7 - Oct. 10	1 Ram	S-M-S20-O1-R
	Sept. 7 - Oct. 10	4 Ram	S-M-S21-O1-R
S21	Sept. 18 - Oct. 10	2 Ewe	S-F-S21-O1-R
S22	Sept. 7 - Oct. 10	2 Ram	S-M-S22-O1-R
S23, S27	Sept. 7 - Oct. 10	2 Ram	S-M-S23-O1-R
\$25	Sept. 7 - Oct. 10	2 Ram	S-M-S25-O1-R
020	Sept. 7 - Oct. 10	3 Ram	S-M-S28-O1-R
S28	Sept. 18 - Oct. 10	1 Ewe	S-F-S28-O1-R
S29	Sept. 7 - Oct. 10	1 Ram	S-M-S29-O1-R
S30	Sept. 7 - Oct. 10	1 Ram	S-M-S30-O1-R
S31	Sept. 7 - Oct. 10	3 Ram	S-M-S31-O1-R
031		3 Kaiii	
	Sept. 24 - Oct. 3	6 Ram	S-M-S32-O1-R
\$32	Sept. 24 - Oct. 3	3 Ewe	S-F-S32-O1-R
Except within 1/4 mile N of I-70 or within 1/4 mile of US 6 and US 40	Oct 6 Oct 15	6 Dam	S M S22 O2 P
	Oct. 6 - Oct. 15	6 Ram	S-M-S32-O2-R
	Oct. 6 - Oct. 15	2 Ewe	S-F-S32-O2-R
S33	Sept. 7 - Oct. 10	2 Ram	S-M-S33-O1-R
333	Sept. 18 - Oct. 10	2 Ewe	S-F-S33-O1-R
S35	Sept. 7 - Oct. 10	1 Ram	S-M-S35-O1-R
S39	Sept. 7 - Oct. 10	1 Ram	S-M-S39-O1-R
*S19 borders Rocky Mtn	National Park. Sheep may	be in park during h	unting season.

## 2010 BIGHORN SHEEP LICENSES

2010 BIG	HORN RIFLE	- RESIDENT	LICENSES
UNIT	DATES	LICENSES	HUNT CODE
S41	Sept. 7 - Oct. 10	1 Ram	S-M-S41-O1-R
S44	Oct. 7 - Oct. 20	3 Ram	S-M-S44-O1-R
S47 Valid N & W of Chaffee CR 175 & Fremont CR 2	Sept. 7 - Oct. 10	1 Ram	S-M-S47-O1-R
<b>S47</b> Valid S & E of Chaffee CR 175 & Fremont CR 2	Sept. 7 - Oct. 10	2 Ram	S-M-S47-S1-R
S49	Sept. 7 - Oct. 10	2 Ram	S-M-S49-O1-R
S50	Sept. 7 - Oct. 10	2 Ram	S-M-S50-O1-R
S51	Aug. 27 - Sept. 15	2 Ram	S-M-S51-O1-R
331	Sept. 16 - Oct. 5	2 Ram	S-M-S51-O2-R
S51 West of Hwy 12 only	Oct. 9 - Oct. 22	4 Ewe	S-F-S51-O1-R
S53	Sept. 7 - Oct. 10	1 Ram	S-M-S53-O1-R
055	Sept. 18 - Oct. 10	2 Ewe	S-F-S53-O1-R
S54 Valid in area bounded on N by Gunnison CR12 (KeblerPass Rd); on E by Colo 135; on S by N boundary of T50N; on W by Curecanti Ck and Coal Ck.	Sept. 7 - Oct. 10	1 Ram	S-M-S54-O1-R
S59	Sept. 7 - Oct. 10	2 Ram	S-M-S59-O1-R
S60	Sept. 7 - Oct. 10	3 Ram	S-M-S60-O1-R
<b>S61</b> Chancellor Ranch STL Only - Youth Only	Dec. 1 - Dec. 31	1 Ewe	S-F-S61-K1-R
S61	Dec. 1 - Dec. 31	3 Ram	S-M-S61-O1-R
<b>S65</b> Trinchera Ranch Only	Jan. 8 - Jan. 16	9 Ewe	S-F-S65-O1-R
S66	Sept. 11 - Oct. 15	5 Ram	S-M-S66-O1-R
S67	Sept. 7 - Oct. 10	1 Ram	S-M-S67-O1-R
\$68	Sept. 7 - Oct. 10	2 Ram	S-M-S68-O1-R
S69	Sept. 7 - Oct. 10	1 Ram	S-M-S69-O1-R
S71	Sept. 7 - Oct. 10	1 Ram	S-M-S71-O1-R
S73	Sept. 7 - Oct. 10	1 Ram	S-M-S73-O1-R
S74	Sept. 14 - Oct. 14	2 Ram	S-M-S74-O1-R

2010 BIG	HORN RIFLE -	NONRESIDE	NT LICENSES
UNIT	DATES	LICENSES	HUNT CODE
S03	Aug. 2 - Aug. 16	1 Ram	S-M-S03-O1-R
303	Sept. 1 - Sept. 12	1 Ewe	S-F-S03-O2-R
S04	Aug. 19 - Sept. 6	1 Ram	S-M-S04-O2-R
S09	Sept. 7 - Oct. 10	1 Ram	S-M-S09-O1-R
S11	Sept. 7 - Oct. 10	1 Ram	S-M-S11-O1-R
S12	Sept. 7 - Oct. 10	1 Ram	S-M-S12-O1-R
S15	Sept. 7 - Oct. 10	1 Ram	S-M-S15-O1-R
313	Sept. 18 - Oct. 10	1 Ewe	S-F-S15-O1-R
S17	Sept. 7 - Oct. 10	1 Ram	S-M-S17-O1-R
S22	Sept. 7 - Oct. 10	1 Ram	S-M-S22-O1-R
S31	Sept. 7 - Oct. 10	1 Ram	S-M-S31-O1-R
\$32 Except within 1/4 mile N of I-70 or	Sept. 24 - Oct. 3	1 Ram	S-M-S32-O1-R
within 1/4 mile of US 6 and US 40	Oct. 6 - Oct. 15	1 Ewe	S-F-S32-O2-R
S53	Sept. 7 - Oct. 10	1 Ram	S-M-S53-O1-R
S60	Sept. 7 - Oct. 10	1 Ram	S-M-S60-O1-R

2010 BIGHORN RIFLE - NONRESIDENT LICENSES					
UNIT DATES LICENSES HUNT CODE					
<b>S65</b> Trinchera Ranch Only	Jan. 8 - Jan. 16	1 Ewe	S-F-S65-O1-R		
S66	Sept. 11 - Oct. 15	1 Ram	S-M-S66-O1-R		
S73	Sept. 7 - Oct. 10	1 Ram	S-M-S73-O1-R		

2010 BIGHORN RANCHING FOR WILDLIFE						
Colorado Residents only. RFW hunting rules are different for each ranch. Read ranch rules before applying. Rules found at <a href="www.wildlife.state.co.us">www.wildlife.state.co.us</a>						
RANCH/UNIT	RANCH/UNIT DATES LICENSES HUNT CODE					
Purgatoire Ranch, Main Ranch Unit S61 Nov. 16 - Dec. 15 1 Ram S-M-S61-W						

#### **DESERT BIGHORN SHEEP**

Rams must be 1/2 curl or longer.

2010 DESERT BIGHORN RIFLE - RESIDENT LICENSES				
UNIT	DATES	LICENSES	HUNT CODE	
S56	Nov. 1 - Nov. 30	4 Ram	C-M-S56-O1-R	
S62	Nov. 1 - Nov. 30	3 Ram	C-M-S62-O1-R	
S63, S64	Nov. 1 - Nov. 30	2 Ram	C-M-S63-O1-R	

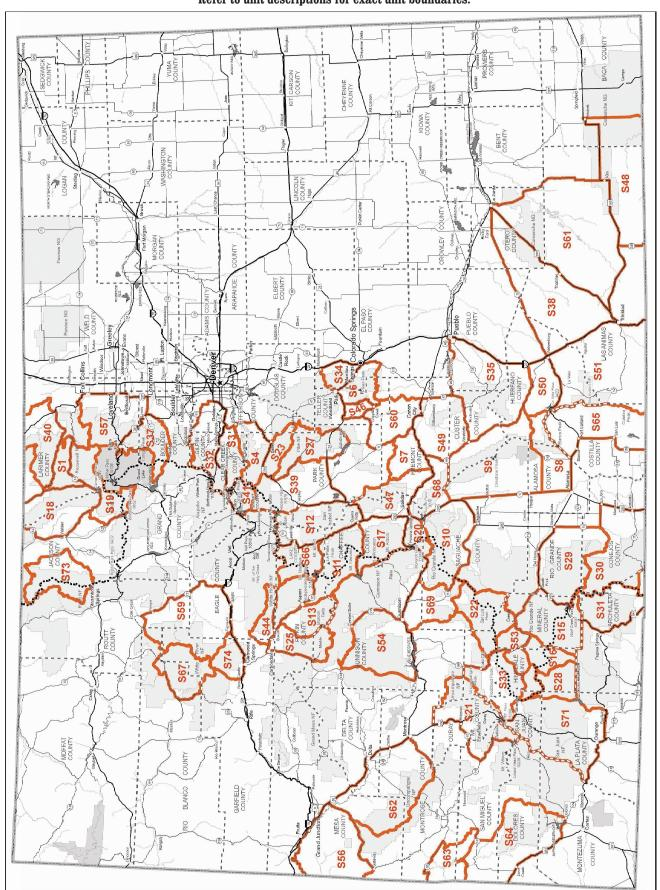
2010 DESERT BIGHORN RIFLE - NONRESIDENT LICENSES				
UNIT	DATES	LICENSES	HUNT CODE	
S56	Nov. 1 - Nov. 30	1 Ram	C-M-S56-O1-R	



## 2010 BIGHORN SHEEP UNITS

Map boundaries are approximate due to limited space. This map is provided only to give a general idea of unit locations.

Refer to unit descriptions for exact unit boundaries.



## 2010 MOUNTAIN GOAT LICENSES

#### **MOUNTAIN GOATS**

#### PREFERENCE POINT HUNT CODE

Entering the preference point hunt code as a first choice on your application automatically awards you a point. You must pay the full license cost even if just applying for a point. If you only apply for a point, your cost, minus the \$3 application fee, is refunded. You also can use your second choice to apply for a license. To apply for a mountain goat point, enter hunt code **G-P-999-99-P** as a **First Choice**.

2010 MOUNTAIN GOAT ARCHERY - RESIDENT LICENSES					
UNIT DATES LICENSES HUNT CODE					
G05	Sept. 7 - Oct. 31	11	G-E-G05-O1-A		
G08	Sept. 7 - Oct. 10	2	G-E-G08-O1-A		
G14	Sept. 7 - Oct. 10	5	G-E-G14-O1-A		

2010 MOUNTAIN GOAT ARCHERY - NONRESIDENT LICENSES			
UNIT	DATES	LICENSES	HUNT CODE
G05	Sept. 7 - Oct. 31	1	G-E-G05-O1-A

2010 MOUNTAIN GOAT RIFLE - RESIDENT LICENSES			
UNIT	DATES	LICENSES	HUNT CODE
G01	Sept. 7 - Oct. 10	4 Either-Sex	G-E-G01-O1-R
G02	Sept. 7 - Oct. 10	13 Either Sex	G-E-G02-O1-R
G03	Sept. 7 - Oct. 10	13 Either Sex	G-E-G03-O1-R
604	Sept. 20 - Oct. 1	7 Either Sex	G-E-G04-O1-R
G04 Weekdays Only	Oct. 4 - Oct. 15	7 Either Sex	G-E-G04-O2-R
weekdays Omy	Oct. 18 - Oct. 29	7 Either Sex	G-E-G04-O3-R
G05*	Sept. 18 - Oct. 31	2 Either Sex	G-E-G05-O1-R
G06	Sept. 7 - Oct. 7	9 Either Sex	G-E-G06-O1-R
	Sept. 7 - Sept. 17	7 Either Sex	G-E-G07-O1-R
G07	Sept. 20 - Oct. 1	6 Either Sex	G-E-G07-O2-R
Weekdays Only	Oct. 4 - Oct. 15	6 Either Sex	G-E-G07-O3-R
	Oct. 18 - Oct. 29	7 Either Sex	G-E-G07-O4-R
G09	Sept. 7 - Oct. 10	2 Either Sex	G-E-G09-O1-R
G11	Sept. 7 - Oct. 10	3 Either Sex	G-E-G11-O1-R
G12	Sept. 7 - Oct. 7	7 Either Sex	G-E-G12-O1-R
G13	Sept. 7 - Oct. 23	13 Either Sex	G-E-G13-O1-R
G13	Sept. 24 - Oct. 10	13 Either Sex	G-E-G13-O2-R
	Sept. 7 - Sept. 17	4 Either Sex	G-E-G15-O1-R
	Sept. 7 - Sept. 17	2 Female	G-F-G15-O1-R
	Sept. 20 - Oct. 1	3 Either Sex	G-E-G15-O2-R
G15	Sept. 20 - Oct. 1	1 Female	G-F-G15-O2-R
Weekdays Only	Oct. 4 - Oct. 15	3 Either Sex	G-E-G15-O3-R
	Oct. 4 - Oct. 15	1 Female	G-F-G15-O3-R
	Oct. 18 - Oct. 29	3 Either Sex	G-E-G15-O4-R
	Oct. 18 - Oct. 29	1 Female	G-F-G15-O4-R
	Sept. 7 - Sept. 17	2 Either Sex	G-E-G16-O1-R
G16	Sept. 7 - Sept. 17	2 Female	G-F-G16-O1-R
Weekdays Only	Sept. 20 - Oct. 1	2 Either Sex	G-E-G16-O2-R
	Sept. 20 - Oct. 1	2 Female	G-F-G16-O2-R

\*G5: License is only valid in those portions of G5 N of Ten Mile and Trinity Creeks and W of Animas River to minimize mountain goat dispersal into those areas.

2010 MOUNTAIN GOAT RIFLE - RESIDENT LICENSES			
UNIT	DATES	LICENSES	HUNT CODE
<b>G16</b> Weekdays Only	Oct. 4 - Oct. 15	2 Either Sex	G-E-G16-O3-R
	Oct. 4 - Oct. 15	3 Female	G-F-G16-O3-R
	Oct. 18 - Oct. 29	3 Either Sex	G-E-G16-O4-R
	Oct. 18 - Oct. 29	2 Female	G-F-G16-O4-R
<b>G17</b> G17 Unit managed for low population objective	Sept. 7 - Sept. 23	5 Either Sex	G-E-G17-O1-R
	Sept. 24 - Oct. 10	5 Either Sex	G-E-G17-O2-R

2010 MOUNTAIN GOAT RIFLE - NONRESIDENT LICENSES			
UNIT	DATES	LICENSES	HUNT CODE
G02	Sept. 7 - Oct. 10	1 Either Sex	G-E-G02-O1-R
G03	Sept. 7 - Oct. 10	1 Either Sex	G-E-G03-O1-R
G04	Sept. 20 - Oct. 1	1 Either Sex	G-E-G04-O1-R
Weekdays Only	Oct. 4 - Oct. 15	1 Either Sex	G-E-G04-O2-R
Weekdays omy	Oct. 18 - Oct. 29	1 Either Sex	G-E-G04-O3-R
G06	Sept. 7 - Oct. 7	1 Either Sex	G-E-G06-O1-R
G07	Sept. 20 - Oct. 1	1 Either Sex	G-E-G07-O2-R
Weekdays Only	Oct. 4 - Oct. 15	1 Either Sex	G-E-G07-O3-R
G12	Sept. 7 - Oct. 7	1 Either Sex	G-E-G12-O1-R
G13	Sept. 7 - Oct. 23	2 Either Sex	G-E-G13-O1-R
G13	Sept. 24 - Oct. 10	2 Either Sex	G-E-G13-O2-R
<b>G15</b> Weekdays Only	Oct. 4 - Oct. 15	1 Either Sex	G-E-G15-O3-R
G16	Sept. 7 - Sept. 17	1 Either Sex	G-E-G16-O1-R
Weekdays Only	Sept. 20 - Oct. 1	1 Female	G-F-G16-O2-R
G17 Unit managed for low population	Sept. 7 - Sept. 23	1 Either Sex	G-E-G17-O1-R
objective	Sept. 24 - Oct. 10	1 Either Sex	G-E-G17-O2-R

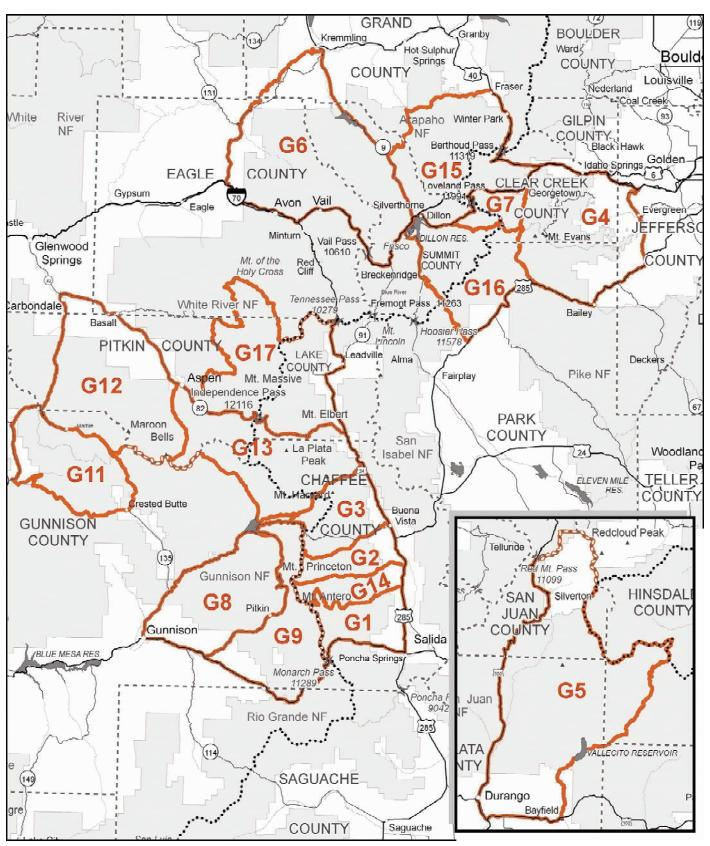


Moutain Goat by © Allen Thornton

## 2010 MOUNTAIN GOAT UNITS

Map boundaries are approximate due to limited space. This map is provided only to give a general idea of unit locations.

Refer to unit descriptions for exact unit boundaries.



#### **BIGHORN SHEEP** UNIT DESCRIPTIONS

Abbreviations:

Ck = CreekCo = County Colo = Colorado CR = County Road Div = Divide  $\mathbf{Dr} = \mathbf{Drive}$ E = East I-70 = Interstate 70 NF = National Forest Fk = ForkI-25 = Interstate 25 NE = Northeast N = NorthNW = NorthwestNM = New Mexico  $\mathbf{Pk} = \text{Peak}$  $\mathbf{Pt} = \mathbf{Point}$ Rd = Road**Riv** = River **SE** = Southeast Tr = Trail SW = Southwest Res = Reservoir S = South US = U.S.Highway USFS = U.S.Forest Service UT = Utah

 $\mathbf{W} = \text{West}$ WY = WyomingRMNP = Rocky Mountain National Park Each unit consists of land in county in parentheses.

UNITS S38, S48, S50, S51, S61: Legal rams are on private land in parts of S38, S50, S51 and S61

S1 - (Larimer) bounded on N by Larimer Co Rd 80C and Deadman-Red Feather Rd; on E by Larimer Co Rd 68C (Boy Scout Ranch Rd) and Elkhorn Ck; on S by Colo 14; and on W by Laramie Riv Rd.

S3 - (Clear Creek, Jefferson, Park) bounded on N by I-70; on E by Colo 74; on S by Bear Ck, Beartrack Ck, Tumbling Ck, and line from head of Tumbling Ck to junction of USFS Trs 603 and 602, USFS Tr 603, and boundary between Pike and Arapaho NF; and on W by Continental Div. S4 - (Clear Creek, Park, Jefferson) bounded on N by N boundary of Pike NF, USFS Tr 603, line from USFS Trs 603 and 602 to head of Tumbling Ck, Tumbling Ck, Beartrack Ck and Bear Ck; on E by CR 73; on E and S by US 285; on S by N Fk of S Platte Riv; and on W by Continental Div. S6 - (Teller, El Paso) bounded on N by US 24; on E by I-25 and Colo 115; on S by Gold Camp Rd

and Rock Ck; and on W by Colo 67.

S7 - (Fremont) bounded on N by Fremont CR 2; on E by Colo 9; on S by US 50; and on W by Fremont CR 12.

S8 - (Alamosa, Huerfano) bounded on N by Sixmile Lane, USFS Tr 883, USFS Rd 583 (Mosca Pass) and Huerfano CRs 583, 581, 580 and 550; on E by Huerfano Co Rds 570 and 572 (Pass Creek Rd); on S by Huerfano-Costilla and Costilla-Alamosa Co lines and US 160; and on W by

89 - (Saguache, Alamosa, Custer, Huerfano) bounded on N by Saguache CR LL 57, USFS Rd 970 (Hayden Pass Rd), and Fremont-Saguache and Fremont-Custer Co lines; on E by Colo 69; on S by

Huerfano CR 583, 581, 580 and 550, USFS Rd 583, Mosca Pass, USFS Tr 883 and Sixmile Lane; and on W by Colo 17 and US 285.

S10 - (Saguache, Chaffee, Gunnison) bounded on N by US 50 and Marshall Pass Rd (USFS Rd 243); on E by US 285; on S by Colo 114; and on W by USFS Rd 803 (Meyers G and Gismo Ck Rd), Razor Ck and Saguache CR 14 PP and Gunnison Co Rd 45 (Doyleville Cutoff Rd).

S11 - (Chaffee, Pitkin, Gunnison, Lake) bounded on N by Colo 82; on E by US 24; on S by Chaffee CR 306 and Cottonwood Pass Rd (USFS Rd 209); and on W by the Taylor River, the North Fork Taylor River, USFS Tr 761 and USFS Rd 123.

S12 - (Lake, Chaffee, Park) bounded on N by Continental Div; on E by Colo 9 and US 285; on S by US 285; and on W by US 24.

S13 - (Pitkin) bounded on N and E by Roaring Fk Riv, USFS Rds 123 and 761; on S by Gunnision-Pitkin Co Line; and on W by Roaring Fk Riv-Crystal Riv Div and Capitol Ck.

S15 - (Hinsdale, Mineral, Rio Grande) bounded on N by Rio Grande River; on E by Colo 149, US 160 and the Continental Div; on S by USFS 667, Mineral-Archuleta and Hinsdale-Archuleta Co lines Wildle The Charles lines; W by Piedra Riv, Middle Fk of Piedra Riv, Middle Trout Ck, W Trout Ck and Trout Ck. **S16** - (Hinsdale, Mineral) bounded on N by Rio Grande River; on E by Trout Ck, W Trout Ck and Middle Fork of Trout Ck, the Middle Fork of the Piedra River and the Piedra River; on S by the

Hinsdale/Archuleta Co Line; on W by Weminuche Ck, USFS Tr 539, Los Pinos River and N Fork Pinos River and the Rio Grande Reservoir/Squaw Ck Div.

S17 - (Chaffee, Gunnison) bounded on N by Chaffee CR 306 (Cottonwood Ck Rd) and Cottonwood Pass Rd (USFS Rd 209); on E by US 24 and 285; on S by US 50; and on W by Gunnison-Chaffee Co line, Middle Willow Ck, Willow Ck, and Taylor Riv.

S18 - (Jackson, Larimer) bounded on N by WY; on E by Larimer CR 103 (Laramie Riv Rd); on S by Colo 14; and on W by Colo 125 and Colo 127. S19 - (Larimer, Jackson, Grand) bounded on N by Colo 14; on E by Larimer CR 63E (Pingree

Park Rd), Larimer, Jackson, Grand Jounited on In by Colo 14; On E. by Larimer CR OSE (Filipper Park Rd), Larimer Co Rd 44H (Buckhorn Rd), the divide between Pennock Ck and Elk Ck, USFS Tr 928 (Signal Mountain Trail), and 980 (Stormy Peaks Trail); on S by RMNP, USFS Rds 120.4 (N Supply Jeep Rd) and 120 (Kawuneechee Rd), N Supply Tr, USFS Tr 118 (Blue Ridge Tr), Lost Lake Tr, USFS Rds 107 (Lost Lake Rd); and on W by Colo 125 and Jackson CR 27 (Rand-Gould Rd).

S20 - (Gunnison, Chaffee, Saguache) bounded on N by US 50, on E by US 285, on S by Marshall Paces Rd; and on W by US 50. Pass Rd; and on W by US 50.

Pass Rd; and on W by US 50.

\$21 - (Ouray, Gunnison, San Miguel, Hinsdale) bounded on N by Colo 62 US 550, Ouray-Montrose Co Line and Ouray-Gunnison Co Line to the Uncompahgre National Forest line and the Uncompahgre NF line to Big Blue Ck; on E and S by Big Blue Ck to Uncompahgre Peak, the Uncompahgre-Animas River div, the Ouray-Hinsdale Co line, Engineer Mountain, the Uncompahgre-Lake Fork-Animas River div, the San Miguel-San Juan and San Miguel-Dolores Co lines, and Lizard Head Pass; and on W by Colo 145 and US 62.

\$22 - (Hinsdale, Mineral, Saguache) bounded on N by USFS Rd 788 and Hinsdale Co Rds 5, 15, and 45, Saguached Co Rd KK-14, and USFS Rd 788 (Los Pinos Pass Rd); on E by Continental Div

and 45, Saguached Co Rd RN-14, and USFS Rd 786 (Los Pinos Pass Rd); on E by Continental Div and USFS Rd 787, and the La Garita Wilderness Boundary; on S by, USFS Trs 787 (La Garita Stock Driveway), 790, 789 and 801, and Rio Grande; and on W by Colo 149 (Spring Creek Pass) USFS Rd 507, USFS Trs 803, 787, and 473. S23 - (Park, Jefferson) bounded on N by US 285; on N and E by Park Co Rd 68, USFS Rds 543 and 560, on S by USFS Rd 545, USFS Tr 609, Park CR 56 and USFS Rd 56 (Lost Park Rd); and on W

\$25 - (Pitkin, Gunnison, Eagle) bounded on N by Roaring Fk Riv; on E by Capitol Ck and Roaring Fk Riv-Crystal Riv Div; on S by Crystal Riv-Gunnison Riv Div; and on W by Crystal Riv-Gunnison Riv Div and by Colo 133.

S27 - (Park, Jefferson) bounded on N by Park CR 56, USFS Rd 56 (Lost Park Rd), USFS Tr 609 and USFS Rd 560; on E by USFS Rd 211 (Matukat Rd), Park Co Rd 77, US 24; on S by the S Platte River, Park Co Rds 59, 592, and 23, USFS 234 and Park Co Rd 77; and on W by US 285.

\$28 - (Hinsdale, La Plata, San Juan) N by Continental Div; on E by North Fork Los Pinos River, Los Pinos River, USFS Tr 539 from Divide Lakes, and Weminuche Ck; on S by the Hinsdale-Archuleta Co line, East Creek and the Los Pinos River; on W by Vallecito Reservoir (east shoreline) and Vallecito Ck.

S29 - (Conejos, Mineral, Rio Grande) bounded on N by US 160; on E by Colo 15; on S by USFS Rds 255, 240 and 259, USFS Tr 706, USFS Rds 260, 250 and 380; and on W by Continental Div. S30 - (Archuleta, Conejos, Mineral, Rio Grande) bounded on N by USFS Rds 380, 250 and 260, USFS Tr 706, USFS Rds 259, 240 and 255 and Colo 15; on E by US 285; on S by NM and Rio Grande NF; and on W by Continental Div.

 $\bf S31$  - (Archuleta, Conejos, Rio Grande) bounded on N by Mineral-Archuleta Co line and USFS Rd 667; on E by Continental Div; on S by NM; and on W by US 84 and US 160.

\$32 - (Clear Creek, Jefferson, Gilpin and Boulder) bounded on N and E by USFS 149 (Rollins Pass Rd), Gilpin Co Rd 16 (Tolland Rd), Colo 119, and Colo 72; on S by I-70; and W by the Continental Div.

\$33 - (Hinsdale, San Juan) bounded on N by Gunnison-Hinsdale Co line; on E by Colo 149; on S by North Clear Creek, USFS Tr 821 from North Clear Creek to Lost Trail Creek, and Lost Trail Creek; on S by the Rio Grande River, Stoney Gulch, Cunningham Ck and Colo 110; and on W by US 550, the Ouray-San Juan Co line, the Uncompangre-Upper Gunnison River Div and Big Blue

S34 - (El Paso, Teller) bounded on N by USFS Rds 393, 300 and 320; on E by I-25; and on S and W by US 24 to Woodland Park.

 $\dot{S}$ 35 - (Pueblo, Huerfano, Custer) bounded on N by Colo 96; on E by I-25; on S by Huerfano River; and on S and W by Colo 69.

\$37 - (Boulder, Grand, Larimer) bounded on N and E by RMNP, and US 36; on S by Boulder CRs 94, 81, 106 and 95 (Lefthand Canyon Dr), Colo 72 (Peak to Peak Hwy), Boulder CR 102 (Brainard Lake Rd) USFS Tr 907 (Pawnee Pass Tr) and USFS Tr 1 (Cascade Ck Tr); and on W by USFS Rd 125 and USFS Tr 102 (Knight Ridge Tr) and RMNP boundary.

S38 - (Huerfano, Pueblo, Otero, Las Animas) bounded on N by Colo 10 and US 50; on E and S by US 350; and on W by I-25.

\$39-(Park, Summit) bounded on N by the Swan River Rd (Summit Co Rd 6), USFS Rd 6, the Continental Div and North Fork of South Platte Riv; on E by US 85, Park Co Rds 77 and 23 (Turner Gulch Rd or USFS Rd 234); on S by US 24; and on W by US 285 and Colo 9.

\$40 - (Larimer) bounded on N by Larimer CRs 59 and 80C (Cherokee Park Rd), Wyoming state line; on E by Larimer Co Rd 37, South Branch Boxelder Creek, Boxelder Ck, Larimer Co Rd 19: on S by Larimer Co Rd 80 and US 287; and on S and W by Larimer CRs 74E and 162 (Red

Feather Lakes-Deadman Rd).

\$41- (Summit) bounded on N by I-70; on E by Continental Div; on S by Swan River Rd (Summit Co Rd 6) and USFS Rd 6; and on W by Colo 9 and US 6.

\$44- (Garfield, Eagle, Pitkin) bounded on N by USFS Tr 514 (Red Table Div Rd) and USFS Tr 1870; on E by Crooked Ck Pass Rd (USFS Rd 400); on S by Fryingpan Riv, and Roaring Fork River; and on W by Garfield CR 100 and Cottonwood Pass Rd.

846 - (Teller) bounded on N by US 24, on E and S by Colo 67; and on W by Teller CR 1.

847 - (Chaffee, Fremont, Park) bounded on N by US 24; on E by Kaufman Ridge, Badger Ck and Fremont CRs 2 and 12; and on S by the Arkansas River and South Arkansas River; and on W by US 285 and 24. NOTE: Hunt code S-M-847-01-R valid N & W of Chaffee CR 175 & Fremont CR 2. Hunt code S-M-847-S1-R valid S & E of Chaffee CR 175 & Fremont CR 2.

\$48 - (Baca, Las Animas) bounded on N by US 160; on E by Baca CR 13 (Pritchett Grade Rd); on S by Colorado-New Mexico state line; and on W by Colo 389.
\$49 - (Custer, Fremont) bounded on N by US 50; on E by Colo 67; on S by Colo 96; and on W by

Colo 69.

S50 - (Huerfano, Costilla) bounded on N by Huerfano Co Rd 550, Colo 69 and Huerfano Riv; on

E by I-25; on S by US 160; and on W by Pluertano Co Rd 550, Colo 69 and Huerfano Riv; on E by I-25; on S by US 160; and on W by Pass Creek Rd.

S51 - (Huerfano, Costilla, Las Animas) bounded on N by US 160; on E by I-25; on S by NM; and on W by Huerfano-Costilla Co line and farther S by Sangre de Cristo Div (Culebra Mountain Range).

853 - (Mineral, Hinsdale) bounded on N North Clear Creek, Colo 149, and USFS Trs 473 and 787; on E by USFS Trs 803 and 507; on S by Colo 149 and Rio Grande; on W by Lost Tr Ck.

\$54 - (Gunnison) bounded on N by Gunnison CR 12; on E by Colo 135; on S by US 50, Gunnison Riv, Blue Mesa Res and Colo 92; and on W by Curecanti Ck, Curecanti Pass and Coal Creek.
\$56 - (Mesa) bounded on N by Colo Riv and US 50; on E by US 50; on E and S by Colo 141 and Solo - (Irisa) pounded on N by UT.

S57 - (Larimer, Boulder) bounded on N by Larimer CRs 44H (Buckhorn Rd), Stove Prairie Rd

(Larimer Co Rd 27), Larimer Co Rds 52E (Rist Canyon Rd) and 54G; on E by US 287; on S by Colo 66, and US 36; and on W by RMNP, USFS Trs 980 (Stormy Peaks Trail) and 928 (Signal Mountain Trail) and div between Pennock Ck and Elk Ck.

S59 - (Rio Blanco, Eagle, Garfield, Routt) bounded on N by USFS Trs 1103, 1116, and 1117, USFS Rds 959 and 16, Rout Co Rds 132 and 15; on E by Colo 131; on S by Eagle Riv, Colorado Riv and Deep Ck; and on W by Colorado Riv-White Riv Div and White River - Yampa River Div.

S60 - (Teller, Fremont, Park) bounded on N by Park CRs 59 and 102 and Teller CRs 112, 11 and 1; on E by Colo 67, Teller CR 86 and Fremont CR 67; on S by US 50; and on W by Colo 9. **S61** - (Otero, Bent, Las Animas) bounded on N by US 50; on E by Colo 109; on S by US 160; and

on W by US 350.

S62 - (Delta, Mesa, Montrose, Ouray) bounded on N by Colo 141; on E by Colo 50 and 550; on S by Colo 90; and on W by USFS Rd 402 (Divide Rd).

S63 - (Montrose, San Miguel) bounded on N by Colo 90; on E by Monogram Mesa Rd Co Rd DD19 and San Miguel Co Rds 18Y, U29 and 25R; on S by olo 141 and Big Gypsum Valley Rd (San Miguel Co Rd 20R, Dolores Riv and McIntyre Canyon); and on W by Colorado-Utah state line. S64 - (Dolores, Montezuma, San Miguel) bounded on N by McIntyre Canyon, Dolores Riv, Big Gypsum Valley Rd (San Miguel CR 20.R), Colo 141 and Disappointment Valley Rd (San Miguel CR19.Q and Dolores CR D.00); on E by USFS Rd 526 (Norwood-Dolores Rd) and Colo 145; on S by Colo 184 and US 491; and on W by UT.

S65 - (Costilla) bounded on N by Alamosa-Costilla and Huerfano-Costilla Co lines; on E by Huerfano-Costilla Co line and farther S by S Sangre de Cristo Div (Culebra Mountain Range); on S by NM; and on W by Colo 159 and US 160.

**S66** - (Lake, Pitkin) bounded on N by North Fork Fryingpan River, and Mormon Ck and Continental Div; on E by US 24; on S by Colo 82; and on W by Lost Man Ck, over ridge from Lost Man

Ck to South Fork Fryingpan River, South Fork Fryingpan River, and Fryingpan River.

S67 - (Rio Blanco, Garfield) bounded on N by Williams Fk Riv-White Riv Div; on E by White Riv-Yampa Riv Div and White Riv-Colorado Riv Div; on S by S Fk of White Riv-Colorado Riv Div; and on W by USFS Rd 245, Rio Blanco CRs 17 (Buford-New Castle Rd) and 8 and USFS Rd

S68 - (Chaffee, Fremont, Saguache) bounded on N by S Arkansas Riv, Arkansas Riv to Fremont CR 12 bridge and then US 50; on E by Colo 69; on S by Fremont-Custer and Fremont-Saguache Co lines, USFS Rd 970 (Hayden Pass Rd) and Saguache CR LL 57; and on W by US 285.

S69 - (Gunnison, Saguache) bounded on N by Gunnison River and US 50, on E by Gunnison CR

45 and Saguache CR 14-PP (Doyleville Cutoff Rd), Razor Ck and USFS Rd 803 (Gismo Ck and Meyer's Gulch Rd), Colo 114 and Continental Div; on S by Colo 114 and Saguache CRs NN-14 and KK-14; and on W by USFS Rd 806 and S Beaver Ck.

S71 - (San Juan, La Plata) bounded on N by San Miguel Co line, Ouray Co line, US 550, Colo 110, Cunningham Gulch and Continental Div; on E by Vallecito Ck and Los Pinos Riv; on S by US 160; on W by the Montezuma -La Plata and Montezume-Dolores Co lines.

573 - (Jackson, Routt) bounded on N by the Mt Zirkel Wilderness boundary, USFS Tr 1125, USFS Rd 660 and Big Creek Rd (USFS Rd 600); on E Jackson Co Rds 6W, 7, 12W, 18 and 5; on S by Jackson Co Rd 24 and the Buffalo Pass Rd (USFS Rd 60); and on W by the boundary of Mt. Zirkel Wilderness Area.

Whiterless Arta. \$74 - (Garfield, Eagle) bounded on N by South Fork White River - Colorad River Divide and Deep Ck; on E and S by Colo Riv; and on W by Canyon Ck.

#### **MOUNTAIN GOAT** UNIT DESCRIPTIONS

- G1 (Chaffee) bounded on N by Brown's Ck and Grizzly Mtn, Pomeroy Gulch, Chalk Ck, and Williams Pass Tr; on E by US 285; on S by US 50; and on W by Continental Div.
- G2 (Chaffee) bounded on N by S Cottonwood Ck and Cottonwood Ck; on E by US 285 and 24; on S by Chalk Ck and N Fk of Chalk Ck; and on W by Continental Div.
  G3 (Chaffee, Lake, Gunnison) bounded on N by N Texas Ck and Pine Ck; on E by US 24; on S
- by Cottonwood Ck, S Cottonwood Ck, Continental Div and Cottonwood Pass Rd; and on W by
- by Cottonwood Ck, S Cottonwood Ck, Continental Div and Cottonwood Pass Rd; and on W by timberline of Sawatch Range.

  G4 (Clear Creek, Jefferson, Park) bounded on N by I-70; on E by Colo 74 and Jefferson CR 73; on S and SW by US 285; and on W by Guanella Pass Rd.

  G5 (La Plata, San Juan, Hinsdale, Archuleta) bounded on N by San Juan-Hinsdale Co line and
- Continental Div; on E by Los Pinos Riv-Piedra Riv Div, East Ck and Los Pinos Riv; on S by US 160; and on W by US 550. G6 - (Grand, Eagle, Summit) bounded on N by Colorado Riv; on E by Colo 9; on S by I-70; and
- on W by Colo 131.
- G7 (Summit, Clear Creek) bounded on N by US 6/I-70; on E by Guanella Pass Rd; on S by Pike-Arapahoe NF, Continental Div, Argentine Pass Tt, USFS Rds 260 and 5; and on W by US
- G8 (Gunnison) E of Colo 135 between Gunnison and Almont; E and S of USFS Rd 742 (Taylor Riv Rd) between Almont and Taylor Res; S and W of USFS Rd 765 between Taylor Res and Pitkin; N and W of Quartz Ck Rd between Pitkin and Parlin; N of US 50 between Parlin and
- **G9** (Gunnison, Saguache) bounded on N by USFS Rd 209; on E by Continental Div; on S by US 50; and on W by Quartz Ck Rd and USFS Rd 765.
- G11 (Gunnison) bounded on N by USFS Rds 314 and 317 between Colo 133 and Schofield Pass; on E by USFS Rd 317 (Gothic Rd); on S by Gunnison CR 12 (Kebler Pass Rd); and on W by Colo 133
- G12 (Garfield, Gunnison, Pitkin) bounded on N by Colo 82; on E by Castle Ck; on S by Gunnison-Pitkin Co line, USFS Rds 317 (Schofield Pass Rd) and 314 (Crystal Riv Rd); and on W by
- GG13 (Chaffee, Lake, Gunnison, Pitkin) bounded on N by Colo 82, on E by US 24, on S by Pine Ck, North Texas Ck and Texas Ck; and on W by USFS Rds 742 and 761 (Taylor Pass Rd), Gunnison-Pitkin Co line and Castle Ck.
- nison-Pitkin Co line and Castle Ck.

  G14 (Chaffee) bounded on N by N Fork of Chalk Ck and Chalk Ck; on E by US 285; on S by Brown's Ck, Pomeroy Gulch, Chalk Ck and Williams Pass Tr and on W by Continental Div.

  G15 (Summit, Grand, Clear Creek) bounded on N by USFS Rds 132 (Ute Pass Rd), 138 and 139 (Crooked Creek Rd) and Grand CR 50; on E by US 40 and I-70/US 6; on S by US 6/I-70
- and US 6 over Loveland Pass; and on W by US 6 and Colo 9.

  G16 (Summit, Clear Creek, Park) bounded on N by USFS Rds 260 and 5; Argentine Pass Tr,
  Continental Div and Pike-Arapahoe NF; on E by Guanella Pass Rd; on S by US 285; and on W by Boreas Pass Rd, Colo 9 and US 6.
- 6J17 (Lake, Pitkin, Eagle) bounded on N by Eagle Riv-Fryingpan Riv Div and Continental Div; on E by US 24; on S by Colo 82 and on W by Warren Ck, USFS Rd 131, Hunter-Fryingpan Wilderness, Deadman Ck and USFS Rds 105, 501, 506, 507 and 400.

#### **DOW OFFICES**

**DOW Headquarters** 6060 Broadway Denver, 80216 (303) 297-1192

Fort Collins Svc. Ctr. 317 W. Prospect Road Fort Collins, 80526 (970) 472-4300

Northwest Region Svc. Ctr. 711 Independent Ave. Grand Junction, 81505 (970) 255-6100

Glenwood Spgs Svc. Ctr. 50633 Hwys. 6 & 24 Glenwood Springs, 81601 (970) 947-2920

Durango Svc. Ctr. 151 E. 16th St. Durango, 81301 (970) 247-0855

Hot Sulphur Spgs. Svc. Ctr. 346 Grand CR 362 Hot Sulphur Springs, 80451 (970) 725-6200

Southeast Region Svc. Ctr. 4255 Sinton Road Colorado Springs, 80907 (719) 227-5200

Lamar Svc. Ctr. 2500 S. Main St. Lamar, 81052 (719) 336-6600

Monte Vista Svc. Ctr. 0722 S. Road 1 E Monte Vista, 81144 (719) 587-6900

Northeast Region Svc.Ctr. 6060 Broadway Denver, 80216 (303) 291-7227

Brush Svc. Ctr. 122 E. Edison, Box 128 Brush, 80723 (970) 842-6300

Montrose Svc. Ctr. 2300 S. Townsend Ave. Montrose, 81401 (970) 252-6000

Gunnison Svc. Ctr. 300 W. New York Ave. Gunnison, 81230 (970) 641-7060

Meeker Svc. Ctr. 73485 Hwy. 64 Meeker, 81641 (970) 878-6090

Steamboat Spgs. Svc. Ctr. 925 Weiss Drive Steamboat Spgs., 80477 (970) 870-2197

Pueblo Svc. Ctr. 600 Reservoir Road Pueblo, 81005 (719) 561-5300

Salida Svc. Ctr. 7405 Hwy. 50 Salida, 81201 (719) 530-5520

1-800-244-5613

For recordings on season dates and other information: Deer, Elk, Pronghorn, Bear (303) 291-7529 Fishing (303) 291-7533 Small Game, Upland Game (303) 291-7546 (303) 291-7547 Turkey Waterfowl (303) 291-7548 **Hunter Education** (303) 291-7530

www.wildlife.state.co.us

Telephone License Sales



Printed for free distribution by **Colorado Division of Wildlife** 6060 Broadway, Denver CO 80216 (303) 297-1192 www.wildlife.state.co.us

# Get Outdoors



## Subscribe to Colorado Outdoors Did you know Colorado has the largest elk herd in the world? Did

Did you know Colorado has the largest elk herd in the world? Did you know Colorado is the only state where you can buy an over-the-counter bull elk license? *Colorado Outdoors* magazine will keep you up-to-date on all the opportunities available to you and your hunting buddies. Don't flounder around looking for the best spots to fish. *Colorado Outdoors* is a must-read if you're seeking a high-country angling experience or fishing the state's plains reservoirs.

For over 70 years, Colorado Outdoors has been the official publication of the Division of Wildlife and the only magazine dedicated to Colorado's wildlife. And now when you subscribe, you get your choice of either a free hunting guide or fishing guide. These special annual editions are packed with a wealth of information you need to know to be a more successful hunter or angler.

We provide insight into our wildlife resources as well as providing up-to-date coverage of hunting, fishing and wildlife management. You get valuable advice from Division of Wildlife experts, and you can't get that information anywhere else. You'll read about recovery efforts of some of our endangered species. Plus you'll benefit from environmental news, watchable wildlife events, volunteer opportunities, state fishing records and much more.

## 10 Reasons to subscribe to Colorado Outdoors

- Each one-year subscription entitles you to six issues.
- Subscribers get their choice of either the Fishing Guide or the Hunting Guide. These 40-page special editions sell for \$5 on the newsstand and you get your choice of one absolutely free.
- Learn high-performance hunting tips for a more successful hunt.
- Annual Preference Point issue is a must-have tool in planning your big game hunt.
- Expert advice on cold- and warm-water fishing.
- Award-winning wildlife photography, including annual photography issue.
- $\bullet$  A great way to introduce your children to wildlife and the outdoors.
- A valuable reference guide for classrooms and libraries.
- Makes a great gift
- Never any advertising

To order your subscription online visit the Division of Wildlife Web site at http://wildlife.state.co.us/wildlifestore and click on the link to Colorado Outdoors magazine

### 2010 Sheep & Goat brochure corrections

updated: May 3, 2010

Please see the Colorado Division of Wildlife web site at <a href="http://wildlife.state.co.us/RulesRegs/">http://wildlife.state.co.us/RulesRegs/</a> for additional updates.

Page No.	Error	Correction	
	Bighorn Sheep season		
7	Unit S57 / Sept. 7-Sept. 10 / Hunt Codes: S-M-S57-O1-A and S-F-S57-O1- A	Date change: Unit S57 / Sept. 7-Oct. 10 / Hunt Codes: S-M-S57-O1-A and S-F-S57- O1-A	
7	Unspecified curl length for Rocky Mountain Rams	Rams must be ½ curl or larger	
	Mountain Goat season		
10	Unit G13 / Sept. 7-Oct. 23 / Hunt Code: G-E-G13-O1-R	Date change: Unit G13 / Sept. 7-Sept 23 / Hunt Code: G-E-G13-O1-R	